

MARK J. EDSALL, P.E., P.P. (NY, NJ & PA)
MICHAEL W. WEEKS, P.E. (NY, NJ & PA)
MICHAEL J. LAMOREAUX, P.E. (NY, NJ, PA, VT & VA)
MATTHEW J. SICKLER, P.E. (NY & PA)
PATRICK J. HINES

Main Office 33 Airport Center Drive Suite 202 New Windsor, New York 12553

(845) 567-3100 fax: (845) 567-3232 e-mail: mheny@mhepc.com

Principal Emeritus: RICHARD D. McGOEY, P.E. (NY & PA) WILLIAM J. HAUSER, P.E. (NY, NJ & PA)

TOWN OF NEWBURGH
PLANNING BOARD
TECHNICAL REVIEW COMMENTS

PROJECT NAME: BUCKEYE TERMINALS, LLC

PROJECT NO.: 14-21

PROJECT LOCATION: SECTION 9, BLOCK 1, LOTS 35, 36, & 41

ZONE R1 & I

REVIEW DATE: 17 FEBRUARY 2015 MEETING DATE: 19 FEBRUARY 2015

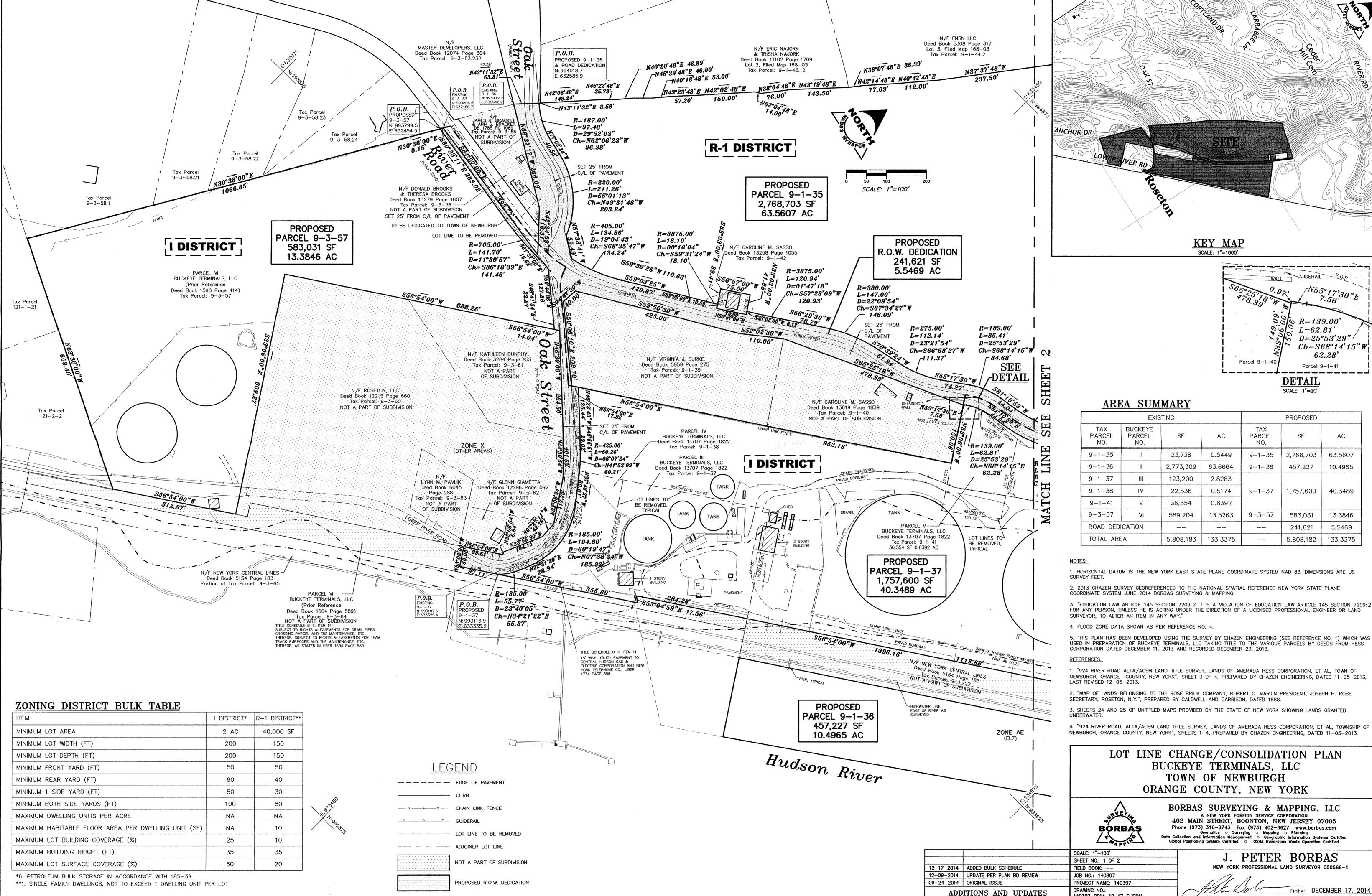
REPRESENTATIVE: BORBAS SURVEYING MAPPING LLC.

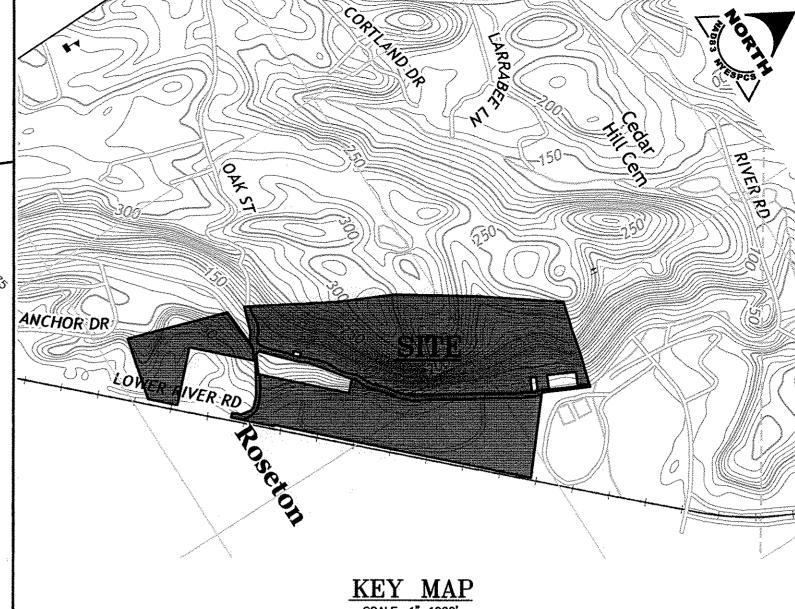
- 1. The plans have been revised based on our office's previous comments and comments received at a previous Planning Board meeting. The Applicant's representative has proposed to dedicate a minimum of 25 feet from the center line of each roadway where the Applicants control the roadway frontage. Offers of dedication and session for these properties should be prepared for Mike Donnelly and/or Mark Taylor's review.
- 2. The proposed lot consolidations eliminate previously existing bulk issues regarding existing tanks and structures.
- 3. Comments from Mike Donnelly and/or Mark Taylor's office should be received regarding the creation of proposed Lot 36, a 10.49± acre parcel which is wholly under water and/or tidal influence. This parcel could be combined with parcel 37 utilizing the Z connecting lines across the railroad parcels.

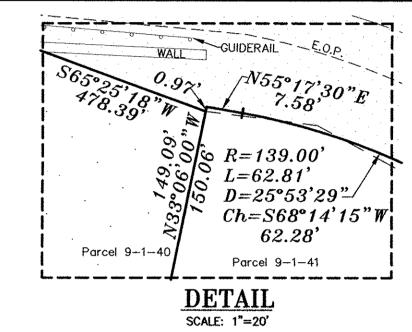
Respectfully submitted,

McGoey, Hauser & Edsall Consulting Engineers, D.P.C.

Patrick J. Hines Principal







AREA SUMMARY

EXISTING				PROPOSED		
TAX PARCEL NO.	BUCKEYE PARCEL NO.	SF	AC	TAX PARCEL NO.	SF	AC
9-1-35	}	23,738	0.5449	9-1-35	2,768,703	63.5607
9-1-36	II.	2,773,309	63.6664	9-1-36	457,227	10.4965
9-1-37	III	123,200	2.8283	***************************************		
9-1-38	IV	22,536	0.5174	9-1-37	1,757,600	40.3489
9-1-41	V	36,554	0.8392			
9-3-57	VI	589,204	13.5263	9-3-57	583,031	13.3846
ROAD DEDICATION			and make		241,621	5.5469
TOTAL AREA		5,808,183	133.3375		5,808,182	133.3375

1. HORIZONTAL DATUM IS THE NEW YORK EAST STATE PLANE COORDINATE SYSTEM NAD 83. DIMENSIONS ARE US

2. 2013 CHAZEN SURVEY GEOREFERENCED TO THE NATIONAL SPATIAL REFERENCE NEW YORK STATE PLANE COORDINATE SYSTEM JUNE 2014 BORBAS SURVEYING & MAPPING.

3. "EDUCATION LAW ARTICLE 145 SECTION 7209:2 IT IS A VIOLATION OF EDUCATION LAW ARTICLE 145 SECTION 7209:2 FOR ANY PERSON, UNLESS HE IS ACTING UNDER THE DIRECTION OF A LICENSED PROFESSIONAL ENGINEER OR LAND SURVEYOR, TO ALTER AN ITEM IN ANY WAY."

4. FLOOD ZONE DATA SHOWN AS PER REFERENCE NO. 4.

USED IN PREPARATION OF BUCKEYE TERMINALS, LLC TAKING TITLE TO THE VARIOUS PARCELS BY DEEDS FROM HESS CORPORATION DATED DECEMBER 11, 2013 AND RECORDED DECEMBER 23, 2013.

1. "924 RIVER ROAD ALTA/ACSM LAND TITLE SURVEY, LANDS OF AMERADA HESS CORPORATION, ET AL, TOWN OF NEWBURGH, ORANGE COUNTY, NEW YORK", SHEET 3 OF 4, PREPARED BY CHAZEN ENGINEERING, DATED 11-05-2013,

2. "MAP OF LANDS BELONGING TO THE ROSE BRICK COMPANY, ROBERT C. MARTIN PRESIDENT, JOSEPH H. ROSE SECRETARY, ROSETON, N.Y.", PREPARED BY CALDWELL AND GARRISON, DATED 1888.

3. SHEETS 24 AND 25 OF UNTITLED MAPS PROVIDED BY THE STATE OF NEW YORK SHOWING LANDS GRANTED

4. "924 RIVER ROAD, ALTA/ACSM LAND TITLE SURVEY, LANDS OF AMERADA HESS CORPORATION, ET AL, TOWNSHIP OF NEWBURGH, ORANGE COUNTY, NEW YORK", SHEETS 1-4, PREPARED BY CHAZEN ENGINEERING, DATED 11-05-2013.

LOT LINE CHANGE/CONSOLIDATION PLAN BUCKEYE TERMINALS, LLC TOWN OF NEWBURGH ORANGE COUNTY, NEW YORK

BORBAS SURVEYING & MAPPING, LLC A NEW YORK FOREIGN SERVICE CORPORATION 402 MAIN STREET, BOONTON, NEW JERSEY 07005 Phone (973) 316-8743 Fax (973) 402-6627 www.borbas.com Geomatics O Surveying O Mapping O Planning

Data Collection and Information Management O Geographic Information Systems Certified

Global Positioning System Certified O OSHA Hazardous Waste Operation Certified

140307_2014-12-17_SUBDV

J. PETER BORBAS

__ Date: <u>DECEMBER 17, 2014</u>

