

MARK J. EDSALL, P.E., P.P. (NY, NJ & PA)
MICHAEL W. WEEKS, P.E. (NY, NJ & PA)
MICHAEL J. LAMOREAUX, P.E. (NY, NJ, PA, VT, VA & CT)
PATRICK J. HINES
LYLE R. SHUTE, P.E. LEED-AP (NY, NJ, PA)

Main Office
33 Airport Center Drive
Suite 202
New Windsor, New York 12553

(845) 567-3100 fax: (845) 567-3232

e-mail: mheny@mhepc.com

Principal Emeritus: RICHARD D. McGOEY, P.E. (NY & PA) WILLIAM J. HAUSER, P.E. (NY, NJ & PA)

TOWN OF NEWBURGH PLANNING BOARD TECHNICAL REVIEW COMMENTS

PROJECT: NOTT/VITOLO LOT LINE CHANGE

PROJECT NO.: 19-15

PROJECT LOCATION: SECTION 4, BLOCK 1, LOT 31.2 & 74

REVIEW DATE: 7 AUGUST 2019 MEETING DATE: 15 AUGUST 2019

PROJECT REPRESENTATIVE: VALDINA CONSULTING ENGINEERS

- 1. NYS DEC wetland validation block should be signed by DEC representative.
- 2. Copies of the variance issued 26 March 1987 should be provided for the Boards review. Preexisting non-conforming Bulk Requirements were apparently issued a variance in 1987, which would remain in effect at this time.
- **3.** The project is located in the Town's Chadwick Lake Critical Environmental Area, however no construction or alteration of the site is proposed.

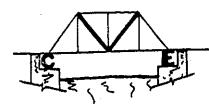
Respectfully submitted,

McGoey, Hauser and Edsall Consulting Engineers, D.P.C.

Patrick J. Hines Principal

PJH/kbw





VALDINA CONSULTING ENGINEERS

4 PLEASANT VIEW AVENUE NEWBURGH, N.Y. 12550 565-4447 JEAX 565-4428

NOTT/VITOLO LOT LINE CHANGE

PROJECT NARRATIVE

Mr. Kenyon Nott proposes to purchase a two \pm (2 \pm) acre parcel from the adjoining Estate of Reziero Vitolo's thirty two \pm (32 \pm) acre parcel and combine it with his existing eight tenths \pm (0.8 \pm) of an acre parcel.

This two $(2\pm)$ acre parcel is either in either the NYSDEC wetlands or its one hundred (100) foot buffer.

As noted on the plan, any action within the wetlands, or its buffer, will require a NYSDEC Wetlands Permit and Mr. Nott is aware of this rerquirement.

TOWN OF NEWBURGH APPLICATION FOR SUBDIVISION/SITE PLAN REVIEW

RETURN TO: Town of Newburgh Planning Board 308 Gardnertown Road Newburgh, New York 12550

ATE RECEIVED:		TOWN FILE NO:			
(A _I	plication fee returnable with	this application)			
	ision/Site Plan (Project name) TOLO Lot Line Change	:			
Owner of Land	ls to be reviewed:				
Name	Kenyon Nott	Reziero Vitolo			
Address	81 Mill Street	87 Mill Street			
	Wallkill, NY 12589	Wallkill, NY 12589			
Phone	845-549-8520				
Applicant Info Name Address	rmation (If different than own	ier):			
Representa	tive Valdina Consulting F	ngineers			
Phone	845-575-4447				
Fax	845-565-4428				
Email	fjvjrpels@aol.com				
Subdivision/Si	te Plan prepared by:				
Name	Valdina Consulting F	Ingineers			
Address	4 Pleasant View Aver	nue			
	Newburgh, NY 12550				
Phone/Fax	845-565-4447/845-565	5-4428			
r Hone/Fax	045 505 44477045 505				
	nds to be reviewed:	the Unineman Lane inter			
North s	<u>side of Mill Street opposi</u>	te the Heinsman Lane inters			
Zone RR		District <u>Plattekill</u>			
Acreage o.8		ol District <u>Wallkill Central</u>			
		T.4			
Tax Man: See	ction 4 Block	1 Lot 31.2/74			

8.	
	Number of existing lots 2 Number of proposed lots 2
	Lot line change 2± acre parcel from Vitolo to Nott
	Site plan review
	Clearing and grading
	Other
	OVIDE A WRITTEN SINGLE PAGE DESCRIPTION OR NARRATIVE OF E PROJECT
9.	Easements or other restrictions on property: (Describe generally) None
10.	The undersigned hereby requests approval by the Planning Board of the above identified application and scheduling for an appearance on an agenda:
	Signature Kyu Shet Title Owner/Applicant
	Date: 7/1/19
NO	OTE: If property abuts and has its access to a County or State Highway or road

<u>NOTE:</u> If property abuts and has its access to a County or State Highway or road, the following information must be placed on the subdivision map or site plan: entrance location, entrance profile, sizing of pipe (minimum length of pipe to be 24 feet).

The applicant will also be required to submit an additional set of plans, narrative letter and EAF if referral to the Orange County Planning Department is required under General Municipal Law Section 239.

TOWN OF NEWBURGH PLANNING BOARD

NOTT/VITOLO Lot Line Change PROJECT NAME

CHECKLIST FOR MAJOR/MINOR SUBDIVISION AND/OR SITE PLAN

 The following items shall be submitted with a COMPLETED Planning Board Application Form. 	
1. X Environmental Assessment Form As Required	
2. X Proxy Statement	
3. X Application Fees	
4. $\underline{\hspace{0.1cm} \mathbb{X}}$ Completed Checklist (Automatic rejection of application without checklist	st)
II. The following checklist items shall be incorporated on the Subdivision Plat o Site Plan prior to consideration of being placed on the Planning Board Agenda. Non-submittal of the checklist will result in application rejection.	r
1. X Name and address of applicant	
2. $_{ m N/A}$ Name and address of owner (if different from applicant)	
3. X Subdivision or Site Plan and Location	
4. X Tax Map Data (Section-Block-Lot)	
5. \underline{X} Location map at a scale of 1" = 2,000 ft. or less on a tax map or USCGS base only with property outlined	map
6. X Zoning table showing what is required in the particular zone and what applicant is proposing. A table is to be provided for each proposed lot	
7. X Show zoning boundary if any portion of proposed site is within or adjace to a different zone	ent
8. X Date of plan preparation and/or plan revisions	
9. \underline{X} Scale the plan is drawn to (Max 1" = 100')	
10. X North Arrow pointing generally up	•

- 11. X Surveyor,s Certification
 12. X Surveyor's seal and signature
- 12 v Nama of adjoining overage
- 13. X Name of adjoining owners
- 14.__X _Wetlands and 100 ft. buffer zone with an appropriate note regarding D.E.C. or A.C.O.E. requirements
- 15. X Flood plain boundaries
- 16. N/A Certified sewerage system design and placement by a Licensed Professional Engineer must be shown on plans in accordance with Local Law #1 1989
- 17. x Metes and bounds of all lots
- 18. X Name and width of adjacent streets; the road boundary is to be a minimum of 25 ft. from the physical center line of the street
- 19. N/A Show existing or proposed easements (note restrictions)
- 20. N/A Right-of-way width and Rights of Access and Utility Placement
- 21. N/A Road profile and typical section (minimum traveled surface, excluding shoulders, is to be 18 ft. wide)
- 22. X Lot area (in sq. ft. for each lot less than 2 acres)
- 23. X Number of lots including residual lot
- 24. X Show any existing waterways
- 25._N/A A note stating a road maintenance agreement is to be filed in the County Clerk's Office where applicable
- * 26. X Applicable note pertaining to owners review and concurrence with plat together with owner's signature
 - 27. X Show any improvements, i.e. drainage systems, water lines, sewer lines, etc.
 - 28. \underline{x} Show all existing houses, accessory structures, wells and septic systems on and within 200 ft. of the parcel to be subdivided
 - 29. X Show topographical data with 2 or 5 ft. contours on initial submission

^{*} Will be on Final Plat.

30. N/A Indicate any reference to a previous subdivision, i.e. filed map number, date and previous lot number 31. N/A If a private road, Town Board approval of name is required, and notes on the plan that no town services will be provided and a street sign (per town specs) is to be furnished and installed 32. N/A Number of acres to be cleared or timber harvested 33. N/A Estimated or known cubic yards of material to be excavated and removed from the site 34. N/A Estimated or known cubic yards of fill required 35. N/A The amount of grading expected or known to be required to bring the site to readiness 36. N/A Type and amount of site preparation which falls within the 100 ft. buffer strip of wetlands or within the Critical Environmental Area. Please explain in sq. ft. or cubic yards. 37. N/A Any amount of site preparation within a 100 year floodplain or any water course on the site. Please explain in sq. ft. or cubic yards. 38. X List of property owners within 500 feet of all parcels to be developed (see attached statement). The plan for the proposed subdivision or site has been prepared in accordance with this checklist. Date: 5/20/19

This list is designed to be a guide ONLY. The Town of Newburgh Planning Board may require additional notes or revisions prior to granting approval.

Prepared (insert date): 7/26/18

FEE ACKNOWLEDGEMENT

The town of Newburgh Municipal Code sets forth the schedule of fees for applications to the Planning Board. The signing of this application indicates your acknowledgement of responsibility for payment of these fees to the Planning Board for review of this application, including, but not limited to escrow fees for professional services (planner/consultant, engineering, legal), public hearing and site inspection. Applicant's submissions and resubmissions are not complete and will not be considered by the planning board or placed upon its agenda unless all outstanding fees have been paid. Fees incurred after the stamping of plans will remain the responsibility of the applicant prior to approval of a building permit or certificate of occupancy. Fee schedules are available from the Planning Board Secretary and are on the Town's website.

APPLIC	ANT'S NAME (I	orinted)
	•	
7/	C 10-	
APPLIC.	S lo ANTS SIGNATU	JRE

7/1/19 DATE

Note: if the property abuts and has access to a County or State Highway or road, the following information must be place on the subdivision map: entrance location, entrance profile, sizing of drainage pipe (minimum length of pipe to be twenty-four (24) feet).

PROXY

(OWNER) Keynon Nott	, DEPOSES AND SAYS THAT HE ISMEX
RESIDES AT 81 Mi	ll Street , Wallkill
IN THE COUNTY OF	Orange
AND STATE OF	New York
AND THAT HEASTLE IS T	HE OWNER IN FEE OF Tax Map Parcel: Section 4,
Block 1, Lot 31.2	
	ES DESCRIBED IN THE FOREGOING
	RIBED THEREIN TO THE TOWN OF NEWBURGH
PLANNING BOARD AND	Valdina Consulting Engineers IS AUTHORIZED
TO REPRESENT THEM	AT MEETINGS OF SAID BOARD.
DATED:	Wind W OWNERS SIGNATURE
	Kenyon Nott OWNERS NAME (printed)
	Frank I Valder & On WITNESS' SIGNATURE
NAMES OF ADDITIONAREPRESENTATIVES	Frank J. Volding Ja WITNESS' NAME (printed)

• •		.*.			•	

PROXY

Carmella Vitolo	DEPOS	SES AND SAYS THAT	HE/ SHE
RESIDES AT 8	7 Mill Street, Wallki	<u>111</u>	
IN THE COUNTY OF	ORANGE		
AND STATE OF N	EW YORK		
AND THAT HE/SHE IS	THE FIDUCIARY	OF Tax Map Parcel:	V
Section 4, Block 1, Lot	<u>74</u>		
WHICH IS THE PREM	ISES DESCRIBED I	N THE FOREGOING	
APPLICATION AS DE	SCRIBED THEREIN	N TO THE TOWN OF N	NEWBURGH
PLANNING BOARD A	ND <u>Valdina Consul</u> t	ting Engineers IS AUTH	ORIZED
TO REPRESENT THE	M AT MEETINGS C	OF SAID BOARD.	
DATED: <u>6/18/</u>	19	FIDUCIARY'S SIGNA	
	·	Carmella Vitolo FIDUCIARY'S NAME	(printed)
	and the second s	WITNESS' SIGNATU	
		WITNESS' NAME (pr	inted)
NAME OF ADDITION	JAL		

REPRESENTATIVES

PROXY

Gaetana Dascoli	DEPOSES AND SAYS THAT HE/ SHE
RESIDES AT 87 M	ill Street, Wallkill
IN THE_COUNTY OF OR	<u>ANGE</u>
AND STATE OF NEW	YORK
AND THAT HE/SHE IS TH	IE FIDUCIARY OF Tax Map Parcel:
Section 4, Block 1, Lot 74	
WHICH IS THE PREMISES	S DESCRIBED IN THE FOREGOING
APPLICATION AS DESCR	IBED THEREIN TO THE TOWN OF NEWBURGH
PLANNING BOARD AND	Valdina Consulting Engineers IS AUTHORIZED
TO REPRESENT THEM A	T MEETINGS OF SAID BOARD.
DATED: <u>ie/18//9</u>	FIDUCIARY'S SIGNATURE
WANTED THE PROPERTY OF THE PRO	Gaetana Dascoli FIDUÇIARY'S NAME (printed)
	Septell S
	WITNESS' SIGNATURE
	WITNESS' NAME (printed)
NAME OF ADDITIONAL	

REPRESENTATIVES

PLANNING BOARD DISCLAIMER STATEMENT TO APPLICANTS

The applicant is advised that the Town of Newburgh Municipal Code, which contains the Town's Zoning Law, is subject to amendment. Submission of an application to this Board does not grant the applicant any right to continued review under the Code's current standards and requirements. It is possible that the applicant will be required to meet changed standards or new Code requirements made while the application is pending.

An approval by this Board does not constitute permission, nor grant any right to connect to or use municipal services such as sewer, water or roads. It is the applicant's responsibility to apply for and obtain the Town of Newburgh and other agency approvals not within this Board's authority to grant.

The applicant hereby acknowledges, consents, and agrees to the above.

7/1//9 DATED

APPLICANT'S NAME (printed)

APPLICANT'S SIGNATURE

DISCLOSURE ADDENDUM STATEMENT TO APPLICATION, PETITION AND REQUEST

Mindful of the provisions of Section 809 of the General Municipal Law of the State of New York, and of the Penal provisions thereof as well, the undersigned applicant states that no State Officer, Officer or Employee of the Town of Newburgh, or Orange County, has any interest, financial or otherwise, in this application or with, or in the applicant as defined in said Statute, except the following person or persons who is or are represented to have only the following type of interest, in the nature and to the extent hereinafter indicated:

<u> </u>	NONE
	NAME, ADDRESS, RELATIONSHIP OR INTEREST (financial or otherwise)
application and	sclosure addendum statement is annexed to and made a part of the petition, I request made by the undersigned applicant to the following Board or Town of Newburgh.
	TOWN BOARD
Х	PLANNING BOARD
	ZONING BOARD OF APPEALS ZONING ENFORCEMENT OFFICER
	BUILDING INSPECTOR
· · · · · · · · · · · · · · · · · · ·	OTHER
•	
7/1/	19 Kush
DATI	ED INDIVIDUAL APPLICANT
	Kenyon Nott
•	
	CORPORATE OR PARTNERSHIP APPLICANT
	ву:
	(Pres.) (Partner) (Vice-Pres.
•	(Sec.) (Treas.

Short Environmental Assessment Form Part 1 - Project Information

Instructions for Completing

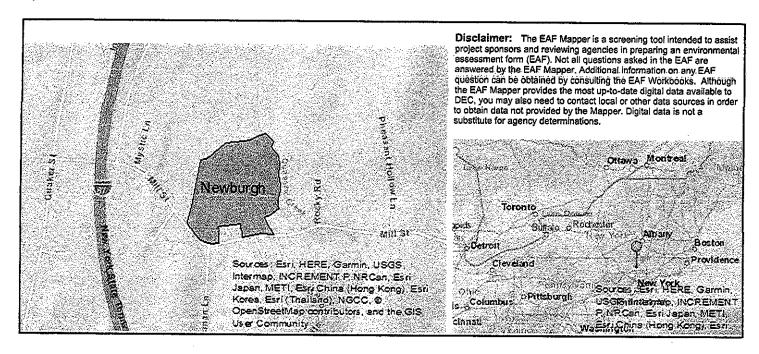
Part 1 - Project Information. The applicant or project sponsor is responsible for the completion of Part 1. Responses become part of the application for approval or funding, are subject to public review, and may be subject to further verification. Complete Part 1 based on information currently available. If additional research or investigation would be needed to fully respond to any item, please answer as thoroughly as possible based on current information.

Complete all items in Part 1. You may also provide any additional information which you believe will be needed by or useful to the lead agency; attach additional pages as necessary to supplement any item.

Part 1 - Project and Sponsor Information				 .]
Name of Action or Project: Nott / Vitolo lot Line Change					
Project Location (describe, and attach a location map):		······································		···	
North Side of Mill Street opposite Heinsman Lane Intersection					
Brief Description of Proposed Action:			·	· · · · · · · · · · · · · · · · · · ·	
Lot Line Change to transfer a two (2) acre parcel from Vitolo to Nott.		·			
					}
					·
					
Name of Applicant or Sponsor:	_	ione: 845-594-8520			
Kenyon Mottt	E-Mai	1:			
Address:					
81 Milli Street			1		
City/PO: Wallkill		State: New York	Zip 1258	Code:	
	local law	z ordinance	<u> </u>	NO	YES
1. Does the proposed action only involve the legislative adoption of a plan, administrative rule, or regulation?					
If Yes, attach a narrative description of the intent of the proposed action and	the env	ironmental resources (hat	~	
may be affected in the municipality and proceed to Part 2. If no, continue to				NO	YES
2. Does the proposed action require a permit, approval or funding from any If Yes, list agency(s) name and permit or approval:	otner go	overnmental Agency?			
Town of Newburgh Planning Board Approval					~
	0.8731.9	acres			
3.a. Total acreage of the site of the proposed action? b. Total acreage to be physically disturbed?	0.0	acres			
c. Total acreage (project site and any contiguous properties) owned					
or controlled by the applicant or project sponsor?	3.0	acres			
4. Check all land uses that occur on, adjoining and near the proposed action	1.				
☐ Urban ☑ Rural (non-agriculture) ☐ Industrial ☐ Comm	nercial	•	ban)		
☑ Forest ☐ Agriculture ☐ Aquatic ☐ Other	(specify	'):		···	
□ Parkland					

5. Is the proposed action, a. A permitted use under the zoning regulations?	O YES	N/A
b. Consistent with the adopted comprehensive plan?		
6. Is the proposed action consistent with the predominant character of the existing built or natural	NO	YES
landscape?		
7. Is the site of the proposed action located in, or does it adjoin, a state listed Critical Environmental Area	? NO	YES
If Yes, identify: Name:Chadwick Lake Reservoir, Reason:Development threat to public health, Agency:Newburgh, Tow	<u></u>	
of, Date:5-21-8/		V
8. a. Will the proposed action result in a substantial increase in traffic above present levels?	NO	YES
•		
b. Are public transportation service(s) available at or near the site of the proposed action?		
the proposed action:	~	
c. Are any pedestrian accommodations or bicycle routes available on or near site of the proposed action	1?	
9. Does the proposed action meet or exceed the state energy code requirements?	NO	YES
If the proposed action will exceed requirements, describe design features and technologies:	110	1,25
	_ 🖂 !	
	_	
10. Will the proposed action connect to an existing public/private water supply?	NO	YES
YC NT. downth and different the state of the	ابنا	
If No, describe method for providing potable water: Both Existing Lots are current served by existing water supply. No new connections are proposed.	_ '	
	—)	
11. Will the proposed action connect to existing wastewater utilities?	NO	YES
If No, describe method for providing wastewater treatment:		
No new facilities are proposed.	- u	
	- NO	YES
12. a. Does the site contain a structure that is listed on either the State or National Register of Historic Places?	NO	IES
	V	
b. Is the proposed action located in an archeological sensitive area?	V	
13. a. Does any portion of the site of the proposed action, or lands adjoining the proposed action, contain	NO	YES
wetlands or other waterbodies regulated by a federal, state or local agency?		V
b. Would the proposed action physically alter, or encroach into, any existing wetland or waterbody? If Yes, identify the wetland or waterbody and extent of alterations in square feet or acres:	<u>v</u>	
If ites, identify the westand or waterbody and extent of anotations in square root of dorse.		
14. Identify the typical habitat types that occur on, or are likely to be found on the project site. Check all Shoreline Forest Agricultural/grasslands Early mid-succession	mat appry:	
	en.	
✓ Wetland ☐ Urban ☐ Suburban		
15. Does the site of the proposed action contain any species of animal, or associated habitats, listed	NO	YES
by the State or Federal government as threatened or endangered?	V	
16. Is the project site located in the 100 year flood plain?	NO	YES
10. 15 the project site reacted in the 100 years and 1	1	1
17. Will the proposed action create storm water discharge, either from point or non-point sources?	NO	YES
If Yes,		I1
a. Will storm water discharges flow to adjacent properties?	V	
		i in the second
b. Will storm water discharges be directed to established conveyance systems (runoff and storm drains)	?	
If Yes, briefly describe:		
	—	

18. Does the proposed action include construction or other activities that result in the impoundment of water or other liquids (e.g. retention pond, waste lagoon, dam)?	NO	YES
If Yes, explain purpose and size:		
19. Has the site of the proposed action or an adjoining property been the location of an active or closed solid waste management facility?	NO	YES
If Yes, describe:		
20. Has the site of the proposed action or an adjoining property been the subject of remediation (ongoing or completed) for hazardous waste?	NO	YES
If Yes, describe:	~	
I AFFIRM THAT THE INFORMATION PROVIDED ABOVE IS TRUE AND ACCURATE TO THE KNOWLEDGE Applicant/sponsor name: Kenyon Nott Signature: Law Sw	BEST O	F MY



Part 1 / Question 7 [Critical Environmental Area]	Yes
Part 1 / Question 7 [Critical Environmental Area - Identify]	Name:Chadwick Lake Reservoir, Reason:Development threat to public health, Agency:Newburgh, Town of, Date:5-21-87
Part 1 / Question 12a [National Register of Historic Places]	No
Part 1 / Question 12b [Archeological Sites]	
Part 1 / Question 13a [Wetlands or Other Regulated Waterbodies]	Yes - Digital mapping information on local and federal wetlands and waterbodies is known to be incomplete. Refer to EAF Workbook.
Part 1 / Question 15 [Threatened or Endangered Animal]	No
Part 1 / Question 16 [100 Year Flood Plain]	Yes
Part 1 / Question 20 [Remediation Site]	Nô

Agency Use Only [II applicable]						
Project:						
Date:		٦				
	<u></u>					

Short Environmental Assessment Form Part 2 - Impact Assessment

Part 2 is to be completed by the Lead Agency.

Answer all of the following questions in Part 2 using the information contained in Part 1 and other materials submitted by the project sponsor or otherwise available to the reviewer. When answering the questions the reviewer should be guided by the concept "Have my responses been reasonable considering the scale and context of the proposed action?"

		No, or small impact may occur	Moderate to large impact may occur
1.	Will the proposed action create a material conflict with an adopted land use plan or zoning regulations?		
2.	Will the proposed action result in a change in the use or intensity of use of land?		
3.	Will the proposed action impair the character or quality of the existing community?		
4.	Will the proposed action have an impact on the environmental characteristics that caused the establishment of a Critical Environmental Area (CEA)?		
5.	Will the proposed action result in an adverse change in the existing level of traffic or affect existing infrastructure for mass transit, biking or walkway?		
6.	Will the proposed action cause an increase in the use of energy and it fails to incorporate reasonably available energy conservation or renewable energy opportunities?		
7.	Will the proposed action impact existing: a. public / private water supplies?		
	b. public / private wastewater treatment utilities?		
8.	Will the proposed action impair the character or quality of important historic, archaeological, architectural or aesthetic resources?		
9.	Will the proposed action result in an adverse change to natural resources (e.g., wetlands, waterbodies, groundwater, air quality, flora and fauna)?		
10.	Will the proposed action result in an increase in the potential for erosion, flooding or drainage problems?		
11.	Will the proposed action create a hazard to environmental resources or human health?		

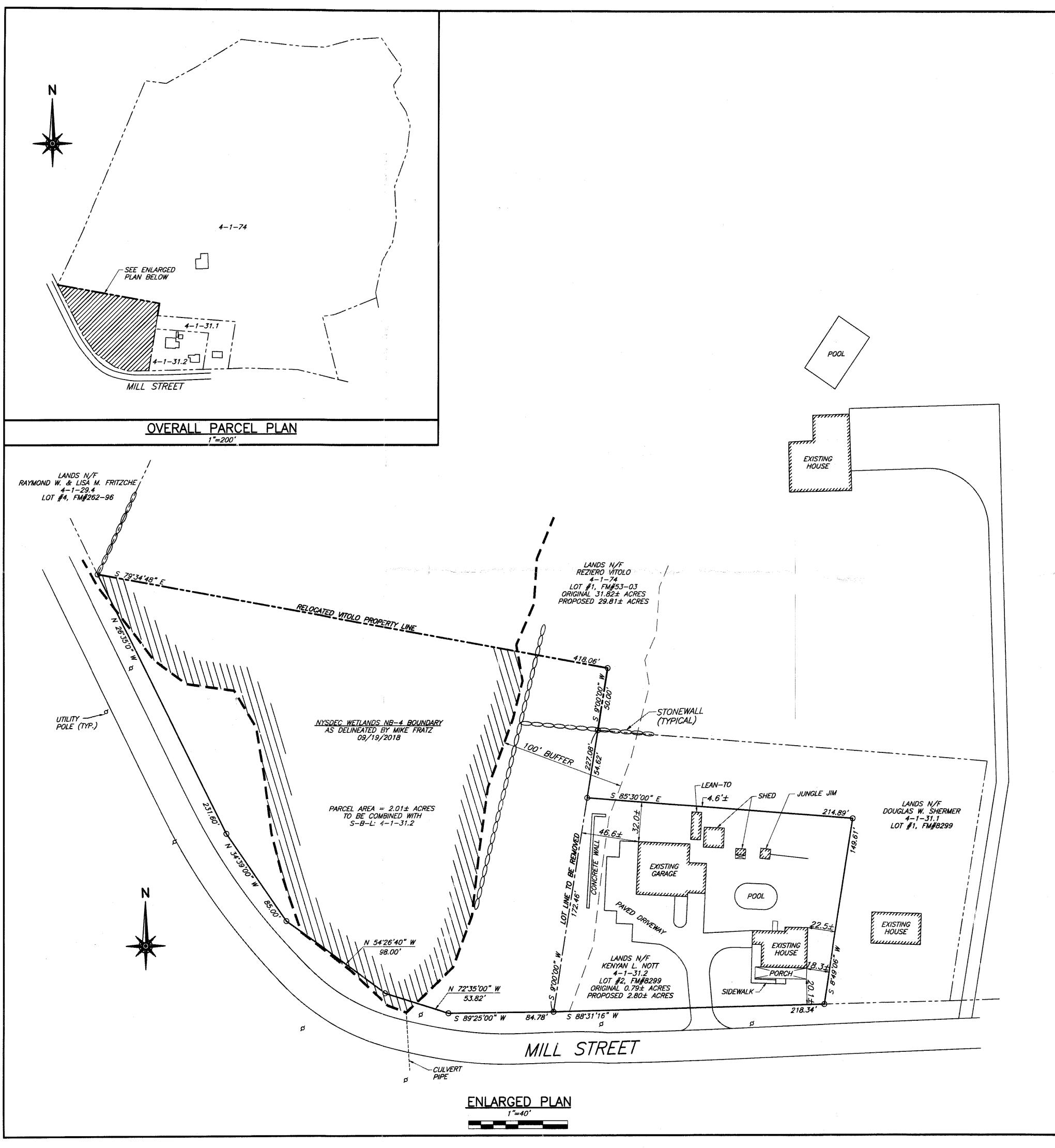
Agency Use Only [If applicable]					
roject:					
Date:					

Short Environmental Assessment Form Part 3 Determination of Significance

For every question in Part 2 that was answered "moderate to large impact may occur", or if there is a need to explain why a particular element of the proposed action may or will not result in a significant adverse environmental impact, please complete Part 3. Part 3 should, in sufficient detail, identify the impact, including any measures or design elements that have been included by the project sponsor to avoid or reduce impacts. Part 3 should also explain how the lead agency determined that the impact may or will not be significant. Each potential impact should be assessed considering its setting, probability of occurring, duration, irreversibility, geographic scope and magnitude. Also consider the potential for short-term, long-term and cumulative impacts.

Check this box if you have determined, based on the information and analysis above, and any supporting documentation, that the proposed action may result in one or more potentially large or significant adverse impacts and an environmental impact statement is required.				
Check this box if you have determined, based on the information and analysis above, and any supporting documentation, that the proposed action will not result in any significant adverse environmental impacts.				
Name of Lead Agency	Date			
Print or Type Name of Responsible Officer in Lead Agency	Title of Responsible Officer			
Signature of Responsible Officer in Lead Agency	Signature of Preparer (if different from Responsible Officer)			

PRINT FORM



ESTATE OF REZIERO VITOLO CONSENT NOTE:

THE UNDERSIGNED FIDUCIARIES OF THE ESTATE OF REZIERO VITOLO PROPERTY HEREON STATE THAT THEY ARE FAMILIAR WITH THIS PLAN, ITS CONTENTS AND LEGENDS AND HEREBY CONSENT TO ALL SAID TERMS AND CONDITIONS AS STATED HEREON AND TO THE FILING OF THIS PLAN IN THE OFFICE OF THE CLERK OF THE COUNTY OF ORANGE, IF SO

S-B-L: 4-1-74 GAETANA DASCOLI 87 MILL STREET WALLKILL, NY 12589

S-B-L: 4-1-74 CARMELLA VITOLO 87 MILL STREET WALLKILL, NY 12589

KENYAN L. NOTT CONSENT NOTE:

THE UNDERSIGNED OWNERS OF THE PROPERTY HEREON STATE THAT THEY ARE FAMILIAR WITH THIS PLAN, ITS CONTENTS AND ITS LEGENDS AND HEREBY CONSENT TO ALL SAID TERMS AND CONDITIONS AS STATED HEREON AND TO THE FILING OF THIS PLAN IN THE OFFICE OF THE CLERK OF THE COUNTY OF ORANGE, IF SO REQUIRED.

S-B-L: 4-1-31.2 KENYAN L. NOTT 81 MILL STREET WALLKILL, NY 12589

CERTIFICATION:

I HEREBY CERTIFY TO THE PARTIES OF INTEREST LISTED BELOW THAT THIS MAP SHOWS THE RESULTS OF AN ACTUAL SURVEY COMPLETED IN THE FIELD ON OCTOBER 6, 2018 BY ANTHONY D. VALDINA, L.S.

SURVEY NOTES:

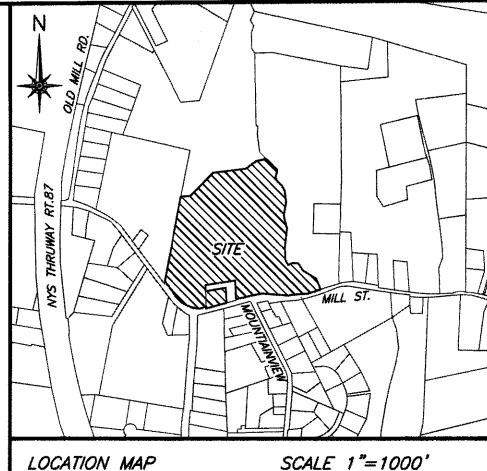
- 1. UNAUTHORIZED ALTERATION OR ADDITION TO A SURVEY MAP BEARING A LICENSED LAND SURVEYOR'S SEAL IS A VIOLATION OF SECTION 7209,
- SUBDIVISION 2, OF THE N.Y. STATE EDUCATION LAW. 2. ONLY COPIES FROM THE ORIGINAL OF THIS SURVEY MARKED WITH AN ORIGINAL OF THE LAND SURVEYOR'S EMBOSSED OR INK SEAL SHALL BE CONSIDERED TO BE VALID COPIES.
- 3. UNDERGROUND IMPROVEMENTS OR ENCROACHMENTS, IF ANY, ARE NOT SHOWN 4. SURVEYED IN ACCORDANCE WITH FILED MAPS, DEEDS, AND PHYSICAL MONUMENTATION
- FOUND AT THE TIME OF SURVEY. 5. SUBJECT TO ANY STATE OF FACTS THAT MAY BE REVEALED BY AN UP TO

MAP REFERENCES:

DATE TITLE ABSTRACT REPORT.

- 1. A MAP ENTITLED "SUBDIVISION PLAN FOR FRANKLYN & ALICE LUZIER" FILED IN THE ORANGE COUNTY CLERK'S OFFICE 05/28/1987 AS MAF #9299.
 2. A MAP ENTITLED "SUBDIVISION PLAN LANDS OF JOSEPH COSTA" FILED IN
- THE ORANGE COUNTY CLERK'S OFFICE 12/06/1996 AS MAP \$262-96.

 3. A MAP ENTITLED "LANDS OF VITOLO" FILED IN THE ORANGE COUNTY
- CLERK'S OFFICE 05/03/2003 AS MAP #53-03.



1662 ROUTE 300, SUITE 138 NEWBURGH, NEW YORK 12550 (845)-629-1567 (phone)

LEGEND - EXISTING PROPERTY LINE ----- LOT LINE TO BE REMOVED EXISTING BUILDINGS

TOWN: NEWBURGH ZONE: RR TOTAL ACREAGE: 32.61±							
SINGLE FAMILY							
No. 1984	REQUIRED	4-1-31.2 EXISTING	4-1-31.2 PROPOSED	4-1-74 EXISTING	4-1-74 PROPOSED		
MINIMUM LOT AREA MINIMUM YARDS	2 ACRES	0.79± ACRES	2.80± ACRES		29.81± ACRES		
FRONT	<i>60</i> ′	*20.1'±	*20.1'±	<i>60'+</i>	<i>60'+</i>		
REAR	100'	*32.0°±	*32.0'±	100'+	100'+		
SIDE 1	<i>50</i> ′	*18.3'±	*18.3'±	<i>50'+</i>	<i>50'+</i>		
SIDE BOTH	100'	*46.6'+	100'+	100'+	100'+		
MINIMUM LOT							
WIDTH	200'	218 ' ±	640'±	200'+	200'+		
DEPTH	<i>300'</i>	*150 ' ±	150'±	<i>300'+</i>	<i>300'+</i>		
% LOT COVERAGE	10%	27%	8%	0%	0%		
% BUILDING COVERAGE	10%	11%	<i>3%</i>	0%	0%		
BUILDING HEIGHT	35' MAX	<35'	<i><35'</i>	<35'	<35°		

* EXISTING VARIANCES APPROVED BY ZBA 03/26/1987

NYSDEC FRESHWATER WETLAND BOUNDARY VALIDATION THE FRESHWATER WETLAND BOUNDARY AS REPRESENTED ON THESE PLANS ACCURATELY DEPICTS THE LIMITS OF FRESHWATER WETLAND NB-4 AS DELINEATED BY MIKE FRATZ ON 09/19/18,

WETLAND BOUNDARY DELINEATION AS VALIDATED BY THE NEW YORK STATE DEPARTMENT OF ENVIRONMENTAL ONSERVATION REMAINS VALID FOR 10 YEARS UNLESS EXISTING EXEMPT ACTIVITIES, AREA HYDROLOGY, OR LAND USE PRACTICES CHANGE (e.g. AGRICULTURAL TO RESIDENTIAL). AFTER 10 YEARS THE BOUNDARY MUST BE REVALIDATED BY DEC STAFF. REVALIDATION MAY INCLUDE A NEW DELINEATION AND SURVEY OF THE WETLAND BOUNDARY. ANY PROPOSED CONSTRUCTION, GRADING, FILLING, EXCAVATING, CLEARING OR OTHER REGULATED ACTIVITY IN THE FRESHWATER WETLAND OR WITHIN 100 FEET OF THE WETLAND BOUNDARY AS DEPICTED ON THIS PLAN REQUIRES A PERMIT FROM THE NYS DEPARTMENT OF ENVIRONMENTAL CONSERVATION UNDER ARTICLE 24 OF THE ENVIRONMENTAL CONSERVATION LAW (FRESHWATER WETLANDS ACT) PRIOR TO COMMENCEMENT OF WORK.

SURVEYOR ANTHONY D. VALDINA, L.S

LANDS OF NOTT & VITOLO LOT LINE CHANGE PLOT PLAN MILL STREET, SBL: 4-1-(31.2 & 74)
TOWN OF NEWBURGH, ORANGE COUNTY, NY

VALDINA CONSULTING ENGINEERS 4 PLEASANT VIEW AVE., NEWBURGH, N.Y.

18-098-FVA

SHEET NUMBER 1 OF 1

2. REVISED 07/05/2019; EXTENDED NYSDEC WETLAND BUFFER
1. REVISED 05/17/2019; REVISED OWNER'S CONSENT NOTE