

McGOEY, HAUSER and EDSALL CONSULTING ENGINEERS D.P.C.

MARK J. EDSALL, P.E., P.P. (NY, NJ & PA) MICHAEL W. WEEKS, P.E. (NY, NJ & PA) MICHAEL J. LAMOREAUX, P.E. (NY, NJ, PA, VT, VA & CT) PATRICK J. HINES LYLE R. SHUTE, P.E. LEED-AP (NY, NJ, PA) Main Office 33 Airport Center Drive Suite 202 New Windsor, New York 12553

(845) 567-3100 fax: (845) 567-3232 e-mail: <u>mheny@mhepc.com</u>

Principal Emeritus: RICHARD D. McGOEY, P.E. (NY & PA) WILLIAM J. HAUSER, P.E. (NY, NJ & PA)

## TOWN OF NEWBURGH PLANNING BOARD TECHNICAL REVIEW COMMENTS

PROJECT:CBPS REALTY, LLC SELF STORAGEPROJECT NO.:18-20PROJECT LOCATION:SECTION 35, BLOCK 3, LOT 21.2REVIEW DATE:29 MARCH 2019MEETING DATE:1 APRIL 2019PROJECT REPRESENTATIVE:FUSCO ENGINEERING

- 1. We are awaiting submission of actual field topography on the site.
- 2. The Long Form EAF submitted identifies the Applicant is proposing three new self storage buildings on an existing vacant parcel. The recently submitted plan contains nine buildings. Long Form submitted should be reviewed and revised for this project.
- **3.** A revised application and fees for the nine buildings should be submitted to the Planning Board.
- **4.** A Stormwater Pollution Prevention Plan (SWPPP) in compliance with Town of Newburgh and NYSDEC regulations is required.
- **5.** Current grading depicted on the site will cause stormwater to flow against each of the structures.
- 6. NYSDOT approval for the use entering the state highway is required. Lead Agency circulation will include NYSDOT. Any improvements to the driveway requested by DOT must be added to the plans in the future.
- **7.** Design of the retaining walls must be incorporated into the plans. Top of wall, base of wall elevations should be provided along the walls.
- **8.** Landscaping in compliance with town regulations is required. A landscaping plan must be submitted.
- 9. Future submissions should address site lighting.
- **10.** Existing topography should be provided on the plan sheets. Re-submittal notice identifies that
  - Regional Office 111 Wheatfield Drive Suite 1 Milford, Pennsylvania 18337 570-296-2765 •



field surveys are being conducted at this time.

- **11.** Proposed rip rap outlet appears to extend across property lines. This should be corrected.
- **12.** Grading in the area of the detention pond should be reviewed. Two, 426 contours exist for the swale coming from the northern portions of the site.
- **13.** The outlet control structure detail identifies 18 inch outlets with elevations which are inconsistent with the elevations on the plans. Actual outlet control device details should be provided consistent with the SWPPP to be submitted.
- **14.** Pond profile detail depicted similarly does not reflect the pond design on the grading plans.
- **15.** Notes on Sheet #2 of 4 identify definitions from the Town of Newburgh's zoning. Notes identify an accessory dwelling, storage of boats and RV's which are not depicted. These notes must be modified for the proposed use.
- 16. Comments from the Jurisdictional Fire Department should be received regarding fire access.
- **17.** Plan will require submission to the Orange County Planning Department for a 239 Review. This should be done upon receipt of future detailed plans.
- **18.** The Planning Board should discuss the need for restroom facilities on the site. No provisions for restrooms have been incorporated in the plans.
- **19.** Provisions for fire sprinkler systems within the self storage buildings should be addressed with the Code Enforcement Department. If required, appropriate water line plans should be provided.
- 20. Zoning Bulk Table identifies the rear yard as 38 feet while 34 feet is labeled on the plans.
- **21.** A side yard of 33 feet is identified on the plans while 38 feet is identified in the Bulk Table. An additional 30 foot side yard is depicted along the western property line.
- **22.** The Applicant is requested to evaluate where front yard setbacks are taken on the lot.
- **23.** The Applicant is requested to review the location of the proposed fencing as designed it will restrict access around each of the structures.
- 24. It is unclear why Tax Map 3.22 is referenced on the Cover Sheet.

Respectfully submitted,

McGoey, Hauser and Edsall Consulting Engineers, D.P.C.

Patrick J. Hines Principal PJH/kbw

## Full Environmental Assessment Form Part 1 - Project and Setting

## **Instructions for Completing Part 1**

Part 1 is to be completed by the applicant or project sponsor. Responses become part of the application for approval or funding, are subject to public review, and may be subject to further verification.

Complete Part 1 based on information currently available. If additional research or investigation would be needed to fully respond to any item, please answer as thoroughly as possible based on current information; indicate whether missing information does not exist, or is not reasonably available to the sponsor; and, when possible, generally describe work or studies which would be necessary to update or fully develop that information.

Applicants/sponsors must complete all items in Sections A & B. In Sections C, D & E, most items contain an initial question that must be answered either "Yes" or "No". If the answer to the initial question is "Yes", complete the sub-questions that follow. If the answer to the initial question is "No", proceed to the next question. Section F allows the project sponsor to identify and attach any additional information. Section G requires the name and signature of the project sponsor to verify that the information contained in Part 1 is accurate and complete.

### A. Project and Sponsor Information.

Name of Action or Project:		· · · · · · · · · · · · · · · · · · ·
CBPS Realty, LLC Self Storage Units		
Project Location (describe, and attach a general location map):		
Town of Newburgh, Tax Map Section 35, Block 3, Lot 21.2, On the Southerly side of route	32 approximetly 750' from t	he Int. Rte 32 & Rte 300
Brief Description of Proposed Action (include purpose or need):		
The applicant is proposing three (3) new self storage buildings on an existing vacant parc	el in the Town of Newburgh,	Orange County, New York.
A. 1//	····	
Name of Applicant/Sponsor:	Telephone: (845) 566-	-8010
CBPS Realty, LLC	E-Mail:	
Address: 208 South Plank Road		
City/PO: Newburgh	State: NY	Zip Code: 12550
Project Contact (if not same as sponsor; give name and title/role):	Telephone: (845) 344-	-5863
Alfred A. Fusco, Jr., P.E.	E-Mail: aafjr@fuscoer	
Address:		
233 East Main St		
City/PO:	State:	Zip Code:
Middletown	NY	10940
Property Owner (if not same as sponsor):	Telephone:	
Same as applicant	E-Mail:	
Address:		
City/PO:	State:	Zip Code:

### **B.** Government Approvals

**B. Government Approvals Funding, or Sponsorship.** ("Funding" includes grants, loans, tax relief, and any other forms of financial assistance.)

Government E	ntity	If Yes: Identify Agency and Approval(s) Required	Application Date (Actual or projected)
a. City Council, Town Board or Village Board of Truste			
b. City, Town or Village Planning Board or Commi	☑Yes □No ssion	Town of Newburgh Planning Board	November 2018
c. City Council, Town or Village Zoning Board of A	∐Yes∐No Appeals		
d. Other local agencies	□Yes□No		
e. County agencies	∐Yes□No		
f. Regional agencies	∐Yes⊡No		
g. State agencies	∐Yes□No		
h. Federal agencies	∐Yes∐No		
If Yes,		or the waterfront area of a Designated Inland W	·

*ii.* Is the project site located in a community with an approved Local Waterfront Revitalization Program? *iii.* Is the project site within a Coastal Erosion Hazard Area?

 $\Box \operatorname{Yes} \mathbb{Z} \operatorname{No}$  $\Box \operatorname{Yes} \mathbb{Z} \operatorname{No}$ 

### C. Planning and Zoning

C.1. Planning and zoning actions.	
<ul> <li>Will administrative or legislative adoption, or amendment of a plan, local law, ordinance, rule or regulation be the only approval(s) which must be granted to enable the proposed action to proceed?</li> <li>If Yes, complete sections C, F and G.</li> <li>If No, proceed to question C.2 and complete all remaining sections and questions in Part 1</li> </ul>	□Yes <b>Z</b> No
C.2. Adopted land use plans.	
a. Do any municipally- adopted (city, town, village or county) comprehensive land use plan(s) include the site where the proposed action would be located?	∐Yes <b>⊠</b> No
If Yes, does the comprehensive plan include specific recommendations for the site where the proposed action would be located?	□Yes□No
<ul> <li>b. Is the site of the proposed action within any local or regional special planning district (for example: Greenway Brownfield Opportunity Area (BOA); designated State or Federal heritage area; watershed management plan; or other?)</li> <li>If Yes, identify the plan(s):</li> </ul>	<b>□</b> Yes <b>☑</b> No
<ul> <li>c. Is the proposed action located wholly or partially within an area listed in an adopted municipal open space plan, or an adopted municipal farmland protection plan?</li> <li>If Yes, identify the plan(s):</li> </ul>	Yes No

C.3. Zoning	
<ul> <li>a. Is the site of the proposed action located in a municipality with an adopted zoning law or ordinance.</li> <li>If Yes, what is the zoning classification(s) including any applicable overlay district?</li> </ul>	Yes No
b. Is the use permitted or allowed by a special or conditional use permit?	<b>ℤ</b> Yes <b>□</b> No
<ul> <li>c. Is a zoning change requested as part of the proposed action?</li> <li>If Yes, <ul> <li>i. What is the proposed new zoning for the site?</li> </ul> </li> </ul>	Yes Z No
C.4. Existing community services.	
a. In what school district is the project site located? Newburgh School District	
b. What police or other public protection forces serve the project site? <u>Town of Newburgh Police</u>	
c. Which fire protection and emergency medical services serve the project site? Town of Newburgh Fire Department	
d. What parks serve the project site? Town of Newburgh - City of Newburgh Parks Department	
D. Project Details	
D.1. Proposed and Potential Development	
a. What is the general nature of the proposed action (e.g., residential, industrial, commercial, recreational; if mixed components)? Commercial	, include all
b. a. Total acreage of the site of the proposed action?4.03 acresb. Total acreage to be physically disturbed?2.25 acresc. Total acreage (project site and any contiguous properties) owned or controlled by the applicant or project sponsor?5.60 acres	
<ul> <li>c. Is the proposed action an expansion of an existing project or use?</li> <li><i>i</i>. If Yes, what is the approximate percentage of the proposed expansion and identify the units (e.g., acres, miles, square feet)? % Units:</li> </ul>	Yes No No Yes Yes
<ul> <li>d. Is the proposed action a subdivision, or does it include a subdivision?</li> <li>If Yes,</li> <li><i>i.</i> Purpose or type of subdivision? (e.g., residential, industrial, commercial; if mixed, specify types)</li> </ul>	Yes ZNo
<ul> <li>ii. Is a cluster/conservation layout proposed?</li> <li>iii. Number of lots proposed?</li></ul>	∐Yes <u>N</u> o
<ul> <li>e. Will proposed action be constructed in multiple phases?</li> <li><i>i</i> If No, anticipated period of construction:12 months</li> <li><i>ii</i> If Yes: <ul> <li>Total number of phases anticipated</li> <li>Anticipated commencement date of phase 1 (including demolition) month year</li> </ul> </li> </ul>	☐ Yes <b>Ø</b> No

,

Generally describe connections or relationships among phases, including any contingencies where progress of one phase may • determine timing or duration of future phases: \_

f. Does the project include new residential uses?	☐ Yes <b>7</b> No
If Yes, show numbers of units proposed.	
One Family Two Family Three Family Multiple Family (four or more)	
Initial Phase	
At completion	
of all phases	
g. Does the proposed action include new non-residential construction (including expansions)?	<b>⊿</b> Yes <b>N</b> o
If Yes,	
<i>i</i> . Total number of structures <u>3</u> <i>ii</i> . Dimensions (in feet) of largest proposed structure: <u>10</u> height; <u>80.5</u> width; and <u>150</u> length	
<i>iii.</i> Approximate extent of building space to be heated or cooled: square feet	
h. Does the proposed action include construction or other activities that will result in the impoundment of any	Yes No
liquids, such as creation of a water supply, reservoir, pond, lake, waste lagoon or other storage?	
If Yes,	
<i>i</i> . Purpose of the impoundment:	
ii. If a water impoundment, the principal source of the water: Ground water Surface water strea	ms Other specify:
iii. If other than water, identify the type of impounded/contained liquids and their source.	
iv Approximate size of the proposed impoundment Volume: million gallons: surface area:	acres
<i>iv.</i> Approximate size of the proposed impoundment. Volume: million gallons; surface area:	
vi. Construction method/materials for the proposed dam or impounding structure (e.g., earth fill, rock, wood, con	crete):
D.2. Project Operations	
a. Does the proposed action include any excavation, mining, or dredging, during construction, operations, or both?	Yes□No
(Not including general site preparation, grading or installation of utilities or foundations where all excavated	
materials will remain onsite)	
If Yes:	
<i>i</i> . What is the purpose of the excavation or dredging? Excavation will be required for the construction of the buildings, acc <i>ii</i> . How much material (including rock, earth, sediments, etc.) is proposed to be removed from the site?	ess road and parking
<ul> <li>Volume (specify tons or cubic yards): N/A</li> </ul>	
Over what duration of time?	
iii. Describe nature and characteristics of materials to be excavated or dredged, and plans to use, manage or dispos	e of them.
iv. Will there be onsite dewatering or processing of excavated materials?	☐Yes <b>/</b> No
If yes, describe.	
v. What is the total area to be dredged or excavated?acres	
v. What is the maximum area to be worked at any one time?	
<i>vii.</i> What would be the maximum depth of excavation or dredging? feet	
viii. Will the excavation require blasting?	<b>Yes</b> No
ix. Summarize site reclamation goals and plan:	
b. Would the proposed action cause or result in alteration of, increase or decrease in size of, or encroachment	∐Yes <b>√</b> No
into any existing wetland, waterbody, shoreline, beach or adjacent area?	∏Yes <b>√</b> No
into any existing wetland, waterbody, shoreline, beach or adjacent area? If Yes:	
<ul><li>into any existing wetland, waterbody, shoreline, beach or adjacent area?</li><li>If Yes:</li><li><i>i</i>. Identify the wetland or waterbody which would be affected (by name, water index number, wetland map number)</li></ul>	
into any existing wetland, waterbody, shoreline, beach or adjacent area? If Yes:	

<ul> <li>Describe how the proposed action would affect that waterbody or wetland, e.g. excavation, fill, place alteration of channels, banks and shorelines. Indicate extent of activities, alterations and additions in N/A</li> </ul>	ment of structures, or square feet or acres:
<i>iii.</i> Will proposed action cause or result in disturbance to bottom sediments? If Yes, describe:	☐ Yes ZNo
<i>iv.</i> Will proposed action cause or result in the destruction or removal of aquatic vegetation? If Yes:	☐ Yes <b>7</b> No
acres of aquatic vegetation proposed to be removed	
<ul> <li>expected acreage of aquatic vegetation proposed to be removed</li> <li>purpose of proposed removal (e.g. beach clearing, invasive species control, boat access):</li> </ul>	
<ul> <li>proposed method of plant removal:</li> <li>if chemical/herbicide treatment will be used, specify product(s):</li> </ul>	· · · · · · · · · · · · · · · · · · ·
v. Describe any proposed reclamation/mitigation following disturbance:	·,
. 2 clento any proposed resumming and renowing distance.	
c. Will the proposed action use, or create a new demand for water?	Yes No
If Yes: <i>i</i> . Total anticipated water usage/demand per day: gallons/day	
<i>ii.</i> Will the proposed action obtain water from an existing public water supply? If Yes:	<b>∠</b> Yes <b>⊡</b> No
Name of district or service area: Newburgh Water District	
<ul> <li>Does the existing public water supply have capacity to serve the proposal?</li> </ul>	Ves No
<ul> <li>Is the project site in the existing district?</li> </ul>	$\mathbf{V}$ Yes $\mathbf{N}$
<ul> <li>Is expansion of the district needed?</li> </ul>	$\Box$ Yes $\Box$ No
<ul> <li>Do existing lines serve the project site?</li> </ul>	$\Box \operatorname{Yes} \overline{\mathbf{Z}} \operatorname{No}$
<i>iii.</i> Will line extension within an existing district be necessary to supply the project?	$\Box Y es \mathbf{\nabla} No$
If Yes:	
Describe extensions or capacity expansions proposed to serve this project:	
Source(s) of supply for the district: Newburgh Water District	
<i>iv.</i> Is a new water supply district or service area proposed to be formed to serve the project site? If, Yes:	🗋 Yes 🗹 No
Applicant/sponsor for new district:	
Date application submitted or anticipated:	
Proposed source(s) of supply for new district:	
v. If a public water supply will not be used, describe plans to provide water supply for the project:	
vi. If water supply will be from wells (public or private), maximum pumping capacity: gallons/n	
d. Will the proposed action generate liquid wastes?	Yes ZNo
If Yes:	
<ul> <li>i. Total anticipated liquid waste generation per day: gallons/day</li> <li>ii. Nature of liquid wastes to be generated (e.g., sanitary wastewater, industrial; if combination, describe approximate volumes or proportions of each):</li> </ul>	all components and
<i>iii.</i> Will the proposed action use any existing public wastewater treatment facilities? If Yes:	Yes No
<ul> <li>Name of wastewater treatment plant to be used:</li></ul>	
<ul> <li>Name of district.</li> <li>Does the existing wastewater treatment plant have capacity to serve the project?</li> </ul>	☐Yes ☐No
<ul> <li>Is the project site in the existing district?</li> </ul>	$\Box$ Yes $\Box$ No
<ul> <li>Is expansion of the district needed?</li> </ul>	

.

1

• Do existing sewer lines serve the project site?	∐Yes <b>Z</b> No
• Will line extension within an existing district be necessary to serve the project?	🗌 Yes 💋 No
If Yes:	
Describe extensions or capacity expansions proposed to serve this project:	
· · · · · · · · · · · · · · · · · · ·	
iv. Will a new wastewater (sewage) treatment district be formed to serve the project site?	🛛 Yes 💋 No
If Yes:	
Applicant/sponsor for new district:	
Date application submitted or anticipated:	
What is the receiving water for the wastewater discharge?	
v. If public facilities will not be used, describe plans to provide wastewater treatment for the project, including spec	cifying proposed
receiving water (name and classification if surface discharge, or describe subsurface disposal plans):	
vi. Describe any plans or designs to capture, recycle or reuse liquid waste:	·····
<i>W. Describe any plans of designs to capture, recycle of redse inquid waste.</i>	
e. Will the proposed action disturb more than one acre and create stormwater runoff, either from new point	<b>⊘</b> Yes <b>N</b> o
sources (i.e. ditches, pipes, swales, curbs, gutters or other concentrated flows of stormwater) or non-point	
source (i.e. sheet flow) during construction or post construction?	
If Yes:	
<i>i</i> . How much impervious surface will the project create in relation to total size of project parcel?	
Square feet or 2.25 acres (impervious surface)	
Square feet or <u>4.03</u> acres (parcel size)	
<i>ii.</i> Describe types of new point sources.	
iii. Where will the stormwater runoff be directed (i.e. on-site stormwater management facility/structures, adjacent j	properties
groundwater, on-site surface water or off-site surface waters)?	properties,
On site stormwater management	
If to surface waters, identify receiving water bodies or wetlands:	
• Will stormwater runoff flow to adjacent properties?	□Yes <b></b> No
iv. Does proposed plan minimize impervious surfaces, use pervious materials or collect and re-use stormwater?	Ves No
f. Does the proposed action include, or will it use on-site, one or more sources of air emissions, including fuel	Yes No
combustion, waste incineration, or other processes or operations?	
If Yes, identify:	
i. Mobile sources during project operations (e.g., heavy equipment, fleet or delivery vehicles)	
ii. Stationary sources during construction (e.g., power generation, structural heating, batch plant, crushers)	
iii. Stationary sources during operations (e.g., process emissions, large boilers, electric generation)	
g. Will any air emission sources named in D.2.f (above), require a NY State Air Registration, Air Facility Permit,	∐Yes <b>Z</b> No
or Federal Clean Air Act Title IV or Title V Permit?	
If Yes:	
<i>i</i> . Is the project site located in an Air quality non-attainment area? (Area routinely or periodically fails to meet	□Yes□No
ambient air quality standards for all or some parts of the year)	
<i>ii.</i> In addition to emissions as calculated in the application, the project will generate:	
•Tons/year (short tons) of Carbon Dioxide (CO <sub>2</sub> )	
•Tons/year (short tons) of Nitrous Oxide (N <sub>2</sub> O)	
Tons/year (short tons) of Perfluorocarbons (PFCs)	
•Tons/year (short tons) of Sulfur Hexafluoride (SF <sub>6</sub> )	
<ul> <li>Tons/year (short tons) of Carbon Dioxide equivalent of Hydroflourocarbons (HFCs)</li> </ul>	
Tons/year (short tons) of Hazardous Air Pollutants (HAPs)	

h. Will the proposed action generate or emit methane (inc landfills, composting facilities)?	luding, but not limited to, sewage treatment plants,	Yes
If Yes:		
<i>i</i> . Estimate methane generation in tons/year (metric):		
<i>ii</i> . Describe any methane capture, control or elimination r	measures included in project design (e.g., combustion to	zenerate heat or
electricity, flaring):		5
i. Will the proposed action result in the release of air pollu	stants from open-air operations or processes, such as	Yes No
quarry or landfill operations?	· · · ·	
If Yes: Describe operations and nature of emissions (e.g.,	diesel exhaust, rock particulates/dust):	
j. Will the proposed action result in a substantial increase	in traffic above present levels or generate substantial	Yes No
new demand for transportation facilities or services?		
If Yes:		
<i>i</i> . When is the peak traffic expected (Check all that apply	y): 🗌 Morning 📄 Evening 🔤 Weekend	
Randomly between hours of to	y):Morning Eveningweekend  semi-trailer truck trips/day: Proposed Net increase/decrease ring?	
ii. For commercial activities only, projected number of s	semi-trailer truck trips/day:	
iii. Parking spaces: Existing	Proposed Net increase/decrease	
iv. Does the proposed action include any shared use park	ing?	□Yes No
v. If the proposed action includes any modification of ex	disting roads, creation of new roads or change in existing	access, describe:
vi. Are public/private transportation service(s) or facilities	s available within ½ mile of the proposed site?	Yes No
vii Will the proposed action include access to public trans		∐Yes No
or other alternative fueled vehicles?	· · · · · · · · · · · · · · · · · · ·	
viii. Will the proposed action include plans for pedestrian	or bicycle accommodations for connections to existing	∐Yes  No
pedestrian or bicycle routes?	-	
k. Will the proposed action (for commercial or industrial p	projects only) generate new or additional demand	
for energy?	nojects only) generate new of auditional demand	Yes No
If Yes:		
<i>i</i> . Estimate annual electricity demand during operation of	the proposed action:	
ii. Anticipated sources/suppliers of electricity for the proje	ect (e.g., on-site combustion, on-site renewable, via grid/	ocal utility, or
other):	•	
iii. Will the proposed action require a new, or an upgrade t	to, an existing substation?	Yes No
	····	
l. Hours of operation. Answer all items which apply.		
<i>i</i> . During Construction:	ii. During Operations:	
Monday - Friday: 7AM - 6 PM	Monday - Friday:	
Saturday: 7AM - 6 PM	• Saturday: 7AM - 9 PM	
Sunday:	• Sunday: 7AM - 9 PM	
Holidays:N/A	• Holidays: 7AM - 9 PM	

L.

¥

<ul> <li>m. Will the proposed action produce noise that will exceed existing ambient noise levels during construction, operation, or both?</li> <li>If yes: <ul> <li>i. Provide details including sources, time of day and duration:</li> </ul> </li> </ul>	☐ Yes <b>Ø</b> No
<ul> <li>ii. Will proposed action remove existing natural barriers that could act as a noise barrier or screen?</li> <li>Describe:</li> </ul>	☐ Yes ☐ No
<ul> <li>n Will the proposed action have outdoor lighting?</li> <li>If yes:</li> <li><i>i</i>. Describe source(s), location(s), height of fixture(s), direction/aim, and proximity to nearest occupied structures:</li> <li><u>The new buildings will have wall mounted lighting at approximately 9 feet high, the parking area will have approximately 20 foot lights.</u></li> </ul>	Yes No
<ul> <li>ii. Will proposed action remove existing natural barriers that could act as a light barrier or screen?</li> <li>Describe:</li></ul>	☐ Yes <b>Ø</b> No
<ul> <li>Does the proposed action have the potential to produce odors for more than one hour per day?         If Yes, describe possible sources, potential frequency and duration of odor emissions, and proximity to nearest occupied structures:     </li> </ul>	∐Yes <b>Z</b> No
<ul> <li>p. Will the proposed action include any bulk storage of petroleum (combined capacity of over 1,100 gallons) or chemical products (185 gallons in above ground storage or an amount in underground storage)?</li> <li>If Yes: <ul> <li><i>i</i>. Product(s) to be stored</li> <li><i>ii</i>. Volume(s) per unit time (e.g., month, year)</li> </ul> </li> </ul>	Yes ZNo
<ul> <li>q. Will the proposed action (commercial, industrial and recreational projects only) use pesticides (i.e., herbicides, insecticides) during construction or operation?</li> <li>If Yes: <ul> <li>i. Describe proposed treatment(s):</li> </ul> </li> </ul>	Yes <b>V</b> No
ii. Will the proposed action use Integrated Pest Management Practices?         r. Will the proposed action (commercial or industrial projects only) involve or require the management or disposal of solid waste (excluding hazardous materials)?         If Yes:         i. Describe any solid waste(s) to be generated during construction or operation of the facility:         • Construction:       1         tons per       month (unit of time)         • Operation :       1/4 tons per         iii. Describe any proposals for on-site minimization, recycling or reuse of materials to avoid disposal as solid waste         • Construction:       Recycling	
Construction: <u>Recycling</u> Operation: <u>Recycling</u> iii. Proposed disposal methods/facilities for solid waste generated on-site:	
Construction: OCSW	
Operation: OCSW	

	inication of a solid waste n	nanagement facility?	🗌 Yes 💋 No
<ul><li>If Yes:</li><li><i>i</i>. Type of management or handling of waste proposed other disposal activities):</li></ul>		g or transfer station, composting	, landfill, or
<i>ii.</i> Anticipated rate of disposal/processing:		······································	
• Tons/month, if transfer or other non-		nent, or	
• Tons/hour, if combustion or thermal	treatment		
<ul><li>iii. If landfill, anticipated site life:</li><li>t. Will proposed action at the site involve the commercial</li></ul>	years	man an disposal of homendous	
waste?	a generation, treatment, sto	orage, or disposal of hazardous	Yes No
If Yes:			
<i>i</i> . Name(s) of all hazardous wastes or constituents to be	e generated, handled or ma	naged at facility:	
<i>ii.</i> Generally describe processes or activities involving	havardova wastog or consti	hyonta:	
". Generally describe processes of activities involving i	mazardous wastes or constr		
<i>iii.</i> Specify amount to be handled or generatedt	ons/month		
iv. Describe any proposals for on-site minimization, rec	cycling or reuse of hazardo	us constituents:	
Will any hornedous waster he discould the wisting			
v. Will any hazardous wastes be disposed at an existing If Yes: provide name and location of facility:		acility?	Yes No
If No: describe proposed management of any hazardous	•		
		ent to a nazardous waste facility	
E. Site and Setting of Proposed Action			
E.1. Land uses on and surrounding the project site			······
a. Existing land uses.	· · · · ·		
a. Existing land uses. <i>i</i> . Check all uses that occur on, adjoining and near the	project site.	ral (non form)	
a. Existing land uses. <i>i</i> . Check all uses that occur on, adjoining and near the ✓ Urban ☐ Industrial ✔ Commercial ✔ Resid	lential (suburban) 🔲 Ru	ıral (non-farm)	
a. Existing land uses. <i>i</i> . Check all uses that occur on, adjoining and near the	lential (suburban) 🔲 Ru	ıral (non-farm)	
a. Existing land uses. <i>i</i> . Check all uses that occur on, adjoining and near the Urban Industrial Commercial Resid Forest Agriculture Aquatic Other	lential (suburban) 🔲 Ru	ıral (non-farm)	
<ul> <li>a. Existing land uses.</li> <li><i>i</i>. Check all uses that occur on, adjoining and near the</li> <li><i>I</i> Urban Industrial Commercial Resid</li> <li><i>I</i> Forest Agriculture Aquatic Other</li> <li><i>ii</i>. If mix of uses, generally describe:</li> </ul>	lential (suburban) 🔲 Ru	ıral (non-farm)	
<ul> <li>a. Existing land uses.</li> <li><i>i</i>. Check all uses that occur on, adjoining and near the</li> <li><i>i</i>. Urban Industrial I Commercial Resid</li> <li><i>i</i>. Forest Agriculture Aquatic I Other</li> <li><i>ii</i>. If mix of uses, generally describe:</li> </ul>	lential (suburban)		
a. Existing land uses. <i>i</i> . Check all uses that occur on, adjoining and near the Urban Industrial Commercial Resid Forest Agriculture Aquatic Other <i>ii</i> . If mix of uses, generally describe: b. Land uses and covertypes on the project site. Land use or	Current	Acreage After	Change
a. Existing land uses. i. Check all uses that occur on, adjoining and near the Urban Industrial Commercial Resid Forest Agriculture Aquatic Other ii. If mix of uses, generally describe: b. Land uses and covertypes on the project site. Land use or Covertype	lential (suburban)		Change (Acres +/-)
a. Existing land uses. <i>i</i> . Check all uses that occur on, adjoining and near the Urban Industrial Commercial Resid Forest Agriculture Aquatic Other <i>ii</i> . If mix of uses, generally describe: b. Land uses and covertypes on the project site. Land use or Covertype	Current	Acreage After	
a. Existing land uses. <i>i</i> . Check all uses that occur on, adjoining and near the Urban Industrial Commercial Resid Forest Agriculture Aquatic Other <i>ii</i> . If mix of uses, generally describe: b. Land uses and covertypes on the project site. Land use or Covertype • Roads, buildings, and other paved or impervious	Current Acreage	Acreage After Project Completion	(Acres +/-)
<ul> <li>a. Existing land uses. <ul> <li>i. Check all uses that occur on, adjoining and near the</li> <li>I Urban Industrial Commercial Resid</li> <li>Forest Agriculture Aquatic Other</li> <li>ii. If mix of uses, generally describe:</li> </ul> </li> <li>b. Land uses and covertypes on the project site. <ul> <li>Land use or</li> <li>Covertype</li> </ul> </li> <li>Roads, buildings, and other paved or impervious surfaces</li> <li>Forested</li> </ul>	ential (suburban)	Acreage After Project Completion 53,810	(Acres +/-) 53,810
<ul> <li>a. Existing land uses. <ul> <li>i. Check all uses that occur on, adjoining and near the</li> <li>I Urban Industrial Commercial Resid</li> <li>Forest Agriculture Aquatic Other</li> <li>ii. If mix of uses, generally describe:</li> </ul> </li> <li>b. Land uses and covertypes on the project site. <ul> <li>Land use or</li> <li>Covertype</li> </ul> </li> <li>Roads, buildings, and other paved or impervious surfaces</li> <li>Forested</li> <li>Meadows, grasslands or brushlands (non-</li> </ul>	lential (suburban) r (specify): Current Acreage 0 82,328	Acreage After Project Completion 53,810 80,000	(Acres +/-) 53,810 2,328
a. Existing land uses. <i>i</i> . Check all uses that occur on, adjoining and near the ✓ Urban ☐ Industrial ✓ Commercial ✓ Resid ☐ Forest ☐ Agriculture ☐ Aquatic ☐ Other <i>ii</i> . If mix of uses, generally describe: b. Land uses and covertypes on the project site. Land use or Covertype Roads, buildings, and other paved or impervious surfaces Forested Meadows, grasslands or brushlands (non- agricultural, including abandoned agricultural) Agricultural (includes active orchards, field, greenhouse etc.) Surface water features	Inential (suburban) Ru   r (specify):	Acreage After Project Completion 53,810 80,000 5,721 0	(Acres +/-) 53,810 2,328 87,497 0
<ul> <li>a. Existing land uses. <ul> <li>i. Check all uses that occur on, adjoining and near the</li> <li>I Urban Industrial Commercial Reside</li> <li>Forest Agriculture Aquatic Other</li> <li>ii. If mix of uses, generally describe:</li> </ul> </li> <li>b. Land uses and covertypes on the project site. <ul> <li>Land use or</li> <li>Covertype</li> </ul> </li> <li>Roads, buildings, and other paved or impervious surfaces</li> <li>Forested</li> <li>Meadows, grasslands or brushlands (non-agricultural, including abandoned agricultural)</li> <li>Agricultural (includes active orchards, field, greenhouse etc.)</li> <li>Surface water features (lakes, ponds, streams, rivers, etc.)</li> </ul>	Inential (suburban) Inential (suburban)   r (specify): Inential (suburban)   Current Current   Acreage 0   82,328 93,218   0 0   0 0   0 0   0 0   0 0   0 0	Acreage After Project Completion 53,810 80,000 5,721 0 0	(Acres +/-) 53,810 2,328 87,497 0 0
<ul> <li>a. Existing land uses. <ul> <li>i. Check all uses that occur on, adjoining and near the</li> <li>I Urban Industrial Commercial Reside</li> <li>Forest Agriculture Aquatic Other</li> <li>ii. If mix of uses, generally describe:</li> </ul> </li> <li>b. Land uses and covertypes on the project site. <ul> <li>Land use or</li> <li>Covertype</li> </ul> </li> <li>Roads, buildings, and other paved or impervious surfaces</li> <li>Forested</li> <li>Meadows, grasslands or brushlands (non-agricultural, including abandoned agricultural)</li> <li>Agricultural (includes active orchards, field, greenhouse etc.)</li> <li>Surface water features (lakes, ponds, streams, rivers, etc.)</li> <li>Wetlands (freshwater or tidal)</li> </ul>	Inential (suburban) Ru   r (specify):	Acreage After Project Completion 53,810 80,000 5,721 0	(Acres +/-) 53,810 2,328 87,497 0
<ul> <li>a. Existing land uses. <ul> <li>i. Check all uses that occur on, adjoining and near the</li> <li>Z Urban Industrial Commercial Resides</li> <li>Forest Agriculture Aquatic Other</li> <li>ii. If mix of uses, generally describe:</li> </ul> </li> <li>b. Land uses and covertypes on the project site. <ul> <li>Land use or</li> <li>Covertype</li> </ul> </li> <li>Roads, buildings, and other paved or impervious surfaces</li> <li>Forested</li> <li>Meadows, grasslands or brushlands (non-agricultural, including abandoned agricultural)</li> <li>Agricultural (includes active orchards, field, greenhouse etc.)</li> <li>Surface water features (lakes, ponds, streams, rivers, etc.)</li> <li>Wetlands (freshwater or tidal)</li> <li>Non-vegetated (bare rock, earth or fill)</li> </ul>	Inential (suburban) Inential (suburban)   r (specify): Inential (suburban)   Current Current   Acreage 0   82,328 93,218   0 0   0 0   0 0   0 0   0 0   0 0	Acreage After Project Completion 53,810 80,000 5,721 0 0	(Acres +/-) 53,810 2,328 87,497 0 0
a. Existing land uses. <i>i</i> . Check all uses that occur on, adjoining and near the ✓ Urban ☐ Industrial ✓ Commercial ✓ Resid ☐ Forest ☐ Agriculture ☐ Aquatic ☐ Other <i>ii</i> . If mix of uses, generally describe: b. Land uses and covertypes on the project site. Land use or Covertype • Roads, buildings, and other paved or impervious surfaces • Forested • Meadows, grasslands or brushlands (non- agricultural, including abandoned agricultural) • Agricultural (includes active orchards, field, greenhouse etc.) • Surface water features (lakes, ponds, streams, rivers, etc.) • Wetlands (freshwater or tidal)	Inential (suburban) Ru   r (specify): Ru   Current Acreage   0 82,328   93,218 0   0 0   0 0   0 0   0 0   0 0	Acreage After Project Completion 53,810 80,000 5,721 0 0 0 0	(Acres +/-) 53,810 2,328 87,497 0 0 0

6

¥

<ul><li>c. Is the project site presently used by members of the community for public recreation?</li><li><i>i</i>. If Yes: explain:</li></ul>	☐ Yes <b>Z</b> No
<ul> <li>d. Are there any facilities serving children, the elderly, people with disabilities (e.g., schools, hospitals, licens day care centers, or group homes) within 1500 feet of the project site?</li> <li>If Yes,</li> <li><i>i.</i> Identify Facilities:</li> </ul>	ed Yes ZiNo
e. Does the project site contain an existing dam?	☐ Yes <b>∕</b> No
If Yes: <i>i</i> . Dimensions of the dam and impoundment:	
Development of the second s	
Dam height: feet     Dam length: feet	
Volume impounded: gallons OR acre-feet	
<i>ii.</i> Dam's existing hazard classification: <i>iii.</i> Provide date and summarize results of last inspection:	
f. Has the project site ever been used as a municipal, commercial or industrial solid waste management facility or does the project site adjoin property which is now, or was at one time, used as a solid waste management	
If Yes: <i>i</i> . Has the facility been formally closed?	□Yes□ No
If yes, cite sources/documentation:	
<i>ii.</i> Describe the location of the project site relative to the boundaries of the solid waste management facility:	
iii. Describe any development constraints due to the prior solid waste activities:	
<ul> <li>g. Have hazardous wastes been generated, treated and/or disposed of at the site, or does the project site adjoin property which is now or was at one time used to commercially treat, store and/or dispose of hazardous was if Yes:</li> <li><i>i</i>. Describe waste(s) handled and waste management activities, including approximate time when activities of the store and the store at the s</li></ul>	ste?
<ul> <li>h. Potential contamination history. Has there been a reported spill at the proposed project site, or have any remedial actions been conducted at or adjacent to the proposed site?</li> <li>If Yes:</li> </ul>	Yes Z No
<i>i</i> . Is any portion of the site listed on the NYSDEC Spills Incidents database or Environmental Site Remediation database? Check all that apply:	☐ Yes ☐ No
Yes - Spills Incidents database       Provide DEC ID number(s):	
<ul> <li>Yes – Environmental Site Remediation database</li> <li>Provide DEC ID number(s):</li> <li>Neither database</li> </ul>	
<i>ii.</i> If site has been subject of RCRA corrective activities, describe control measures:	
<i>iii.</i> Is the project within 2000 feet of any site in the NYSDEC Environmental Site Remediation database? If yes, provide DEC ID number(s):	Yes
<i>iv.</i> If yes to (i), (ii) or (iii) above, describe current status of site(s):	

v. Is the project site subject to an institutional control limiting property uses?		☐ Yes <b>Z</b> No
<ul> <li>If yes, DEC site ID number:</li> <li>Describe the type of institutional control (e.g., deed restriction or easement):</li> </ul>		
• Describe any use limitations:		
Describe any engineering controls:		
<ul> <li>Will the project affect the institutional or engineering controls in place?</li> <li>Explain:</li></ul>		☐ Yes ☐ No
E.2. Natural Resources On or Near Project Site		
a. What is the average depth to bedrock on the project site?	6+ feet	
b. Are there bedrock outcroppings on the project site?	7 8 9	Yes ZNo
If Yes, what proportion of the site is comprised of bedrock outcroppings?	%	
c. Predominant soil type(s) present on project site: MdB	100 %	<u> </u>
	9	6 6
d. What is the average depth to the water table on the project site? Average:	feet	
e. Drainage status of project site soils: Well Drained: % of sit	e	
$\checkmark$ Moderately Well Drained: <u>100</u> % of sit	e	
Poorly Drained% of sit	e	
f. Approximate proportion of proposed action site with slopes: 🔽 0-10%:	% of site	
<b>10-15%</b> :	% of site	
$\Box$ 15% or greater:	<u>%</u> of site	
g. Are there any unique geologic features on the project site?		☐ Yes <mark>7</mark> No
If Yes, describe:		
h. Surface water features.		
h. Surface water features.	g streams, rivers,	Yes No
<ul> <li>h. Surface water features.</li> <li>i. Does any portion of the project site contain wetlands or other waterbodies (including ponds or lakes)?</li> </ul>	g streams, rivers,	□Yes <b>∑</b> No
<ul> <li>h. Surface water features.</li> <li><i>i</i>. Does any portion of the project site contain wetlands or other waterbodies (including ponds or lakes)?</li> <li><i>ii</i>. Do any wetlands or other waterbodies adjoin the project site?</li> </ul>	g streams, rivers,	□Yes <b>∑</b> No <b>∑</b> Yes□No
<ul> <li>h. Surface water features.</li> <li>i. Does any portion of the project site contain wetlands or other waterbodies (including ponds or lakes)?</li> <li>ii. Do any wetlands or other waterbodies adjoin the project site?</li> <li>If Yes to either i or ii, continue. If No, skip to E.2.i.</li> </ul>		<b>Z</b> Yes No
<ul> <li>h. Surface water features.</li> <li>i. Does any portion of the project site contain wetlands or other waterbodies (including ponds or lakes)?</li> <li>ii. Do any wetlands or other waterbodies adjoin the project site?</li> <li>If Yes to either i or ii, continue. If No, skip to E.2.i.</li> <li>iii. Are any of the wetlands or waterbodies within or adjoining the project site regulated</li> </ul>		
<ul> <li>h. Surface water features.</li> <li>i. Does any portion of the project site contain wetlands or other waterbodies (including ponds or lakes)?</li> <li>ii. Do any wetlands or other waterbodies adjoin the project site?</li> <li>If Yes to either i or ii, continue. If No, skip to E.2.i.</li> <li>iii. Are any of the wetlands or waterbodies within or adjoining the project site regulater state or local agency?</li> </ul>	d by any federal,	<b>Z</b> Yes No
<ul> <li>h. Surface water features.</li> <li>i. Does any portion of the project site contain wetlands or other waterbodies (including ponds or lakes)?</li> <li>ii. Do any wetlands or other waterbodies adjoin the project site?</li> <li>If Yes to either i or ii, continue. If No, skip to E.2.i.</li> <li>iii. Are any of the wetlands or waterbodies within or adjoining the project site regulater state or local agency?</li> <li>iv. For each identified regulated wetland and waterbody on the project site, provide the</li> </ul>	d by any federal, following information:	☑Yes□No ☑Yes□No
<ul> <li>h. Surface water features.</li> <li>i. Does any portion of the project site contain wetlands or other waterbodies (including ponds or lakes)?</li> <li>ii. Do any wetlands or other waterbodies adjoin the project site?</li> <li>If Yes to either i or ii, continue. If No, skip to E.2.i.</li> <li>iii. Are any of the wetlands or waterbodies within or adjoining the project site regulate state or local agency?</li> <li>iv. For each identified regulated wetland and waterbody on the project site, provide the</li> <li>Streams: Name</li> </ul>	d by any federal, following information: Classification	☑Yes□No ☑Yes□No
<ul> <li>h. Surface water features. <ul> <li>i. Does any portion of the project site contain wetlands or other waterbodies (including ponds or lakes)?</li> <li>ii. Do any wetlands or other waterbodies adjoin the project site?</li> </ul> </li> <li>If Yes to either i or ii, continue. If No, skip to E.2.i. <ul> <li>iii. Are any of the wetlands or waterbodies within or adjoining the project site regulater state or local agency?</li> <li>iv. For each identified regulated wetland and waterbody on the project site, provide the <ul> <li>Streams:</li> <li>Name</li> <li>Lakes or Ponds:</li> </ul> </li> </ul></li></ul>	d by any federal, following information: Classification Classification	₽Yes∏No ₽Yes∏No
<ul> <li>h. Surface water features. <ol> <li>Does any portion of the project site contain wetlands or other waterbodies (including ponds or lakes)?</li> <li>Do any wetlands or other waterbodies adjoin the project site?</li> </ol> </li> <li>If Yes to either <i>i</i> or <i>ii</i>, continue. If No, skip to E.2.i.</li> <li><i>iii</i>. Are any of the wetlands or waterbodies within or adjoining the project site regulates state or local agency?</li> <li><i>iv</i>. For each identified regulated wetland and waterbody on the project site, provide the <ol> <li>Streams: Name</li> <li>Lakes or Ponds: Name</li> <li>Wetlands: Name</li> </ol> </li> </ul>	d by any federal, following information: Classification Classification	₽Yes⊡No ₽Yes⊡No
<ul> <li>h. Surface water features.</li> <li><i>i</i>. Does any portion of the project site contain wetlands or other waterbodies (including ponds or lakes)?</li> <li><i>ii</i>. Do any wetlands or other waterbodies adjoin the project site?</li> <li>If Yes to either <i>i</i> or <i>ii</i>, continue. If No, skip to E.2.i.</li> <li><i>iii</i>. Are any of the wetlands or waterbodies within or adjoining the project site regulated state or local agency?</li> <li><i>iv</i>. For each identified regulated wetland and waterbody on the project site, provide the</li> <li>Streams: Name</li> <li>Lakes or Ponds: Name</li> <li>Wetlands: Name</li> <li>Wetland No. (if regulated by DEC)</li> <li><i>v</i>. Are any of the above water bodies listed in the most recent compilation of NYS waterbodies waterbodies listed in the most recent compilation of NYS waterbodies listed in the most recent com</li></ul>	d by any federal, following information: Classification Classification Approximate Size	₽Yes⊡No ₽Yes⊡No
<ul> <li>h. Surface water features.</li> <li><i>i</i>. Does any portion of the project site contain wetlands or other waterbodies (including ponds or lakes)?</li> <li><i>ii</i>. Do any wetlands or other waterbodies adjoin the project site?</li> <li>If Yes to either <i>i</i> or <i>ii</i>, continue. If No, skip to E.2.i.</li> <li><i>iii</i>. Are any of the wetlands or waterbodies within or adjoining the project site regulated state or local agency?</li> <li><i>iv</i>. For each identified regulated wetland and waterbody on the project site, provide the</li> <li>Streams: Name</li> <li>Lakes or Ponds: Name</li> <li>Wetlands: Name</li> <li>Wetland No. (if regulated by DEC)</li> <li><i>v</i>. Are any of the above water bodies listed in the most recent compilation of NYS wate waterbodies?</li> </ul>	d by any federal, following information: Classification Classification Approximate Size er quality-impaired	☑Yes□No ☑Yes□No □Yes ☑No
<ul> <li>h. Surface water features.</li> <li><i>i</i>. Does any portion of the project site contain wetlands or other waterbodies (including ponds or lakes)?</li> <li><i>ii</i>. Do any wetlands or other waterbodies adjoin the project site?</li> <li>If Yes to either <i>i</i> or <i>ii</i>, continue. If No, skip to E.2.i.</li> <li><i>iii</i>. Are any of the wetlands or waterbodies within or adjoining the project site regulated state or local agency?</li> <li><i>iv</i>. For each identified regulated wetland and waterbody on the project site, provide the</li> <li>Streams: Name</li> <li>Lakes or Ponds: Name</li> <li>Wetlands: Name</li> <li>Wetland No. (if regulated by DEC)</li> <li><i>v</i>. Are any of the above water bodies listed in the most recent compilation of NYS waterbodies waterbodies listed in the most recent compilation of NYS waterbodies listed in the most recent com</li></ul>	d by any federal, following information: Classification Classification Approximate Size er quality-impaired	☑Yes□No ☑Yes□No □Yes ☑No
<ul> <li>h. Surface water features.</li> <li><i>i</i>. Does any portion of the project site contain wetlands or other waterbodies (including ponds or lakes)?</li> <li><i>ii</i>. Do any wetlands or other waterbodies adjoin the project site?</li> <li>If Yes to either <i>i</i> or <i>ii</i>, continue. If No, skip to E.2.i.</li> <li><i>iii</i>. Are any of the wetlands or waterbodies within or adjoining the project site regulates state or local agency?</li> <li><i>iv</i>. For each identified regulated wetland and waterbody on the project site, provide the</li> <li>Streams: Name</li></ul>	d by any federal, following information: Classification Classification Approximate Size er quality-impaired	✓Yes No ✓Yes No
<ul> <li>h. Surface water features. <ul> <li>i. Does any portion of the project site contain wetlands or other waterbodies (including ponds or lakes)?</li> <li>ii. Do any wetlands or other waterbodies adjoin the project site?</li> </ul> </li> <li>If Yes to either <i>i</i> or <i>ii</i>, continue. If No, skip to E.2.i.</li> <li>iii. Are any of the wetlands or waterbodies within or adjoining the project site regulates state or local agency?</li> <li>iv. For each identified regulated wetland and waterbody on the project site, provide the <ul> <li>Streams:</li> <li>Name</li> <li>Lakes or Ponds:</li> <li>Name</li> <li>Wetlands:</li> <li>Name</li> <li>Wetland No. (if regulated by DEC)</li> </ul> </li> <li>v. Are any of the above water bodies listed in the most recent compilation of NYS wate waterbodies?</li> <li>If yes, name of impaired water body/bodies and basis for listing as impaired:</li> </ul>	d by any federal, following information: Classification Classification Approximate Size er quality-impaired	☑Yes□No ☑Yes□No □Yes ☑No
<ul> <li>h. Surface water features. <ul> <li>i. Does any portion of the project site contain wetlands or other waterbodies (including ponds or lakes)?</li> <li>ii. Do any wetlands or other waterbodies adjoin the project site?</li> </ul> </li> <li>If Yes to either i or ii, continue. If No, skip to E.2.i. <ul> <li>iii. Are any of the wetlands or waterbodies within or adjoining the project site regulater state or local agency?</li> <li>iv. For each identified regulated wetland and waterbody on the project site, provide the <ul> <li>Streams:</li> <li>Name</li> <li>Lakes or Ponds:</li> <li>Name</li> <li>Wetlands:</li> <li>Name</li> <li>Wetland No. (if regulated by DEC)</li> </ul> </li> <li>v. Are any of the above water bodies listed in the most recent compilation of NYS water waterbodies?</li> <li>If yes, name of impaired water body/bodies and basis for listing as impaired:</li> <li>i. Is the project site in a designated Floodway?</li> </ul> </li> <li>j. Is the project site in the 100 year Floodplain?</li> </ul>	d by any federal, following information: Classification Classification Approximate Size er quality-impaired	✓Yes No ✓Yes No ✓Yes ØNo ✓Yes ØNo ✓Yes ØNo
<ul> <li>h. Surface water features.</li> <li><i>i</i>. Does any portion of the project site contain wetlands or other waterbodies (including ponds or lakes)?</li> <li><i>ii</i>. Do any wetlands or other waterbodies adjoin the project site?</li> <li>If Yes to either <i>i</i> or <i>ii</i>, continue. If No, skip to E.2.i.</li> <li><i>iii</i>. Are any of the wetlands or waterbodies within or adjoining the project site regulated state or local agency?</li> <li><i>iv</i>. For each identified regulated wetland and waterbody on the project site, provide the • Streams: Name</li></ul>	d by any federal, following information: Classification Classification Approximate Size er quality-impaired	✓Yes No ✓Yes No ✓Yes ✓No
<ul> <li>h. Surface water features.</li> <li><i>i</i>. Does any portion of the project site contain wetlands or other waterbodies (including ponds or lakes)?</li> <li><i>ii</i>. Do any wetlands or other waterbodies adjoin the project site?</li> <li>If Yes to either <i>i</i> or <i>ii</i>, continue. If No, skip to E.2.i.</li> <li><i>iii</i>. Are any of the wetlands or waterbodies within or adjoining the project site regulated state or local agency?</li> <li><i>iv</i>. For each identified regulated wetland and waterbody on the project site, provide the • Streams: Name</li></ul>	d by any federal, following information: Classification Classification Approximate Size er quality-impaired	✓Yes No ✓Yes No ✓Yes ØNo ✓Yes ØNo ✓Yes ØNo
<ul> <li>h. Surface water features. <ul> <li><i>i</i>. Does any portion of the project site contain wetlands or other waterbodies (including ponds or lakes)?</li> <li><i>ii</i>. Do any wetlands or other waterbodies adjoin the project site?</li> </ul> </li> <li>If Yes to either <i>i</i> or <i>ii</i>, continue. If No, skip to E.2.i.</li> <li><i>iii</i>. Are any of the wetlands or waterbodies within or adjoining the project site regulates state or local agency?</li> <li><i>iv</i>. For each identified regulated wetland and waterbody on the project site, provide the <ul> <li>Streams:</li> <li>Name</li> <li>Lakes or Ponds:</li> <li>Name</li> <li>Wetlands:</li> <li>Name</li> <li>Wetland No. (if regulated by DEC)</li> </ul> </li> <li><i>v</i>. Are any of the above water bodies listed in the most recent compilation of NYS wate waterbodies?</li> <li>If yes, name of impaired water body/bodies and basis for listing as impaired:</li> <li><i>i</i>. Is the project site in the 100 year Floodplain?</li> <li>k. Is the project site in the 500 year Floodplain?</li> </ul> <li>I. Is the project site located over, or immediately adjoining, a primary, principal or sole If Yes:</li>	d by any federal, following information: Classification Classification Approximate Size er quality-impaired source aquifer?	✓Yes No ✓Yes No ✓Yes ØNo ✓Yes ØNo ✓Yes ØNo ✓Yes ØNo
<ul> <li>h. Surface water features.</li> <li><i>i</i>. Does any portion of the project site contain wetlands or other waterbodies (including ponds or lakes)?</li> <li><i>ii</i>. Do any wetlands or other waterbodies adjoin the project site?</li> <li>If Yes to either <i>i</i> or <i>ii</i>, continue. If No, skip to E.2.i.</li> <li><i>iii</i>. Are any of the wetlands or waterbodies within or adjoining the project site regulated state or local agency?</li> <li><i>iv</i>. For each identified regulated wetland and waterbody on the project site, provide the • Streams: Name</li></ul>	d by any federal, following information: Classification Classification Approximate Size er quality-impaired source aquifer?	✓Yes No ✓Yes No ✓Yes ØNo ✓Yes ØNo ✓Yes ØNo ✓Yes ØNo

.

v

m. Identify the predominant wild	ife species that occupy or use the			
Deer	Squirrel	Rab		· <u> </u>
Deer		Rab		
Deer	Squirrel	Rab		
n. Does the project site contain a c	lesignated significant natural co	mmunity?		☐Yes <b>⁄</b> No
If Yes:	- (	ania frandrainantian).		
<i>i</i> . Describe the habitat/communities	ly (composition, function, and o	asis for designation).		
ii. Source(s) of description or ev	aluation.		· · ·	
<i>iii.</i> Extent of community/habitat:				
• Currently:		acres		
	project as proposed:	acres		
• Gain or loss (indicate + o		acres		
o. Does project site contain any sp				Yes No
endangered or threatened, or do				
p. Does the project site contain an special concern?	y species of plant or animal tha	t is listed by NYS as rare, or a	s a species of	∐Yes <b>/</b> No
q. Is the project site or adjoining a If yes, give a brief description of h				Yes No
E.3. Designated Public Resourc	es On or Near Project Site		· · ·	
a. Is the project site, or any portion Agriculture and Markets Law, If Yes, provide county plus district	Article 25-AA, Section 303 and	304?	rsuant to	∐Yes <b>∑</b> No
<ul> <li>b. Are agricultural lands consisting</li> <li><i>i</i>. If Yes: acreage(s) on project s</li> </ul>				<b>∐Yes⊠</b> No
<i>ii</i> . Source(s) of soil rating(s):				
c. Does the project site contain all Natural Landmark? If Yes:	or part of, or is it substantially	contiguous to, a registered Na	tional	Yes No
<i>i</i> . Nature of the natural landmar <i>ii</i> . Provide brief description of la				
d. Is the project site located in or d If Yes: <i>i</i> . CEA name:				Yes No
<i>ii.</i> Basis for designation:				
iii. Designating agency and date:				

e. Does the project site contain, or is it substantially contiguous to, a building, archaeological site, or district which is listed on, or has been nominated by the NYS Board of Historic Preservation for inclusion on, the State or National Register of Historic Places?	Yes 🛛 No
If Yes:	
<i>i</i> . Nature of historic/archaeological resource: Archaeological Site Historic Building or District <i>ii</i> . Name:	
iii. Brief description of attributes on which listing is based:	
f. Is the project site, or any portion of it, located in or adjacent to an area designated as sensitive for archaeological sites on the NY State Historic Preservation Office (SHPO) archaeological site inventory?	Yes No
g. Have additional archaeological or historic site(s) or resources been identified on the project site?	Yes ZN0
If Yes:	
<i>i</i> . Describe possible resource(s):	
ii. Basis for identification:	
h. Is the project site within five miles of any officially designated and publicly accessible federal, state, or local scenic or aesthetic resource?	Yes No
If Yes:	
i. Identify resource:	
<i>ii.</i> Nature of, or basis for, designation (e.g., established highway overlook, state or local park, state historic trail c etc.):	or scenic byway,
<i>iii.</i> Distance between project and resource: miles.	
i. Is the project site located within a designated river corridor under the Wild, Scenic and Recreational Rivers Program 6 NYCRR 666?	Yes No
If Yes:	
<i>i</i> . Identify the name of the river and its designation:	
ii. Is the activity consistent with development restrictions contained in 6NYCRR Part 666?	<b>Y</b> es No

### F. Additional Information

Attach any additional information which may be needed to clarify your project.

If you have identified any adverse impacts which could be associated with your proposal, please describe those impacts plus any measures which you propose to avoid or minimize them.

### G. Verification

I certify that the information provided is true to the best of my knowledge.

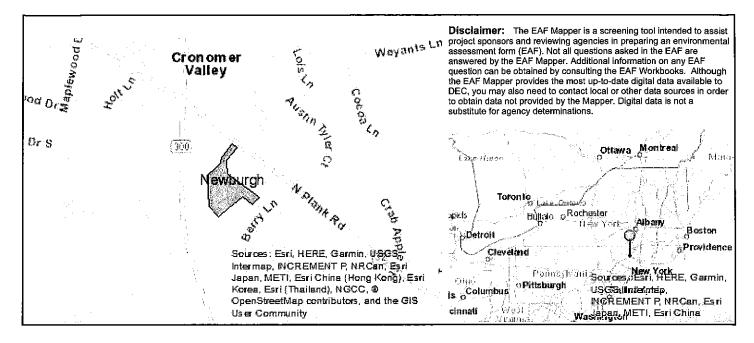
Applicant/Sponsor Name Alfred A Fusco, Jr., P.E.

Date October 5, 2018

Signature\_\_\_\_\_

Title Engineer

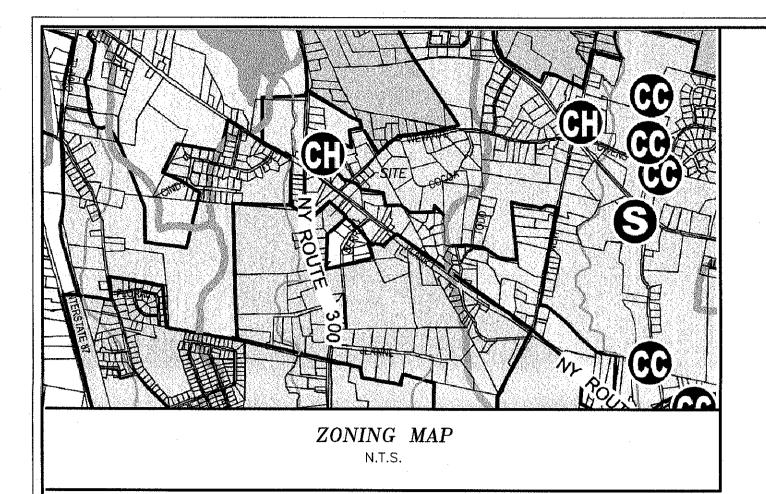
# **EAF Mapper Summary Report**



B.i.i [Coastal or Waterfront Area]	No
B.i.ii [Local Waterfront Revitalization Area]	No
C.2.b. [Special Planning District]	Digital mapping data are not available or are incomplete. Refer to EAF Workbook.
E.1.h [DEC Spills or Remediation Site - Potential Contamination History]	Digital mapping data are not available or are incomplete. Refer to EAF Workbook.
E.1.h.i [DEC Spills or Remediation Site - Listed]	Digital mapping data are not available or are incomplete. Refer to EAF Workbook.
E.1.h.i [DEC Spills or Remediation Site - Environmental Site Remediation Database]	Digital mapping data are not available or are incomplete. Refer to EAF Workbook.
E.1.h.iii [Within 2,000' of DEC Remediation Site]	Νο
E.2.g [Unique Geologic Features]	Νο
E.2.h.i [Surface Water Features]	No
E.2.h.ii [Surface Water Features]	Yes
E.2.h.iii [Surface Water Features]	Yes - Digital mapping information on local and federal wetlands and waterbodies is known to be incomplete. Refer to EAF Workbook.
E.2.h.v [Impaired Water Bodies]	Νο
E.2.i. [Floodway]	No
E.2.j. [100 Year Floodplain]	No
E.2.k. [500 Year Floodplain]	No
E.2.I. [Aquifers]	No
E.2.n. [Natural Communities]	Νο
E.2.o. [Endangered or Threatened Species]	Νο
E.2.p. [Rare Plants or Animals]	No

E.3.a. [Agricultural District]	No
E.3.c. [National Natural Landmark]	Νο
E.3.d [Critical Environmental Area]	Νο
E.3.e. [National or State Register of Historic Places or State Eligible Sites]	Digital mapping data are not available or are incomplete. Refer to EAF Workbook.
E.3.f. [Archeological Sites]	
E.3.i. [Designated River Corridor]	Νο

**.t**,



11111

BUILDING

BUILDING

BUILDING

THE OFFSETS FROM PROPERTY LINES SHOWN

ISSUING OF A NEW TITLE POLICY OR REDATING OF AN EXISTING POLICY REFERENCING THIS SURVEY WITHOUT THE BENEFIT OF AN UPDATE OF THIS SURVEY BY FUSCO ENGINEERING AND LAND SURVEYING, P.C. SHALL TERMINATE ANY LIABILITY EXPRESSED OR IMPLIED HEREON. TO: CONSORTI BROS; I HEREBY CERTIFY THAT THIS IS AN ACTUAL SURVEY COMPLETED IN THE FIELD ON JANUARY 31,

HEREON ARE NOT INTENDED TO GUIDE IN THE

ERECTION OF POLES, FENCES, RETAINING WALLS,

OR PLANTINGS AND SHOULD NOT BE USED FOR

SUCH PURPOSES.

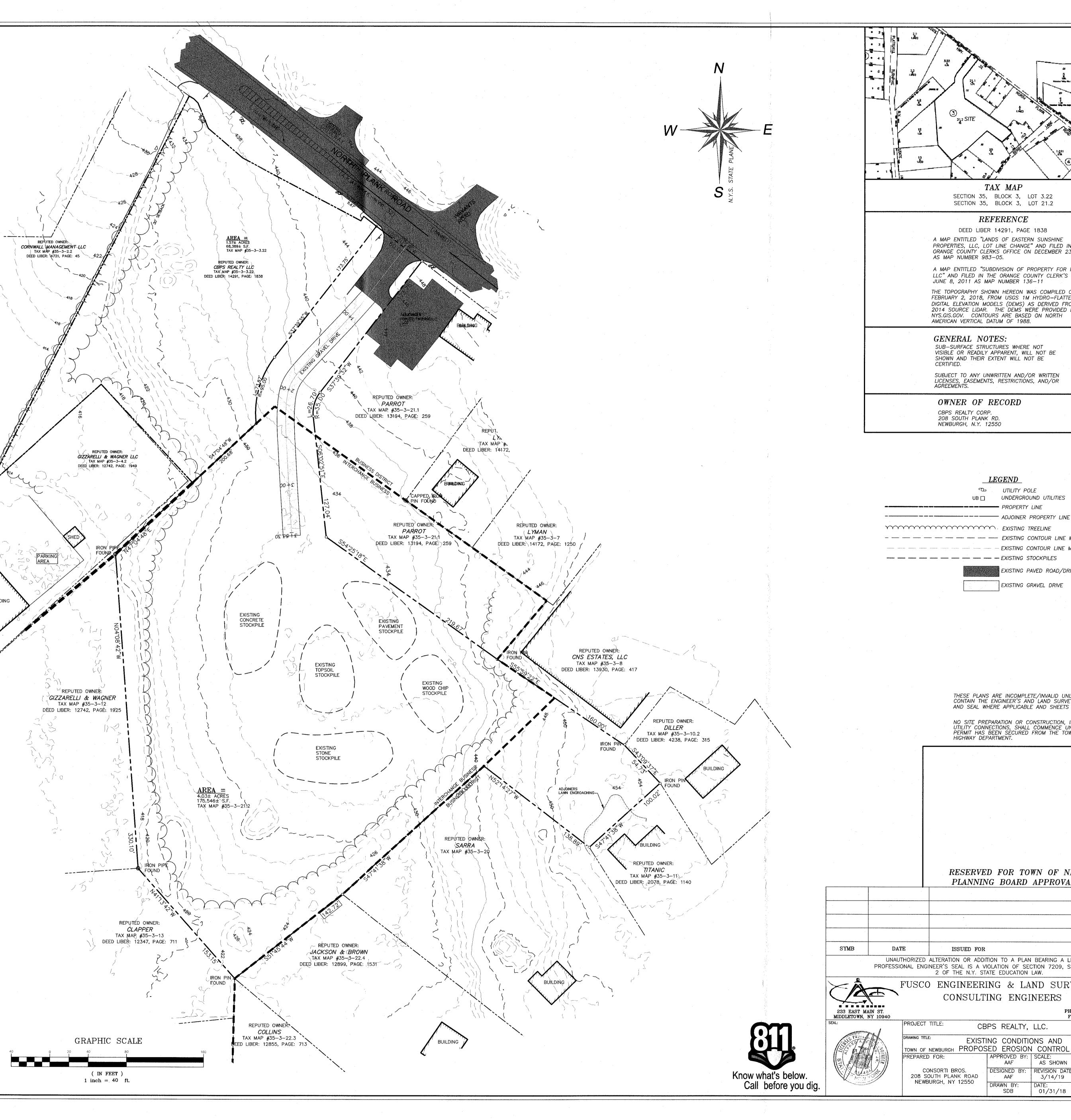
2018.

ERNEST (JOHNSON, P.L.S.


NEW YORK LICENSE, NO. 50041

BUILDING ADDITIONS, OR ANY OTHER STRUCTURES

m



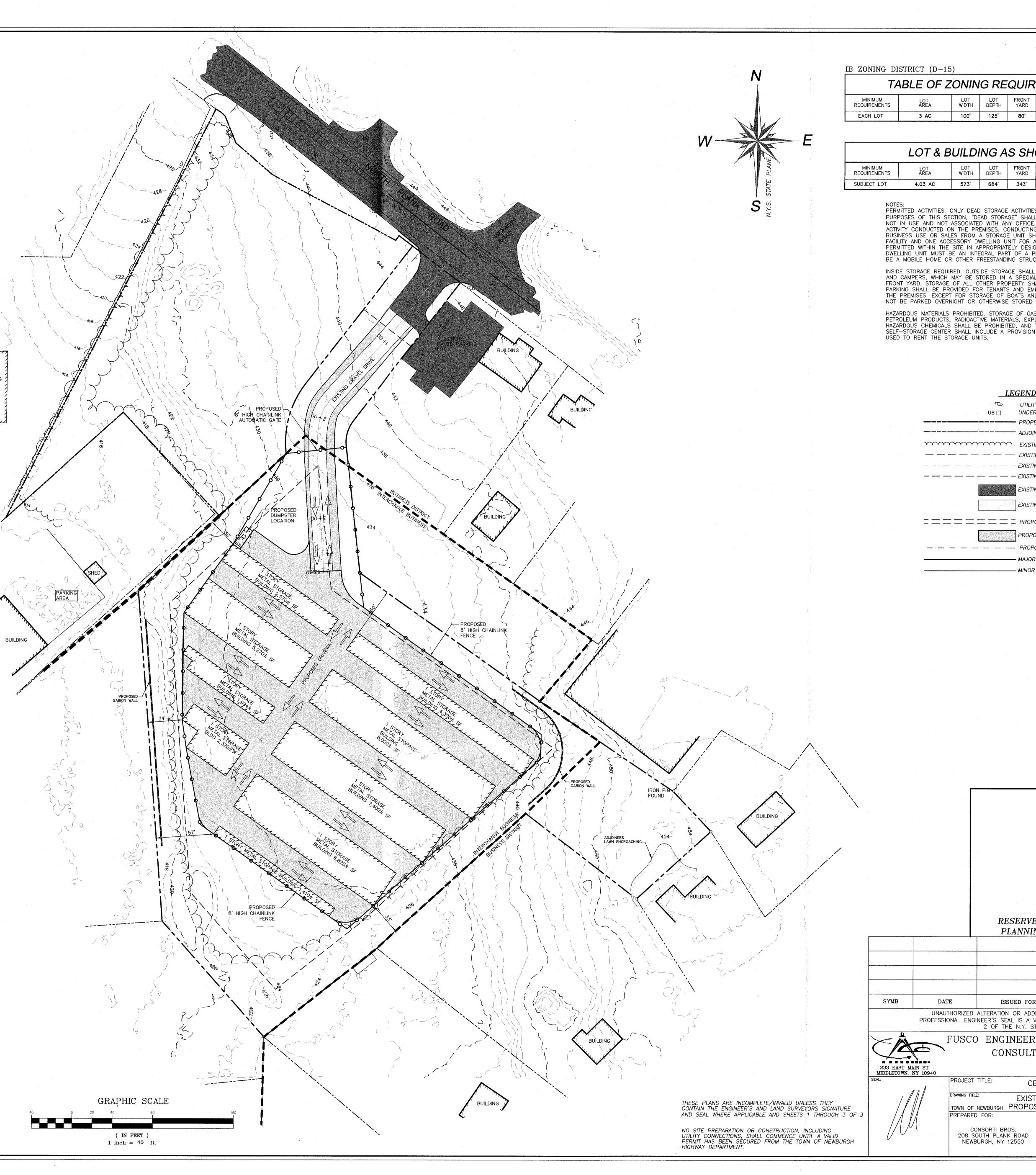
SECTION kan. Kanazar Tahu Ka Kala Ka TAX MAP SECTION 35, BLOCK 3, LOT 3.22 SECTION 35, BLOCK 3, LOT 21.2 REFERENCE DEED LIBER 14291, PAGE 1838 A MAP ENTITLED "LANDS OF EASTERN SUNSHINE PROPERTIES, LLC, LOT LINE CHANGE" AND FILED IN THE ORANGE COUNTY CLERKS OFFICE ON DECEMBER 23, 2005 A MAP ENTITLED "SUBDIVISION OF PROPERTY FOR MADDOX LLC" AND FILED IN THE ORANGE COUNTY CLERK'S ON JUNE 8, 2011 AS MAP NUMBER 136-11 THE TOPOGRAPHY SHOWN HEREON WAS COMPILED ON FEBRUARY 2, 2018, FROM USGS 1M HYDRO-FLATTENED DIGITAL ELEVATION MODELS (DEMS) AS DERIVED FROM 2014 SOURCE LIDAR. THE DEMS WERE PROVIDED BY NYS.GIS.GOV. CONTOURS ARE BASED ON NORTH AMERICAN VERTICAL DATUM OF 1988. SUB-SURFACE STRUCTURES WHERE NOT VISIBLE OR READILY APPARENT, WILL NOT BE SHOWN AND THEIR EXTENT WILL NOT BE SUBJECT TO ANY UNWRITTEN AND/OR WRITTEN LICENSES, EASEMENTS, RESTRICTIONS, AND/OR AGREEMENTS. LEGEND C UTILITY POLE UB UNDERGROUND UTILITIES - --- EXISTING CONTOUR LINE MAJOR ---- EXISTING CONTOUR LINE MINOR EXISTING PAVED ROAD/DRIVE EXISTING GRAVEL DRIVE THESE PLANS ARE INCOMPLETE/INVALID UNLESS THEY CONTAIN THE ENGINEER'S AND LAND SURVEYORS SIGNATURE AND SEAL WHERE APPLICABLE AND SHEETS 1 THROUGH 3 OF 3 NO SITE PREPARATION OR CONSTRUCTION, INCLUDING UTILITY CONNECTIONS, SHALL COMMENCE UNTIL A VALID PERMIT HAS BEEN SECURED FROM THE TOWN OF NEWBURGH HIGHWAY DEPARTMENT. RESERVED FOR TOWN OF NEWBURGH PLANNING BOARD APPROVAL STAMP UNAUTHORIZED ALTERATION OR ADDITION TO A PLAN BEARING A LICENSED PROFESSIONAL ENGINEER'S SEAL IS A VIOLATION OF SECTION 7209, SUB-DIVISION 2 OF THE N.Y. STATE EDUCATION LAW. FUSCO ENGINEERING & LAND SURVEYING, P.C. CONSULTING ENGINEERS PHONE: (845) 344-5863 FAX (845) 956-5865 CBPS REALTY, LLC. EXISTING CONDITIONS AND TOWN OF NEWBURGH PROPOSED EROSION CONTROL STATE OF NEW YORK COUNTY OF ORANGE APPROVED BY: SCALE: REFERENCE NUMBER: AAF AS SHOWN 17-448 DESIGNED BY: REVISION DATE: SHEET NUMBER: AAF 3/14/19 DRAWN BY: DATE: SDB 01/31/18 PAGE 1 OF 4



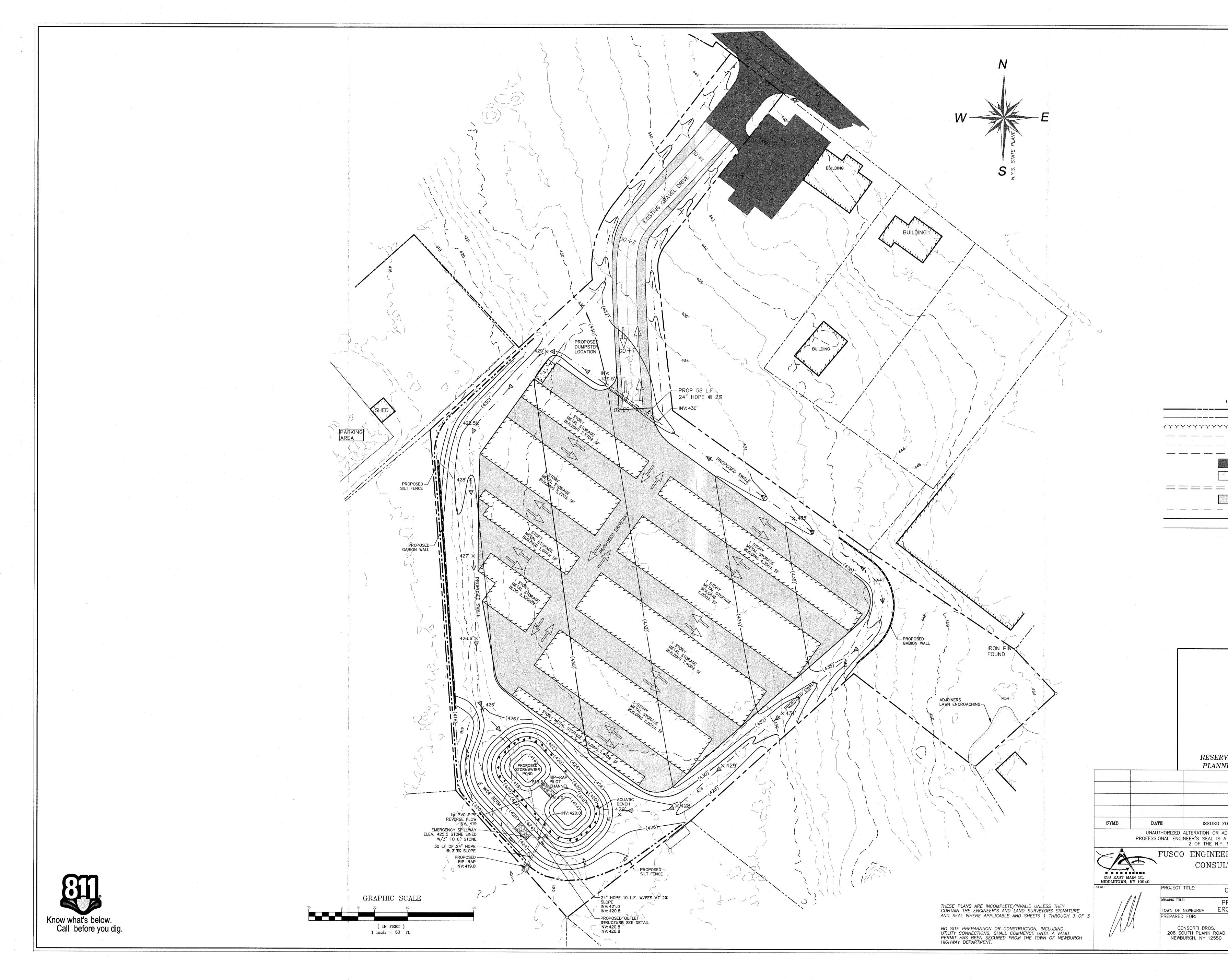
Trrin

BUILDING





						<b></b> 1
	ENTS		·····		. <u>.</u> .	
30'		S YAF	RD CO	IRFACE VERAGE 60%	BUILDI COVER/ 30%	\GE
	60	4(	,	60%	30%	
	 N/	·	· · ·			
OW			AR SU	IRFACE	BUILDI	NG
YARD 38'	• YARD 71'			VERAGE 53%	COVER/ 22%	
CTURE. BE PR L PARKI HALL BE IPLOYEES ID CAMP OUTDOC SOLINE PLOSIVES THE OP N TO TH ING TRE RGROUN ERTY LII NER PR ING TRE ING CON ING CON ING STO ING CON	D UTILITIE NE OPERTY L ELINE ITOUR LIN	EXCEPT NOT IN A BUILDING AHILE THE OR VEHIC HE SITE. R VOLATIL MMABLE DF THE T IN ANY S INE IE MAJOR E MINOR	FOR BO A REQUI G. VEHIC Y ARE CLES SH E OR LEASE	ATS RED CLE ON		
	OUR LINE					
				· · · · · · · · · · · · · · · · · · ·		
						· ·
	OR TO BOARD					
						·
ING E		APPR N BEARIN CTION 72 LAW.	SURV SURV	Z ST ENSED B-DIVI ZEYI NE: (6	SION	P. C



						·	
		,					
							-
			·				· .
						•	
							· .
		,					
	<u>GEND</u>						
یں ا		ROUND	UTILIȚIES				
· · · · ·	• PROPERT • ADJOINEI		PERTY LII	NE			
ΥΥ <u>)</u> .	EXISTING EXISTING		LINE OUR LINE	t Majo	OR		
	- EXISTING - EXISTING			MINC	)R		
	EXISTING			ORIVE			
1997. 1997. 1997.	EXISTING					ı	
	EXISTING PROPOS	ED CUL	VERT PI	ΣE	. 1		
	PROPOS PROPOSE PROPOS	ed cul Ed pavi Ed silt	VERT PII ED DRIVE T FENCE	PE TWAY			
	PROPOS PROPOSE	ED CUL ED PAVI ED SILT CONTOU	VERT PII ED DRIVE T FENCE R LINE F	PE WAY PROPO			
	PROPOS PROPOSE PROPOS MAJOR C	ED CUL ED PAVI ED SILT CONTOU	VERT PII ED DRIVE T FENCE R LINE F	PE WAY PROPO			
	PROPOS PROPOSE PROPOS MAJOR C	ED CUL ED PAVI ED SILT CONTOU	VERT PII ED DRIVE T FENCE R LINE F	PE WAY PROPO			
	PROPOS PROPOSE PROPOS MAJOR C	ED CUL ED PAVI ED SILT CONTOU	VERT PII ED DRIVE T FENCE R LINE F	PE WAY PROPO		· · · · ·	
	PROPOS PROPOSE PROPOS MAJOR C	ED CUL ED PAVI ED SILT CONTOU	VERT PII ED DRIVE T FENCE R LINE F	PE WAY PROPO			
	PROPOS PROPOSE PROPOS MAJOR C	ED CUL ED PAVI ED SILT CONTOU	VERT PII ED DRIVE T FENCE R LINE F	PE WAY PROPO			
	PROPOS PROPOSE PROPOS MAJOR C	ED CUL ED PAVI ED SILT CONTOU	VERT PII ED DRIVE T FENCE R LINE F	PE WAY PROPO			
	PROPOS PROPOSE PROPOS MAJOR C	ED CUL ED PAVI ED SILT CONTOU	VERT PII ED DRIVE T FENCE R LINE F	PE WAY PROPO			
	PROPOS PROPOSE PROPOS MAJOR C	ED CUL ED PAVI ED SILT CONTOU	VERT PII ED DRIVE T FENCE R LINE F	PE WAY PROPO			
	PROPOS PROPOSE PROPOS MAJOR C	ED CUL ED PAVI ED SILT CONTOU	VERT PII ED DRIVE T FENCE R LINE F	PE WAY PROPO			
	PROPOS PROPOSE PROPOS MAJOR C	ED CUL ED PAVI ED SILT CONTOU	VERT PII ED DRIVE T FENCE R LINE F	PE WAY PROPO			
	PROPOS PROPOSE PROPOS MAJOR C	ED CUL ED PAVI ED SILT CONTOU	VERT PII ED DRIVE T FENCE R LINE F	PE WAY PROPO			
	PROPOS PROPOSE PROPOS MAJOR C	ED CUL ED PAVI ED SILT CONTOU	VERT PII ED DRIVE T FENCE R LINE F	PE WAY PROPO			
	PROPOS PROPOSE PROPOS MAJOR C	ED CUL ED PAVI ED SILT CONTOU	VERT PII ED DRIVE T FENCE R LINE F	PE WAY PROPO			
	PROPOS PROPOSE PROPOS MAJOR C	ED CUL ED PAVI ED SILT CONTOU	VERT PII ED DRIVE T FENCE R LINE F	PE WAY PROPO			
D F	PROPOS PROPOSE PROPOS MAJOR C	ED CUL ED PAVI ED SILT CONTOUI	VERT PI ED DRIVE T FENCE R LINE F R LINE F		SED		
	PROPOSE PROPOSE MAJOR C MINOR C	ED CUL ED PAVI ED SILT CONTOUI	VERT PI ED DRIVE T FENCE R LINE F R LINE F		SED		
D F0	PROPOSE PROPOSE MAJOR C MINOR C	ED CUL ED PAVI ED SILT CONTOUI	VERT PI ED DRIVE T FENCE R LINE F R LINE F		SED		
D F	PROPOSE PROPOSE MAJOR C MINOR C	ED CUL ED PAVI ED SILT CONTOUI	VERT PI ED DRIVE T FENCE R LINE F R LINE F		SED		
	PROPOSE PROPOSE PROPOSE MAJOR C MINOR C		OF N		SED		
	PROPOSE PROPOSE MAJOR C MINOR C		OF N PROVA		SED PURC TAM	P	
	PROPOSE PROPOSE PROPOSE MAJOR C MINOR C OMINOR C	ED CUL ED PAVI ED SILT CONTOUI ONTOUI	OF N PROVA			P	·
ED FONG B	DR TO DR TO OARD	WN APP	OF N ROVA	PE WAY PROPO		P	
ED FO NG B DITION TO VIOLATIO TATE ED CING	PROPOSE PROPOSE PROPOSE MAJOR C MINOR C MINOR C O AMINOR C O A PLAN N OF SEC DUCATION & LA ENGI	WN APP	OF N PROVA			P	5863
ED FONG B ITION TO ATE ED ING ING ING BPS R OPOSE	DR TO DR TO OARD DR TO OARD	WN APP	OF N PROVA		SED URC TAM ED IVISION TNG (845) (845)	P , P , P	5863 5865
ED FONG B ITION TO IOLATIO TATE ED ING ING ING BPS R OPOSE SION TAPPRO	PROPOSE PROPOSE PROPOSE MAJOR C MINOR C MINOR C ONTRO OARD	WN APP	OF N R LINE F R LINE F R LINE F N R LINE T SUR SUR SUR SUR SUR			P , P 344-4 956-4 956-4 NEW DF OR/ E NUM	5863 5865 YORK ANGE
TION TO NG B TION TO ING ING ING ING ING ING ING ING ING ING	PROPOSE PROPOSE PROPOSE MAJOR C MINOR C MINOR C MINOR C MINOR C	WN APP	OF N R LINE F R LINE F R LINE F N R DY ROYA			P , P 344-4 956-4 956-4 NEW DF OR/ E NUN -448	5863 5865 YORK ANGE ØBER:

