

MICHAEL J. LAMOREAUX, P.E. (NY, NJ, PA, VT, VA & CT) MICHAEL W. WEEKS, P.E. (NY, NJ & PA) LYLE R. SHUTE, P.E., LEED-AP (NY, NJ, PA) PATRICK J. HINES Main Office 33 Airport Center Drive Suite 202 New Windsor, New York 12553

(845) 567-3100 fax: (845) 567-3232 e-mail: <u>mheny@mhepc.com</u>

Principal Emeritus: RICHARD D. McGOEY, P.E. (NY & PA)

TOWN OF NEWBURGH PLANNING BOARD TECHNICAL REVIEW COMMENTS

PROJECT:DOLLAR GENERAL - BALMVILLEPROJECT NO.:20-04PROJECT LOCATION:SECTION 24, BLOCK 4, LOT 1.12REVIEW DATE:8 JULY 2021MEETING DATE:15 JULY 2021PROJECT REPRESENTATIVE:BOHLER ENGINEERING/ CARYN MLODZIANOWSKI

- 1. Sanitary sewer disposal system design and details are currently outstanding.
- **2.** Plans must be revised to address the potable and fire flow line design in compliance with Town of Newburgh requirements.
- **3.** The Stormwater Management Report must be addressed as an SWPPP. An MS4 acceptance letter and coverage under the NYSDEC permit will be required. Currently the Stormwater Management Report lacks many items required to be considered a complete SWPPP.

Respectfully submitted,

McGoey, Hauser and Edsall Consulting Engineers, D.P.C.

Patrick J. Hiňes Principal PJH/dns



TOWN OF NEWBURGH APPLICATION FOR SUBDIVISION/SITE PLAN REVIEW

RETURN TO: Town of Newburgh Planning Board 308 Gardnertown Road Newburgh, New York 12550

DATE RECEIVED:

۲

...

TOWN FILE NO:_____

(Application fee returnable with this application)

1. Title of Subdivision/Site Plan (Project name): Proposed Retail Development

2. Owner of Lands to be reviewed:

Name	Margaret Filiberti, Joan Filiberti-Gottlieb, David Filiberti, Barbara Filiberti, Elaine Filiberti-Harney
Address	1 North Hill Lane
	Newburgh, NY 12550
Phone	

3. Applicant Information (If different than owner):

indicities on the one of the office of the o
HSC Balmville, LLC C/O Bohler Engineering MA, LLC
17 Computer Drive West
Albany, NY 12205
tive Caryn Mlodzianowski
(518) 538-9900
(518) 438-0900

4. Subdivision/Site Plan prepared by:

Email

Name	Bohler Engineering MA, LLC
Address	17 Computer Drive West
	Albany, NY 12205
Phone/Fax	(518) 438-9900

5. Location of lands to be reviewed: Southeast corner of US Route 9W & North Hill Lane

cmlodzianowski@bohlereng.com

6.	Zone B-Business Acreage 2.16 Acres	Fire District <u>Midd</u> School District <u>Ma</u>	
7.	Tax Map: Section 24	Block 4 Lo	t 1.12

8.	Project Description	and Pu	irpose of Re	view:	
	Number of existi	ing lots	1	Number of proposed lots <u>1</u>	
	Lot line change	N/A		~ ~	
Site plan review Proposed 1-story retail development		elopment.			
	Clearing and gra	ding _0).85+/- acre		
	Other				

PROVIDE A WRITTEN SINGLE PAGE DESCRIPTION OR NARRATIVE OF THE PROJECT

- 9. Easements or other restrictions on property: (Describe generally) <u>30' Proposed utility easement running along North Hill Lane</u>
- 10. The undersigned hereby requests approval by the Planning Board of the above identified application and scheduling for an appearance on an agenda:

Signature _	Lime	Title	CARYN MLODZIANDWSKI PROJECT MANAGER
Date: _	3/3/2020		

<u>NOTE:</u> If property abuts and has its access to a County or State Highway or road, the following information must be placed on the subdivision map or site plan: entrance location, entrance profile, sizing of pipe (minimum length of pipe to be 24 feet).

The applicant will also be required to submit an additional set of plans, narrative letter and EAF if referral to the Orange County Planning Department is required under General Municipal Law Section 239.

TOWN OF NEWBURGH PLANNING BOARD

Proposed Dollar General Retail Store

PROJECT NAME

CHECKLIST FOR MAJOR/MINOR SUBDIVISION AND/OR SITE PLAN

I. The following items shall be submitted with a COMPLETED Planning Board Application Form.

 1. X
 Environmental Assessment Form As Required

 2. X
 Proxy Statement

 3. X
 Application Fees

 4. X
 Completed Checklist (Automatic rejection of application without checklist)

II. The following checklist items shall be incorporated on the Subdivision Plat or Site Plan prior to consideration of being placed on the Planning Board Agenda. <u>Non-submittal of the checklist will result in application rejection.</u>

- 1.____ Name and address of applicant
- 2. <u>Name and address of owner (if different from applicant)</u>
- 4. <u>A</u> Tax Map Data (Section-Block-Lot)
- 5. \bigwedge Location map at a scale of 1" = 2,000 ft. or less on a tax map or USCGS map base only with property outlined
- 6. <u>X</u> Zoning table showing what is required in the particular zone and what applicant is proposing. A table is to be provided for each proposed lot
- 7. <u>Show zoning boundary if any portion of proposed site is within or adjacent</u> to a different zone
- 9. \land Scale the plan is drawn to (Max 1" = 100")
- 10. <u>North Arrow pointing generally up</u>

 11. X Surveyor,s Certification 12. Surveyor's seal and signature Survey enclosed. Final survey to be completed. 13. X Name of adjoining owners 14. Y Wetlands and 100 ft. buffer zone with an appropriate note regarding D.E.C. or A.C.O.E. requirements 15. N/A Flood plain boundaries 16. To be completed post soils testing. 16. Certified sewerage system design and placement by a Licensed Professional Engineer must be shown on plans in accordance with Local Law #1 1989 17. X Metes and bounds of all lots 18. Name and width of adjacent streets; the road boundary is to be a minimum of 25 ft. from the physical center line of the street 19. X Show existing or proposed easements (note restrictions) 20. X Right-of-way width and Rights of Access and Utility Placement 21. N/A Road profile and typical section (minimum traveled surface, excluding shoulders, is to be 18 ft. wide) 22. X Lot area (in sq. ft. for each lot less than 2 acres) 23. N/A Number of lots including residual lot 24. X Show any existing waterways 25. A note stating a road maintenance agreement is to be filed in the County Clerk's Office where applicable 26. N/A Applicable note pertaining to owners review and concurrence with plat together with owner's signature 27. Show any improvements, i.e. drainage systems, water lines, sever lines, etc. 28. N/A Show all existing houses, accessory structures, wells and septic systems on and within 200 ft. of the parcel to be subdivided 29. X Show topographical data with 2 or 5 ft. contours on initial submission 		
 13. X Name of adjoining owners 14. X Wetlands and 100 ft. buffer zone with an appropriate note regarding D.E.C. or A.C.O.E. requirements 15. N/A Flood plain boundaries 16. To be completed post soils testing. 16. To be completed post soils testing. 16. To be completed post soils testing. 17. X Metes and bounds of all lots 18. Name and width of adjacent streets; the road boundary is to be a minimum of 25 ft. from the physical center line of the street 19. X Show existing or proposed easements (note restrictions) 20. X Right-of-way width and Rights of Access and Utility Placement 21. N/A Road profile and typical section (minimum traveled surface, excluding shoulders, is to be 18 ft. wide) 22. X Lot area (in sq. ft. for each lot less than 2 acres) 23. N/A Number of lots including residual lot 24. X Show any existing waterways 25. A note stating a road maintenance agreement is to be filed in the County Clerk's Office where applicable 26. N/A Applicable note pertaining to owners review and concurrence with plat together with owner's signature 27. Show any improvements, i.e. drainage systems, water lines, sewer lines, etc. 28. N/A Show all existing houses, accessory structures, wells and septic systems on and within 200 ft. of the parcel to be subdivided 	11. <u>X</u>	_ Surveyor,s Certification
 14. X	12.X	_ Surveyor's seal and signature Survey enclosed. Final survey to be completed.
 D.E.C. or A.C.O.E. requirements 15. ^{N/A} Flood plain boundaries 16. ^{To be} completed post soils testing. 16. ^{To be} completed post soils testing. 17. X Metes and bounds of all lots 18. X Name and width of adjacent streets; the road boundary is to be a minimum of 25 ft. from the physical center line of the street 19. X Show existing or proposed easements (note restrictions) 20. X Right-of-way width and Rights of Access and Utility Placement 21. ^{N/A} Road profile and typical section (minimum traveled surface, excluding shoulders, is to be 18 ft. wide) 22. X Lot area (in sq. ft. for each lot less than 2 acres) 23. ^{N/A} Number of lots including residual lot 24. X Show any existing waterways 25. A note stating a road maintenance agreement is to be filed in the County Clerk's Office where applicable 26. ^{N/A} Applicable note pertaining to owners review and concurrence with plat together with owner's signature 27. Show any improvements, i.e. drainage systems, water lines, sewer lines, etc. 28. ^{N/A} Show all existing houses, accessory structures, wells and septic systems on and within 200 ft. of the parcel to be subdivided 		
 16. To be completed post solls testing. Certified sewerage system design and placement by a Licensed Professional Engineer must be shown on plans in accordance with Local Law #1 1989 17. Metes and bounds of all lots 18. Name and width of adjacent streets; the road boundary is to be a minimum of 25 ft. from the physical center line of the street 19. Show existing or proposed easements (note restrictions) 20. Right-of-way width and Rights of Access and Utility Placement 21. N/A Road profile and typical section (minimum traveled surface, excluding shoulders, is to be 18 ft. wide) 22. Lot area (in sq. ft. for each lot less than 2 acres) 23. N/A Number of lots including residual lot 24. Show any existing waterways 25. A note stating a road maintenance agreement is to be filed in the County Clerk's Office where applicable 26. N/A Applicable note pertaining to owners review and concurrence with plat together with owner's signature 27. Show any improvements, i.e. drainage systems, water lines, sewer lines, etc. 28. N/A Show all existing houses, accessory structures, wells and septic systems on and within 200 ft. of the parcel to be subdivided 	14. <u>X</u>	_Wetlands and 100 ft. buffer zone with an appropriate note regarding D.E.C. or A.C.O.E. requirements
Engineer must be shown on plans in accordance with Local Law #1 1989 17. X Metes and bounds of all lots 18. X Name and width of adjacent streets; the road boundary is to be a minimum of 25 ft. from the physical center line of the street 19. X Show existing or proposed easements (note restrictions) 20. X Right-of-way width and Rights of Access and Utility Placement 21. N/A Road profile and typical section (minimum traveled surface, excluding shoulders, is to be 18 ft. wide) 22. X Lot area (in sq. ft. for each lot less than 2 acres) 23. N/A Number of lots including residual lot 24. X Show any existing waterways 25. A note stating a road maintenance agreement is to be filed in the County Clerk's Office where applicable 26. N/A Applicable note pertaining to owners review and concurrence with plat together with owner's signature 27. Show any improvements, i.e. drainage systems, water lines, sewer lines, etc. 28. N/A Show all existing houses, accessory structures, wells and septic systems on and within 200 ft. of the parcel to be subdivided	15	Flood plain boundaries
 18. X Name and width of adjacent streets; the road boundary is to be a minimum of 25 ft. from the physical center line of the street 19. X Show existing or proposed easements (note restrictions) 20. X Right-of-way width and Rights of Access and Utility Placement 21. N/A Road profile and typical section (minimum traveled surface, excluding shoulders, is to be 18 ft. wide) 22. X Lot area (in sq. ft. for each lot less than 2 acres) 23. N/A Number of lots including residual lot 24. X Show any existing waterways 25. A note stating a road maintenance agreement is to be filed in the County Clerk's Office where applicable 26. N/A Applicable note pertaining to owners review and concurrence with plat together with owner's signature 27. Show any improvements, i.e. drainage systems, water lines, sewer lines, etc. 28. N/A Show all existing houses, accessory structures, wells and septic systems on and within 200 ft. of the parcel to be subdivided 	16	e completed post soils testing. Certified sewerage system design and placement by a Licensed Professional Engineer must be shown on plans in accordance with Local Law #1 1989
 19. X Show existing or proposed easements (note restrictions) 20. X Right-of-way width and Rights of Access and Utility Placement 21. N/A Road profile and typical section (minimum traveled surface, excluding shoulders, is to be 18 ft. wide) 22. X Lot area (in sq. ft. for each lot less than 2 acres) 23. N/A Number of lots including residual lot 24. X Show any existing waterways 25. A note stating a road maintenance agreement is to be filed in the County Clerk's Office where applicable 26. N/A Applicable note pertaining to owners review and concurrence with plat together with owner's signature 27. Show any improvements, i.e. drainage systems, water lines, sewer lines, etc. 28. N/A Show all existing houses, accessory structures, wells and septic systems on and within 200 ft. of the parcel to be subdivided 	17. <u>X</u>	Metes and bounds of all lots
 20. X Right-of-way width and Rights of Access and Utility Placement 21. N/A Road profile and typical section (minimum traveled surface, excluding shoulders, is to be 18 ft. wide) 22. X Lot area (in sq. ft. for each lot less than 2 acres) 23. N/A Number of lots including residual lot 24. Show any existing waterways 25. A note stating a road maintenance agreement is to be filed in the County Clerk's Office where applicable 26. N/A Applicable note pertaining to owners review and concurrence with plat together with owner's signature 27. Show any improvements, i.e. drainage systems, water lines, sewer lines, etc. 28. N/A Show all existing houses, accessory structures, wells and septic systems on and within 200 ft. of the parcel to be subdivided 	18. <u>X</u>	Name and width of adjacent streets; the road boundary is to be a minimum of 25 ft. from the physical center line of the street
 20. X Right-of-way width and Rights of Access and Utility Placement 21. N/A Road profile and typical section (minimum traveled surface, excluding shoulders, is to be 18 ft. wide) 22. X Lot area (in sq. ft. for each lot less than 2 acres) 23. N/A Number of lots including residual lot 24. Show any existing waterways 25. A note stating a road maintenance agreement is to be filed in the County Clerk's Office where applicable 26. N/A Applicable note pertaining to owners review and concurrence with plat together with owner's signature 27. Show any improvements, i.e. drainage systems, water lines, sewer lines, etc. 28. N/A Show all existing houses, accessory structures, wells and septic systems on and within 200 ft. of the parcel to be subdivided 	_{19.} X	Show existing or proposed easements (note restrictions)
 21. <u>N/A</u> Road profile and typical section (minimum traveled surface, excluding shoulders, is to be 18 ft. wide) 22. X Lot area (in sq. ft. for each lot less than 2 acres) 23. <u>N/A</u> Number of lots including residual lot 24. X Show any existing waterways 25. A note stating a road maintenance agreement is to be filed in the County Clerk's Office where applicable 26. <u>N/A</u> Applicable note pertaining to owners review and concurrence with plat together with owner's signature 27. Show any improvements, i.e. drainage systems, water lines, sewer lines, etc. 28. <u>N/A</u> Show all existing houses, accessory structures, wells and septic systems on and within 200 ft. of the parcel to be subdivided 	_{20.} X	Right-of-way width and Rights of Access and Utility Placement
 23. N/A Number of lots including residual lot 24. X Show any existing waterways 25. A note stating a road maintenance agreement is to be filed in the County Clerk's Office where applicable 26. N/A Applicable note pertaining to owners review and concurrence with plat together with owner's signature 27. Show any improvements, i.e. drainage systems, water lines, sewer lines, etc. 28. N/A Show all existing houses, accessory structures, wells and septic systems on and within 200 ft. of the parcel to be subdivided 		Road profile and typical section (minimum traveled surface, excluding
 24. X Show any existing waterways 25. A note stating a road maintenance agreement is to be filed in the County Clerk's Office where applicable 26. N/A Applicable note pertaining to owners review and concurrence with plat together with owner's signature 27. Show any improvements, i.e. drainage systems, water lines, sewer lines, etc. 28. N/A Show all existing houses, accessory structures, wells and septic systems on and within 200 ft. of the parcel to be subdivided 	_{22.} X	Lot area (in sq. ft. for each lot less than 2 acres)
 25. A note stating a road maintenance agreement is to be filed in the County Clerk's Office where applicable 26. N/A Applicable note pertaining to owners review and concurrence with plat together with owner's signature 27. Show any improvements, i.e. drainage systems, water lines, sewer lines, etc. 28. N/A Show all existing houses, accessory structures, wells and septic systems on and within 200 ft. of the parcel to be subdivided 	23. <u>N/A</u>	Number of lots including residual lot
Clerk's Office where applicable 26. N/A Applicable note pertaining to owners review and concurrence with plat together with owner's signature 27. Show any improvements, i.e. drainage systems, water lines, sewer lines, etc. 28. N/A Show all existing houses, accessory structures, wells and septic systems on and within 200 ft. of the parcel to be subdivided	_{24.} _X	Show any existing waterways
 together with owner's signature 27 Show any improvements, i.e. drainage systems, water lines, sewer lines, etc. 28 Show all existing houses, accessory structures, wells and septic systems on and within 200 ft. of the parcel to be subdivided 	25	
28 Show all existing houses, accessory structures, wells and septic systems on and within 200 ft. of the parcel to be subdivided	26. <u>N/A</u>	Applicable note pertaining to owners review and concurrence with plat together with owner's signature
and whim 200 it. of the parcer to be suburvited		
29. \times Show topographical data with 2 or 5 ft. contours on initial submission	28. <u>N/A</u>	Show all existing houses, accessory structures, wells and septic systems on and within 200 ft. of the parcel to be subdivided
	29. <u>X</u>	Show topographical data with 2 or 5 ft. contours on initial submission

 See survey

- 30.____ Indicate any reference to a previous subdivision, i.e. filed map number, date and previous lot number
- 31.<u>N/A</u> If a private road, Town Board approval of name is required, and notes on the plan that no town services will be provided and a street sign (per town specs) is to be furnished and installed
- 32. N/A Number of acres to be cleared or timber harvested
- 33.<u>N/A</u> Estimated or known cubic yards of material to be excavated and removed from the site
- 34. TBD Estimated or known cubic yards of fill required
- 35. TBD The amount of grading expected or known to be required to bring the site to readiness
- 36.<u>N/A</u> Type and amount of site preparation which falls within the 100 ft. buffer strip of wetlands or within the Critical Environmental Area. Please explain in sq. ft. or cubic yards.
- 37.<u>N/A</u> Any amount of site preparation within a 100 year floodplain or any water course on the site. Please explain in sq. ft. or cubic yards.
- 38.____List of property owners within 500 feet of all parcels to be developed (see attached statement).

The plan for the proposed subdivision or site has been prepared in accordance with this checklist.

By: BUHLER EN CONVERSIONED MA, UC

Date: 3/3/2020

This list is designed to be a guide ONLY. The Town of Newburgh Planning Board may require additional notes or revisions prior to granting approval.

Prepared (insert date): 3/3/2020

FEE ACKNOWLEDGEMENT

The town of Newburgh Municipal Code sets forth the schedule of fees for applications to the Planning Board. The signing of this application indicates your acknowledgement of responsibility for payment of these fees to the Planning Board for review of this application, including, but not limited to escrow fees for professional services (planner/consultant, engineering, legal), public hearing and site inspection. Applicant's submissions and resubmissions are not complete and will not be considered by the planning board or placed upon its agenda unless all outstanding fees have been paid. Fees incurred after the stamping of plans will remain the responsibility of the applicant prior to approval of a building permit or certificate of occupancy. Fee schedules are available from the Planning Board Secretary and are on the Town's website.

HISC BALMVILLE, LLC, C/O BOMLER ENGINEERING MA, LLC CARYN MLODZIANÓWSKI **APPLICANT'S NAME (printed)**

APPLICANTS SIGNATURE

3/3/2020

DATE

Note: if the property abuts and has access to a County or State Highway or road, the following information must be place on the subdivision map: entrance location, entrance profile, sizing of drainage pipe (minimum length of pipe to be twenty-four (24) feet).

NOTARIZED AUTHORIZATION OF OWNER

We, Mnirgaret J. Piliberti, Barbara A. Filiberti, David M. Filiberti, Joan M. Filiberti-Gontlieb, and Elaina M. Filiberti-Harney, as the sole or joint fee simple title holders of the property described as a +/-2.16 acre parcel being Tax Parcel No. 334600-24-4-1.12 located at the southeast corner of the intersection of Route 9 West and North Hill Lane in the Municipality of Newburgh, Orange County, New York, do hereby authorize Bohler Engineering, Commerce Street Partners, LLC and/or their consultants to act as our agent in seeking site plan/development plan approval, DOT approvals, and/or all regulatory approvals in connection therewith on the above referenced property. Marca of A. T. J. Lett,

U. D. O. I. by and attorney Th A Jos Lin

Margaret J. Fliiberti, by and through her Attorney-in-Faot, Barbara A. Fillberti

David M.

fran m. Filiberti - Gottlied

Joan M. Filiberti-Gottlieb

STATE OF NEW YORK

COUNTY OF ORANGE

On the 28° day of 5° day

)

NOTARY PUBLIC

11/201 My commission expires:

AXELROD ALAN J Notary Public. State of New York No. 02AX4520760 Qualified in Orange County Commission Expires November 30, 2022

2022

PLANNING BOARD DISCLAIMER STATEMENT TO APPLICANTS

The applicant is advised that the Town of Newburgh Municipal Code, which contains the Town's Zoning Law, is subject to amendment. Submission of an application to this Board does not grant the applicant any right to continued review under the Code's current standards and requirements. It is possible that the applicant will be required to meet changed standards or new Code requirements made while the application is pending.

An approval by this Board does not constitute permission, nor grant any right to connect to or use municipal services such as sewer, water or roads. It is the applicant's responsibility to apply for and obtain the Town of Newburgh and other agency approvals not within this Board's authority to grant.

The applicant hereby acknowledges, consents, and agrees to the above.

3/3/2020

DATED

HSC BALMVILLE, LLC Cho <u>BOHLER ENGINEERING</u> MA, LLC APPLICANT'S NAME (printed)

APPLICANT'S SIGNATURE

DISCLOSURE ADDENDUM STATEMENT TO APPLICATION, PETITION AND REQUEST

Mindful of the provisions of Section 809 of the General Municipal Law of the State of New York, and of the Penal provisions thereof as well, the undersigned applicant states that no State Officer, Officer or Employee of the Town of Newburgh, or Orange County, has any interest, financial or otherwise, in this application or with, or in the applicant as defined in said Statute, except the following person or persons who is or are represented to have only the following type of interest, in the nature and to the extent hereinafter indicated:

NAME, ADDRESS, RELATIONSHIP OR INTEREST (financial or otherwise)

This disclosure addendum statement is annexed to and made a part of the petition; application and request made by the undersigned applicant to the following Board or Officer of the Town of Newburgh.

TOWN BOARD PLANNING BOARD ZONING BOARD OF APPEALS ZONING ENFORCEMENT OFFICER **BUILDING INSPECTOR** OTHER

713 I 12020

DATED

INDIVIDUAL APPLICANT C BARMINIE

CORPORATE OR PARTNERSHIP APPLICANT

BY: Mamber Huymes SSN EDEKEN (Pres.) (Partner) (Vice-Pres.)

(Sec.) (Treas.)

ARCHITECTURAL REVIEW

The Town of Newburgh Planning Board had been authorized to act as the Architectural Review Board for all: site plans, projects involving ten or more dwelling units, and any construction that would affect the character of a neighborhood under Section §185-59 of the Town Code (Zoning Law).

In order to perform this task, at some point prior to final approval, the applicant shall provide the Planning Board with elevations of buildings for all sides and a written (separately or on drawings) description of the materials, colors and textures to be used in construction. Plans shall also include topographical information and any screening of portions of the buildings, either existing or proposed.

Samples of the material and colors to be used shall either be submitted to the Planning Board or brought to the meeting at which architectural review will be discussed.

ARCHITECTURAL REVIEW FORM TOWN OF NEWBURGH PLANNING BOARD

DATE: 2-20-20

NAME OF PROJECT: Dollar General Store

The applicant is to submit in writing the following items prior to signing of the site plans.

EXTERIOR FINISH (skin of the building):

Type (steel, wood, block, split block, etc.) Exterior finishes consist of Brick Panel Wainscot, Hardi Lapped Siding (painted)

COLOR OF THE EXTERIOR OF BUILDING:

Field Color to be: SW6071- Popular Gray/ Feild @ Entry Tower -SW7044 Amazing Gray

ACCENT TRIM:

 Location:
 Accent Banding. Corner Trims

 Color:
 SW7032 Warm Stone

 Type (material):
 Hardie Board/Cement Board Siding

PARAPET (all roof top mechanicals are to be screened on all four sides): See preliminary Elevations for Parapet Locations

ROOF:

Type (gabled, flat, etc.): Flat

Material (shingles, metal, tar & sand, etc.): Metal Color: Galvalume (Not Visible)

WINDOWS/SHUTTERS:

Color (also trim if different): Dark Bronze to match SW 7032
Type: Vinyl

DOORS:

1

۰.

Color: Storefront Entrance Doors

Type (if different than standard door entrée): Dark Bronze

SIGN:

Color: Tenant Signage/Yellow

Material: Box Sign by Tenant/Lexan Face

Square footage of signage of site: TBD- As Proposed 4'-6"x33'-0" or 148.5 sf

Todd F. Stewart, Architect

Please print name and title (owner, agent, builder, superintendent of job, etc.)

MJ. WA----

Signature

BOHLER//

17 Computer Drive West Albany, NY 12205 518.438.9900

70 Linden Oaks, Third Floor, Suite 15 Rochester, NY 14625 585.866.1000

March 10, 2020

via overnight delivery

Town of Newburgh Planning Board 308 Gardnertown Road Newburgh, NY 12550

Attention: John P. Ewasutyn, Chairman

Re: Site Plan Review Application Proposed Retail Store SE Corner of US Route 9W & North Hill Lane Section 24, Block 4, Lot 1.12

Dear Mr. Ewasutyn:

On behalf of our client, HSC Balmville, LLC, we are pleased to submit this application for Site Plan Review to the Town of Newburgh Planning Board. HSC Balmville, LLC is proposing to develop the 2.16-acre parcel reference above with a 9,100 square-foot Retail Store along with associated parking, landscaping, access, site lighting, utilities and stormwater management.

Project Narrative

The site is located at the southeastern corner of North Hill Lane and US Route 9W and is currently undeveloped. Currently the site has a wooded area near the intersection of North Hill Lane and US Route 9W, surrounded on three sides by on-site Federal Wetlands. The south and eastern boundaries of the property have wooded buffers between the subject property and the neighboring properties.

The proposed development of the 9,100 square-foot Dollar General Retail Store will disturb less than 1 acre of land on the site. Most of the site will remain undisturbed as these areas are primarily Federal Wetland areas along with the wooded buffer between the subject and neighboring properties.

Access to the store will be along North Hill Lane and consists of one 30-foot wide driveway which is suitable for store circulation and deliveries. 30 parking spaces are proposed to serve the store. 62 parking spaces are required by Code, however, there is not a need for this many parking spaces and it is therefore a benefit to have additional greenspace, rather than the pavement for the additional parking spaces that are not warranted for this proposed use. We kindly request that the Planning Board consider making a positive recommendation to the Zoning Board of Appeals for the granting of an area variance.

The store will be provided with electric service from existing overhead wires and poles that run along North Hill Lane. Water and natural gas run along the east side of US Route 9W and are intended to be tied into for this project. The site will utilize underground detention to manage stormwater from the proposed development and will include an on-site septic system for wastewater.

BOHLER //

Town of Newburgh Planning Board 308 Gardnertown Road Newburgh, NY 12550

March 10, 2020 Page 2 of 2

Please find the following attached for your review and Planning Board distribution:

- Fourteen (14) of this Letter / Project Narrative.
- Fourteen (14) copies of the Town of Newburgh Application for Subdivision/Site Plan Review to the Planning Board.
- Fourteen (14) copies of the Full Environmental Assessment Form; Part 1.
- Fourteen (14) copies of the Site Plan, dated 11/26/19, last revised 3/4/20, prepared by this office.
- Fourteen (14) copies of the Survey entitled "ALTA/NSPS Land Title Survey Route 9W & North Hill Lane", dated 5/9/2019, prepared by Control Point Associates Inc. PC.
- Fourteen (14) copies of Preliminary Design Elevations, dated 2/29/19, prepared by Adams Stewart Architects, LLC.
- One (1) check in the amount of \$ 3,775.00 for the Commercial Site Plan Review fee.
- One (1) check in the amount of \$ 2,000.00 for the Long Environmental Assessment Form fee.
- One (1) check in the amount of \$ 2,820.00 for the State Environmental Quality Review Act fee.
- One (1) check in the amount of \$ 150.00 for the Public Hearing fee.

We look forward to meeting with the Planning Board to begin review of this project at the earliest available Planning Board meeting. Should you have any questions or require any additional information, please do not hesitate to contact our office at (518) 438-9900.

Sincerely,

BOHLER ENGINEERING MA, LLC

Caryn Mlodzianowski

cc: HSC Balmville, LLC Patrick J. Hines, McGoey, Hauser & Edsall Consulting Engineers, D.P.C. Kenneth W. Wersted, Creighton Manning Engineering, LLP Karen Arent Landscape Architect

Full Environmental Assessment Form Part 1 - Project and Setting

Instructions for Completing Part 1

Part 1 is to be completed by the applicant or project sponsor. Responses become part of the application for approval or funding, are subject to public review, and may be subject to further verification.

Complete Part 1 based on information currently available. If additional research or investigation would be needed to fully respond to any item, please answer as thoroughly as possible based on current information; indicate whether missing information does not exist, or is not reasonably available to the sponsor; and, when possible, generally describe work or studies which would be necessary to update or fully develop that information.

Applicants/sponsors must complete all items in Sections A & B. In Sections C, D & E, most items contain an initial question that must be answered either "Yes" or "No". If the answer to the initial question is "Yes", complete the sub-questions that follow. If the answer to the initial question is "No", proceed to the next question. Section F allows the project sponsor to identify and attach any additional information. Section G requires the name and signature of the applicant or project sponsor to verify that the information contained in Part 1 is accurate and complete.

A. Project and Applicant/Sponsor Information.

Name of Action or Project:				
Proposed Retail Store				
Project Location (describe, and attach a general location map):				
Southeast Corner of US Route 9W & North Hill Lane				
Brief Description of Proposed Action (include purpose or need):				
A 9,100+/- square-foot retail store is proposed on a 2.2+/- acre parcel located at the southea Newburgh. Associated parking, landscaping, access, site lighting, utilities, etc., are proposed	st corner of US Route 9W and North d as part of this project.	n Hill Lane in the Town of		
Name of Applicant/Sponsor:	Telephone: 518-438-9900			
HSC Balmville, LLC, c/o Bohler Engineering MA, LLC	E-Mail: cmlodzianowski@bohlereng.com			
Address: 17 Computer Drive West				
City/PO: Albany	State: NY	Zip Code: 12205		
Project Contact (if not same as sponsor; give name and title/role):	Telephone: 518-438-9900	· · · · · · · · · · · · · · · · · · ·		
Bohler Engineering - Caryn Mlodzianowski E-Mail: cmlodzianowski@bohlereng.com				
Address:	1			
17 Computer Drive West				
City/PO:	State:	Zip Code:		
Albany	NY	12205		
roperty Owner (if not same as sponsor): Telephone:				
Margaret Filiberti, Joan Filiberti-Gottlieb, David Filiberti, Barbara Filiberti, Elaine Filiberti-Harney E-Mail:				
Address:	L			
1 North Hill Lane				
City/PO: Newburgh	State: NY	Zip Code: 12550		

. Government Approvals

۰,

Government	t Entity	If Yes: Identify Agency and Approval(s) Required	1	tion Date projected)
a. City Counsel, Town Bo or Village Board of Tru				
b. City, Town or Village Planning Board or Com	⊠ Yes⊡No mission	Town of Newburgh Planning Board Town of Newburgh Building Department	March 2020	
c. City, Town or Village Zoning Board o	IZYes⊡No f Appeals	Town Zoning Board of Appeals	April 2020	
d. Other local agencies	Yes No			<u>.</u>
e. County agencies	∏ Yes⊡No	Orange County Planning Board Orange County Health Department	April 2020 - Projected	
Regional agencies	Yes No			
g. State agencies	V Yes No	NYSDEC, NYSDOT	April 2020 - Projected	
n. Federal agencies	V Yes No	Army Corps of Engineers	April 2020 - Projected	
 Coastal Resources. <i>i</i>. Is the project site with 	hin a Coastal Area, c	or the waterfront area of a Designated Inland W	aterway?	Z Yes No
<i>ii.</i> Is the project site loca <i>iii.</i> Is the project site with	ated in a community iin a Coastal Erosion	with an approved Local Waterfront Revitalizat h Hazard Area?	ion Program?	□ Yes ZN □ Yes ZN

C. Planning and Zoning

C.1. Planning and zoning actions.	
 Will administrative or legislative adoption, or amendment of a plan, local law, ordinance, rule or regulation be the only approval(s) which must be granted to enable the proposed action to proceed? If Yes, complete sections C, F and G. If No, proceed to question C.2 and complete all remaining sections and questions in Part 1 	Yes No
C.2. Adopted land use plans.	
a. Do any municipally- adopted (city, town, village or county) comprehensive land use plan(s) include the site where the proposed action would be located?	ZYes⊡No
If Yes, does the comprehensive plan include specific recommendations for the site where the proposed action would be located?	☑Yes□No
 b. Is the site of the proposed action within any local or regional special planning district (for example: Greenway; Brownfield Opportunity Area (BOA); designated State or Federal heritage area; watershed management plan; or other?) If Yes, identify the plan(s): 	∐Yes [Z]No
 c. Is the proposed action located wholly or partially within an area listed in an adopted municipal open space plan, or an adopted municipal farmland protection plan? If Yes, identify the plan(s): 	□Yes ZNo

oning	·····
 a. Is the site of the proposed action located in a municipality with an adopted zoning law or ordinance. If Yes, what is the zoning classification(s) including any applicable overlay district? <u>B- Business Zone and LHI (Light, Heavy, and Recreational Equipment sales/ services/ repair)Overlay District</u> 	Ø Yes∏No
b. Is the use permitted or allowed by a special or conditional use permit?	V Yes No
 c. Is a zoning change requested as part of the proposed action? If Yes, <i>i</i>. What is the proposed new zoning for the site? 	Yes Z No
C.4. Existing community services.	
a. In what school district is the project site located? Marlboro	
b. What police or other public protection forces serve the project site? Town of Newburgh Police Department.	······
c. Which fire protection and emergency medical services serve the project site? Middle Hope Fire Department	
d. What parks serve the project site? None known.	

D. Project Details

D.1. Proposed and Potential Development		
a. What is the general nature of the proposed action (e.g., residential, inducomponents)? Commercial and residential	strial, commercial, recreational; if mixed	l, include all
b. a. Total acreage of the site of the proposed action?	2.16 +/- acres	
b. Total acreage to be physically disturbed?	0.90 +/- acres	
c. Total acreage (project site and any contiguous properties) owned		
or controlled by the applicant or project sponsor?	2.16+/- acres	
 c. Is the proposed action an expansion of an existing project or use? i. If Yes, what is the approximate percentage of the proposed expansion square feet)? % Units: 	and identify the units (e.g., acres, miles	Yes No housing units,
d. Is the proposed action a subdivision, or does it include a subdivision?	a the second	□Yes Z No
If Yes, <i>i</i> . Purpose or type of subdivision? (e.g., residential, industrial, commercia	al; if mixed, specify types)	
ii. Is a cluster/conservation layout proposed?	······································	□Yes □No
iii. Number of lots proposed?		
iv. Minimum and maximum proposed lot sizes? Minimum	Maximum	
e. Will the proposed action be constructed in multiple phases?		□Yes Z No
i. If No, anticipated period of construction:	<u>3+/-</u> months	:
ii. If Yes:		
Total number of phases anticipated		
Anticipated commencement date of phase 1 (including demolition	· · · · · · · · · · · · · · · · · · ·	
• Anticipated completion date of final phase	monthyear	
 Generally describe connections or relationships among phases, ind determine timing or duration of future phases: 	cluding any contingencies where progres	s of one phase may

	ect include new res				Yes No
es, show nur	mbers of units prop				
ľ	One Family	<u>Two Family</u>	Three Family	Multiple Family (four or more)	
Initial Phase	<u> </u>				
At completion of all phases					
			<u></u>		
If Yes,			ial construction (inclu	iding expansions)?	Z Yes⊡No
<i>i.</i> Total number	er of structures	1			
iii. Approximate	e extent of building	proposed structure: g space to be heated	<u>30'+/-</u> height;	<u>130'+/-</u> width; and <u>70' +/-</u> length <u>9,100 +/-</u> square feet	
h. Does the prope liquids, such a	osed action include as creation of a way	e construction or oth	her activities that will pond lake waste k	l result in the impoundment of any agoon or other storage?	Yes No
If Yes,		w. pappels	, poind, miles, made in	goon of other storage.	
	e impoundment:				
		incipal source of the	_	Ground water Surface water strea	ims Other specify:
iii. If other than v	water, identify the	type of impounded/	contained liquids and	1 their source.	
iv. Approximate	size of the propos	ed impoundment.	Volume:	million gallons; surface area:	acres
v. Dimensions o	of the proposed dan	m or impounding str	ructure:	height: length	
vi. Construction	method/materials	for the proposed da	m or impounding str	ucture (e.g., earth fill, rock, wood, con	(crete):
D.2. Project Op	erations				
		any exception mi	ining or dredging dr	uring construction, operations, or both	
(Not including	general site prepar	ration, grading or in	etallation of utilities	or foundations where all excavated	? [Yes][No
materials will re	emain onsite)		Mundanyn va munder -	or roundations where an execution	
If Yes:	r				
		vation or dredging?			
				be removed from the site?	
 Volume Over wh 	(specify tons or cu at duration of time	ibic yards):			
iii Describe natur	at duration of mile	ing of materials to b	a everywated or dredge	ed, and plans to use, manage or dispos	feliana
	V alla Viniavezzara		CAUAVAILU DI ULUB	ed, and plans to use, manage or dispos	e of them.
iv. Will there be	onsite dewatering	or processing of exc	cavated materials?		Yes No
If yes, describ					
	tal area to be dredg			acres	
vi. What is the ma	aximum area to be	worked at any one		acres	
vii. What would be	e the maximum de	pth of excavation of		feet	
	vation require blast	-, ,			∐Yes No
r. Summarize sne	e reclamation goals	; and plan:			
<u> </u>					
. Would the proper into any existin	osed action cause of wetland, waterb	or result in alteration ody, shoreline, beac	n of, increase or decr	rease in size of, or encroachment	Yes No
f Yes:			-		
i. Identify the we	etland or waterbod	y which would be a	ffected (by name, we	ater index number, wetland map numb	er or geographic
description): E	ederal wetland as sh	own on Survey Map		-	

,

.

ribe how the proposed action would affect that waterbody or wetland, e.g. excavation, fill, placement of structures, or interation of channels, banks and shorelines. Indicate extent of activities, alterations and additions in square feet or acres: Less than 0.10-acre of Federal Wetlands will be filled.

iii. Will the proposed action cause or result in disturbance to bottom sediments? If Yes, describe:	□Yes ZNo
<i>iv.</i> Will the proposed action cause or result in the destruction or removal of aquatic vegetation? If Yes:	☐ Yes ZNo
 acres of aquatic vegetation proposed to be removed: 	
 expected acreage of aquatic vegetation remaining after project completion: 	
purpose of proposed removal (e.g. beach clearing, invasive species control, boat access):	
proposed method of plant removal:	
 if chemical/herbicide treatment will be used, specify product(s): 	
v. Describe any proposed reclamation/mitigation following disturbance:	
c. Will the proposed action use, or create a new demand for water? If Yes:	Yes No
<i>i</i> . Total anticipated water usage/demand per day:	
<i>ii.</i> Will the proposed action obtain water from an existing public water supply? If Yes:	ℤ Yes □ No
Name of district or service area: Town of Newburgh Water District	
Does the existing public water supply have capacity to serve the proposal?	Yes No
 Is the project site in the existing district? 	☑ Yes ☑ No
• Is expansion of the district needed?	Yes Z No
• Do existing lines serve the project site?	Yes No
iii. Will line extension within an existing district be necessary to supply the project? If Yes:	Yes ZNo
Describe extensions or capacity expansions proposed to serve this project:	
Source(s) of supply for the district:	
<i>iv.</i> Is a new water supply district or service area proposed to be formed to serve the project site? If, Yes:	Yes VNo
Applicant/sponsor for new district:	
Date application submitted or anticipated:	
Proposed source(s) of supply for new district:	
v. If a public water supply will not be used, describe plans to provide water supply for the project:	
vi. If water supply will be from wells (public or private), what is the maximum pumping capacity:g	gallons/minute.
d. Will the proposed action generate liquid wastes? If Yes:	Yes No
i. Total anticipated liquid waste generation per day: 100 +/- gallons/day	
ii. Nature of liquid wastes to be generated (e.g., sanitary wastewater, industrial; if combination, describe all approximate volumes or proportions of each):	components and
Sanitary wastewater	
*** ******* * * * * * * * * * * * * *	
iii. Will the proposed action use any existing public wastewater treatment facilities? If Yes:	Yes ZNo
Name of wastewater treatment plant to be used:	
Name of district:	
Does the existing wastewater treatment plant have capacity to serve the project?	Yes No
• Is the project site in the existing district?	\Box Yes \Box No
• Is expansion of the district needed?	□ Yes □ No

 Do existing sewer lines serve the project site? Will a line extension within an existing district be necessary to serve the project? 	∐Yes ZNo ∐Yes ZNo
 If Yes: Describe extensions or capacity expansions proposed to serve this project:	
v. Will a new wastewater (sewage) treatment district be formed to serve the project site?	Yes No
 If Yes: Applicant/sponsor for new district: 	
Date application submitted or anticipated:	
What is the receiving water for the wastewater discharge?	
If public facilities will not be used, describe plans to provide wastewater treatment for the project, including spe receiving water (name and classification if surface discharge or describe subsurface disposal plans): On-site septic system	cifying proposed
i. Describe any plans or designs to capture, recycle or reuse liquid waste:	
N/A	
Will the proposed action disturb more than one acre and create stormwater runoff, either from new point sources (i.e. ditches, pipes, swales, curbs, gutters or other concentrated flows of stormwater) or non-point source (i.e. sheet flow) during construction or post construction? f Yes:	∐Yes Z No
i. How much impervious surface will the project create in relation to total size of project parcel? Square feet or0.66 acres (impervious surface)	
Square feet or 2.16 acres (parcel size)	
. Describe types of new point sources. Cuiven, outlet control structure	
Where will the stormwater runoff be directed (i.e. on-site stormwater management facility/structures, adjacent p groundwater, on-site surface water or off-site surface waters)? On-site underground stormwater management facility.	properties,
If to surface waters, identify receiving water bodies or wetlands: unnamed, federal wetlands	
• Will stormwater runoff flow to adjacent properties? Does the proposed plan minimize impervious surfaces, use pervious materials or collect and re-use stormwater?	□Yes [No [Yes]No
Does the proposed action include, or will it use on-site, one or more sources of air emissions, including fuel combustion, waste incineration, or other processes or operations?	Yes No
Yes, identify: . Mobile sources during project operations (e.g., heavy equipment, fleet or delivery vehicles)	
Stationary sources during construction (e.g., power generation, structural heating, batch plant, crushers)	
Stationary sources during operations (e.g., process emissions, large boilers, electric generation)	
Will any air emission sources named in D.2.f (above), require a NY State Air Registration, Air Facility Permit, or Federal Clean Air Act Title IV or Title V Permit? Yes:	Yes No
s the project site located in an Air quality non-attainment area? (Area routinely or periodically fails to meet ambient air quality standards for all or some parts of the year)	□Yes□No
n addition to emissions as calculated in the application, the project will generate:	
 Tons/year (short tons) of Carbon Dioxide (CO₂) Tons/year (short tons) of Nitrous Oxide (N₂O) 	
Tons/year (short tons) of Perfluorocarbons (PFCs)	
 Tons/year (short tons) of Sulfur Hexafluoride (SF₆) 	
 Tons/year (short tons) of Carbon Dioxide equivalent of Hydroflourocarbons (HFCs) 	
 Tons/year (short tons) of Hazardous Air Pollutants (HAPs) 	

fls, composting facil	(in lities)?	cluding, but not limited to, sewage treated	atment plants,	Yes No
, fes:				
i. Estimate methane generat	tion in tons/year (metric):			
<i>ii.</i> Describe any methane can electricity, flaring):	pture, control or elimination	n measures included in project design (e.g., combustion to	generate heat or
i. Will the proposed action re	esult in the release of air pol	lutants from open-air operations or pro	cesses, such as	Yes No
quarry or landfill operation	ns?	., diesel exhaust, rock particulates/dust		
j. Will the proposed action re new demand for transporta	sult in a substantial increase tion facilities or services?	e in traffic above present levels or gene	rate substantial	Yes No
If Yes: <i>i</i> . When is the peak traffic e	expected (Check all that app	oly): Morning Evening truck trips/day and type (e.g., semi trai	Weekend	:s):
 iii. Parking spaces: Exist iv. Does the proposed action v. If the proposed action indication 	include any shared use parl	Proposed Net increa king? existing roads, creation of new roads or		
vii Will the proposed action i	include access to public tran	es available within ½ mile of the propo sportation or accommodations for use	sed site? of hybrid, electric	Yes No
or other alternative fueled				
	include plans for pedestrian	or bicycle accommodations for conne		Yes No
 viii. Will the proposed action pedestrian or bicycle rout k. Will the proposed action (for for energy? 	include plans for pedestrian tes?		ctions to existing	
 viii. Will the proposed action pedestrian or bicycle rout k. Will the proposed action (for for energy? If Yes: Estimate annual electricity 	include plans for pedestrian tes? or commercial or industrial p demand during operation of posed (anticipated to be 400+/-	or bicycle accommodations for conne- projects only) generate new or addition f the proposed action:	ctions to existing nal demand	∐Yes∑No ∑Yes∏No
 viii. Will the proposed action pedestrian or bicycle rout k. Will the proposed action (for for energy? If Yes: Estimate annual electricity Small electric service is pro Anticipated sources/supplied other): 	include plans for pedestrian tes? or commercial or industrial j demand during operation or oposed (anticipated to be 400+/- ers of electricity for the proj	or bicycle accommodations for conne- projects only) generate new or additior f the proposed action:	ctions to existing nal demand	∐Yes∑No ∑Yes∏No
 viii. Will the proposed action pedestrian or bicycle rout k. Will the proposed action (for for energy? If Yes: Estimate annual electricity Small electric service is pro ii. Anticipated sources/supplied other): Local utility / overhead pow 	include plans for pedestrian tes? or commercial or industrial j demand during operation or oposed (anticipated to be 400+/- ers of electricity for the proj rer at street.	or bicycle accommodations for conne- projects only) generate new or addition f the proposed action: - amps) ject (e.g., on-site combustion, on-site re	ctions to existing nal demand	∐Yes∑No ∑Yes∏No
 viii. Will the proposed action pedestrian or bicycle rout k. Will the proposed action (for for energy? If Yes: Estimate annual electricity Small electric service is produced in the proposed action results of the proposed action results. Local utility / overhead poweria. Will the proposed action results. Hours of operation. Answeria. 	include plans for pedestrian tes? or commercial or industrial p demand during operation of posed (anticipated to be 400+/- ers of electricity for the proj ver at street. equire a new, or an upgrade,	or bicycle accommodations for conne- projects only) generate new or addition f the proposed action: - amps) ject (e.g., on-site combustion, on-site re	ctions to existing nal demand	∐Yes∑No ∑Yes∏No ocal utility, or
 viii. Will the proposed action pedestrian or bicycle rout k. Will the proposed action (for for energy? If Yes: Estimate annual electricity Small electric service is protioner): Local utility / overhead pow Will the proposed action re Hours of operation. Answer During Construction: 	include plans for pedestrian tes? or commercial or industrial p demand during operation of posed (anticipated to be 400+/- ers of electricity for the proj ver at street. equire a new, or an upgrade,	or bicycle accommodations for conne- projects only) generate new or addition f the proposed action: - amps) ject (e.g., on-site combustion, on-site re	ctions to existing nal demand	∐Yes∑No ∑Yes∏No ocal utility, or
 viii. Will the proposed action pedestrian or bicycle rout k. Will the proposed action (for for energy? If Yes: Estimate annual electricity Small electric service is prodiced in the proposed action other): Local utility / overhead powerit. Will the proposed action. Answerit. During Construction: Monday - Friday: 	include plans for pedestrian tes? or commercial or industrial p demand during operation or posed (anticipated to be 400+/- ers of electricity for the proj rer at street. equire a new, or an upgrade, all items which apply. As allowed by Code	a or bicycle accommodations for conner projects only) generate new or addition f the proposed action: _amps) ject (e.g., on-site combustion, on-site re- to an existing substation? <i>ii.</i> During Operations: Monday - Friday:	ctions to existing nal demand	Yes No
 viii. Will the proposed action pedestrian or bicycle rout pedestrian or bicycle rout k. Will the proposed action (for for energy? If Yes: i. Estimate annual electricity <u>Small electric service is prodiment</u> ii. Anticipated sources/suppling other): Local utility / overhead power iii. Will the proposed action reference of the proposed action reference of	include plans for pedestrian tes? or commercial or industrial p demand during operation or poosed (anticipated to be 400+/- ers of electricity for the proj ver at street. equire a new, or an upgrade, all items which apply. As allowed by Code As allowed by Code	a or bicycle accommodations for conne- projects only) generate new or addition f the proposed action:	ctions to existing nal demand enewable, via grid/li 7am-10pm anticipat 7am-10pm anticipat	☐Yes∑No ØYes☐No ocal utility, or ☐YesØNo ed ed
 viii. Will the proposed action pedestrian or bicycle rout k. Will the proposed action (for for energy? If Yes: Estimate annual electricity Small electric service is protioner. Local utility / overhead power. Will the proposed action ree. Hours of operation. Answer. Monday - Friday: 	include plans for pedestrian tes? or commercial or industrial p demand during operation or posed (anticipated to be 400+/- ers of electricity for the proj rer at street. equire a new, or an upgrade, all items which apply. As allowed by Code	a or bicycle accommodations for conner projects only) generate new or addition f the proposed action: _amps) ject (e.g., on-site combustion, on-site re- to an existing substation? <i>ii.</i> During Operations: Monday - Friday:	ctions to existing nal demand enewable, via grid/li 7am-10pm anticipat	☐Yes∑No ØYes☐No ocal utility, or ☐Yes☑No ed ed ed

he proposed action produce noise that will exceed existing ambient noise levels during construction, reration, or both?	Z Yes □No
af yes:	
<i>i.</i> Provide details including sources, time of day and duration:	
During construction typical building sounds are anticipated to include a buil dozer, circular saw, hammers, etc.	
ii. Will the proposed action remove existing natural barriers that could act as a noise barrier or screen?	Yes ZNo
Describe:	
	<u>.</u>
n. Will the proposed action have outdoor lighting?	
If yes:	Yes No
i. Describe source(s), location(s), height of fixture(s), direction/aim, and proximity to nearest occupied structures:	
On-site light poles and building wall light packs will light the site. The light poles will be downward facing/full cut-off.	<u> </u>
 Will proposed action remove existing natural barriers that could act as a light barrier or screen? Describe:	Yes ZNo
o. Does the proposed action have the potential to produce odors for more than one hour per day?	Yes Z No
If Yes, describe possible sources, potential frequency and duration of odor emissions, and proximity to nearest occupied structures:	
 p. Will the proposed action include any bulk storage of petroleum (combined capacity of over 1,100 gallons) or chemical products 185 gallons in above ground storage or any amount in underground storage? If Yes: Product(s) to be stored 	Yes ZNo
<i>ii.</i> Volume(s) per unit time (e.g., month, year) <i>iii.</i> Generally, describe the proposed storage facilities:	
 q. Will the proposed action (commercial, industrial and recreational projects only) use pesticides (i.e., herbicides, insecticides) during construction or operation? If Yes: 	Yes ZNo
<i>i</i> . Describe proposed treatment(s):	
ii. Will the proposed action use Integrated Pest Management Practices?	☐ Yes ☐No
r. Will the proposed action (commercial or industrial projects only) involve or require the management or disposal of solid waste (excluding hazardous materials)?	
<i>i</i> . Describe any solid waste(s) to be generated during construction or operation of the facility:	
Operation : <u>Typical</u> tons per <u>Week</u> (unit of time) ii. Describe any proposals for on-site minimization, recycling or reuse of materials to avoid disposal as solid waster	
Construction:	
Operation: <u>Card board recycling is proposed.</u>	
ii. Proposed disposal methods/facilities for solid waste generated on-site:	
Construction: Local waste service provider.	
Operation: Local waste service provider.	

e proposed action include construction or mo	dification of a solid waste	management facility?	🗌 Yes 💋 No
Type of management or handling of waste propose other disposal activities):	d for the site (e.g., recyclir	ng or transfer station, composti	ng, landfill, or
ii. Anticipated rate of disposal/processing:			
Tons/month, if transfer or other non	-combustion/thermal treat	ment, or	
 Tons/hour, if combustion or thermal 	treatment	, - -	
iii. If landfill, anticipated site life:			
Will the proposed action at the site involve the comm- waste? Yes:			
<i>i</i> . Name(s) of all hazardous wastes or constituents to b	e generated, handled or ma	anaged at facility:	
ii. Generally describe processes or activities involving	hazardous wastes or const	tuents:	······································
			······································
iii. Specify amount to be handled or generated	ons/month	·····	
v. Describe any proposals for on-site minimization, red	ous/monur voling or reuse of hazardo	uns constituents	
v. Will any hazardous wastes be disposed at an existing Yes: provide name and location of facility:	g offsite hazardous waste f	acility?	Yes No
Tes: provide name and location of facility.			,
No: describe proposed management of any hazardous	wastes which will not be s	ent to a hazardous waste facili	tv:
			·
		<u> </u>	
Site and Setting of Proposed Action			· · · · · · · · · · · · · · · · · · ·
.1. Land uses on and surrounding the project site			
Existing land uses.			
i. Check all uses that occur on, adjoining and near the	project site.		
Urban 🔲 Industrial 💋 Commercial 💋 Resid	ential (suburban) 🛛 Ri	ural (non-farm)	
Forest 🔲 Agriculture 🗌 Aquatic 👘 Other	(specify):		
If mix of uses, generally describe:		<u> </u>	
	· · · · · · · · · · · · · · · · · · ·		
		······································	
and uses and covertypes on the project site.			
Land use or	Current	Acreage After	Change
Covertype	Acreage	Project Completion	(Acres +/-)
Roads, buildings, and other paved or impervious			
surfaces	0.0	0.66 +/-	+0.66 +/-

1.04 +/-

0

0

0

1.12 +/-

0

0.66 +/-

0.15 +/-

0.31 +/-

0

0

1.04+/-

0

+0.66 +/-

-0.89+/-

+0.31 +/-

0

0

-0.08+/-

0

surfaces

Forested

Agricultural

Surface water features

Meadows, grasslands or brushlands (non-

(lakes, ponds, streams, rivers, etc.) Wetlands (freshwater or tidal)

Non-vegetated (bare rock, earth or fill)

agricultural, including abandoned agricultural)

(includes active orchards, field, greenhouse etc.)

٠

•

۰

٠

•

•

•

Other

Describe:

vroject site presently used by members of the community for public recreation?	□Yes☑No
 d. Are there any facilities serving children, the elderly, people with disabilities (e.g., schools, hospitals, licensed day care centers, or group homes) within 1500 feet of the project site? If Yes, <i>i.</i> Identify Facilities: 	VYes No
Patty Cake Playhouse Inc. (Early Childhood learning Center)	
e. Does the project site contain an existing dam? If Yes:	Yes No
 <i>i.</i> Dimensions of the dam and impoundment: Dam height: 	
Surface areas	
<i>ii.</i> Dam's existing hazard classification:	
iii. Provide date and summarize results of last inspection:	
f. Has the project site ever been used as a municipal, commercial or industrial solid waste management facility, or does the project site adjoin property which is now, or was at one time, used as a solid waste management faci If Yes:	∐Yes ∑ No lity?
i. Has the facility been formally closed?	∐Yes∐ No
If yes, cite sources/documentation:	
ii. Describe the location of the project site relative to the boundaries of the solid waste management facility:	
iii. Describe any development constraints due to the prior solid waste activities:	
g. Have hazardous wastes been generated, treated and/or disposed of at the site, or does the project site adjoin property which is now or was at one time used to commercially treat, store and/or dispose of hazardous waste? If Yes:	Yes
<i>i</i> . Describe waste(s) handled and waste management activities, including approximate time when activities occurre	ed:
 h. Potential contamination history. Has there been a reported spill at the proposed project site, or have any remedial actions been conducted at or adjacent to the proposed site? If Yes: 	□Yes 🗹 No
<i>i</i> . Is any portion of the site listed on the NYSDEC Spills Incidents database or Environmental Site Remediation database? Check all that apply:	□Yes□No
Yes – Spills Incidents database Provide DEC ID number(s):	
 Yes – Environmental Site Remediation database Provide DEC ID number(s): Neither database 	
ii. If site has been subject of RCRA corrective activities, describe control measures:	
<i>iii.</i> Is the project within 2000 feet of any site in the NYSDEC Environmental Site Remediation database? If yes, provide DEC ID number(s): ³³⁶⁰⁵⁹	ØYes□No
iv. If yes to (i), (ii) or (iii) above, describe current status of site(s):	

,

project site subject to an institutional control limiting property uses?	YesZNo
If yes, DEC site ID number: • Describe the type of institutional control (e.g., deed restriction or easement):	
Describe any use limitations:	
Describe any anging controls	
 Will the project affect the institutional or engineering controls in place? 	Yes No
• Explain:	
E.2. Natural Resources On or Near Project Site	
a. What is the average depth to bedrock on the project site? Varies: 3+/- feet	
b. Are there bedrock outcroppings on the project site?	Yes No
If Yes, what proportion of the site is comprised of bedrock outcroppings?%	
c. Predominant soil type(s) present on project site: To be determined at time of geotech	%
Report.	%
	%
d. What is the average depth to the water table on the project site? Average: To be determined feet	
e. Drainage status of project site soils: Well Drained: % of site	
Moderately Well Drained: 50 % of site	
Poorly Drained 50% of site	
f. Approximate proportion of proposed action site with slopes: 🔽 0-10%: 95 % of site	· · · · · · · · · · · · · · · · · · ·
\square 10-15%: \square % of site	
\swarrow 15% or greater: <u>5</u> % of site	
g. Are there any unique geologic features on the project site?	Yes
If Yes, describe:	
	,
h. Surface water features.	
<i>i</i> . Does any portion of the project site contain wetlands or other waterbodies (including streams, rivers, norde or lakes)?	ZY es No
ponds or lakes)? ii. Do any wetlands or other waterbodies adjoin the project site?	
If Yes to either <i>i</i> or <i>ii</i> , continue. If No, skip to E.2.i.	Yes No
iii. Are any of the wetlands or waterbodies within or adjoining the project site regulated by any federal	V Yes N o
state or local agency?	
iv. For each identified regulated wetland and waterbody on the project site, provide the following information:	•
Streams: Name Classification	
Lakes or Ponds: Name Classification Wetlands: Name Federal wetland	411
Wetlands: Name Federal wetland Approximate Size 1 Wetland No. (if regulated by DEC)	, 1+/- acre
v. Are any of the above water bodies listed in the most recent compilation of NYS water quality-impaired	Yes ZNo
waterbodies?	
If yes, name of impaired water body/bodies and basis for listing as impaired:	
i. Is the project site in a designated Floodway?	
	Yes No
i. Is the project site in the 100-year Floodplain?	Yes No
k. Is the project site in the 500-year Floodplain?	Yes No
. Is the project site located over, or immediately adjoining, a primary, principal or sole source aquifer?	Yes No
if Yes:	
i. Name of aquifer:	

 fy the predominant wildlife species that occupy or use the project site: 	
n Deep the project site and the deal of th	
 n. Does the project site contain a designated significant natural community? If Yes: i. Describe the habitat/community (composition, function, and basis for designation): 	∐Yes ⊘ No
ii. Source(s) of description or evaluation:	
iii. Extent of community/habitat:	
Currently:	
Following completion of project as proposed: acres	
Gain or loss (indicate + or -):	
o. Does project site contain any species of plant or animal that is listed by the federal government or NYS as endangered or threatened, or does it contain any areas identified as habitat for an endangered or threatened If Yes:	Yes No species?
i. Species and listing (endangered or threatened):	
b. Does the project site contain any species of plant or animal that is listed by NYS as rare, or as a species of	Yes
special concern?	
If Yes:	
i. Species and listing:	
I. Is the project site or adjoining area currently used for hunting, trapping, fishing or shell fishing? If yes, give a brief description of how the proposed action may affect that use:	Yes
.3. Designated Public Resources On or Near Project Site	
Is the project site, or any portion of it, located in a designated agricultural district certified pursuant to	Yes No
Agriculture and Markets Law, Article 25-AA, Section 303 and 3042	
Yes, provide county plus district name/number:	
Are agricultural lands consisting of highly productive soils present?	Yes
<i>i.</i> If Yes: acreage(s) on project site?	
Does the project site contain all or part of, or is it substantially contiguous to, a registered National Natural Landmark?	Yes No
Yes:	
i. Nature of the natural landmark: ii. Provide brief description of landmark, including values behind designation and approximate size/extent:	
Is the project site located in or does it adjoin a state listed Critical Environmental Area? Yes:	Yes
i. Basis for designation:	
i. Designating agency and date:	

e. Does the project site contain, or is it substantially contiguous to, a building, archaeological site, or district which is listed on the National or State Register of Historic Places, or that has been determined by the Commiss Office of Parks, Recreation and Historic Preservation to be eligible for listing on the State Register of Historic F	Yes No sioner of the NYS Places?
If Yes:	
<i>i</i> . Nature of historic/archaeological resource: Archaeological Site Historic Building or District <i>ii</i> . Name:	
iii. Brief description of attributes on which listing is based:	
f. Is the project site, or any portion of it, located in or adjacent to an area designated as sensitive for archaeological sites on the NY State Historic Preservation Office (SHPO) archaeological site inventory?	Ves No
g. Have additional archaeological or historic site(s) or resources been identified on the project site? If Yes:	Yes No
i. Describe possible resource(s):	
ii. Basis for identification:	
h. Is the project site within fives miles of any officially designated and publicly accessible federal, state, or local scenic or aesthetic resource?	Yes No
If Yes:	
i. Identify resource:	
ii. Nature of, or basis for, designation (e.g., established highway overlook, state or local park, state historic trail o	r scenic byway,
iii. Distance between project and resource: miles.	
i. Is the project site located within a designated river corridor under the Wild, Scenic and Recreational Rivers Program 6 NYCRR 666?	Yes
If Yes:	
<i>i</i> . Identify the name of the river and its designation:	
ii. Is the activity consistent with development restrictions contained in 6NYCRR Part 666?	Yes No

F. Additional Information

Attach any additional information which may be needed to clarify your project.

If you have identified any adverse impacts which could be associated with your proposal, please describe those impacts plus any measures which you propose to avoid or minimize them.

G. Verification

•

I certify that the information provided is true to the best of my knowledge.

Applicant/Sponsor Name BOHLER ENGINEERING MA	Date 3/9/2020
Signature	Title PROJECT MANAGER,

GRID NORTH NAD83 N.Y.S.P.C.S., EAST ZONE

SCHEDULE A DESCRIPTION

ALL THAT CERTAIN, LOT, PIECE OR PARCEL OF LAND, SITUATE, LYING AND BEING IN THE TOWN OF NEWBURGH, COUNTY OF ORANGE AND STATE OF NEW YORK SHOWN AND DESIGNATED AS LOT NO. 1 ON A CERTAIN MAP ENTITLED " LOT LINE CHANGE & SUBDIVISION PLAN LANDS OF JOSEPH FILIBERTI, ET AL", DATED DECEMBER 30, 1987 PREPARED BY VINCENT J. DACE ASSOCIATES AND FILED IN THE ORANGE COUNTY CLERK'S OFFICE ON 3/23/88 AS FILED MAP NO.8776.

SURVEYOR'S DESCRIPTION

ALL THAT PIECE OR PARCEL OF LAND, SITUATED IN THE TOWN OF NEWBURGH, COUNTY OF ORANGE, STATE OF NEW YORK, BEING MORE PARTICULARLY DESCRIBED AS FOLLOWS:

BEGINNING ON THE EASTERLY HIGHWAY BOUNDARY OF ROUTE 9W AT ITS INTERSECTION WITH THE SOUTHERLY HIGHWAY BOUNDARY OF NORTH HILL LANE, THENCE SOUTH 85° 51' 01" EAST, ALONG THE SOUTHERLY HIGHWAY BOUNDARY OF NORTH HILL LANE A DISTANCE OF 310.55 FEET TO A POINT AT ITS INTERSECTION WITH THE PROPERTY DIVISION LINE BETWEEN LANDS N/F OF JULIANA M. RHINEFIELD, ON THE EAST, AND LANDS N/F OF MARGARET J. FILIBERTI, JOAN M. FILIBERTI-GOTTLIEB, DAVID M. FILIBERTI, BARBARA A. FILIBERTI & ELAINE M. FILIBERTI-HARNEY, ON THE WEST; THENCE SOUTH 15° 40' 49" WEST ALONG SAID LANDS OF RHINEFIELD, LANDS N/F OF AIDA J. ALICEA, LANDS N/F OF KAREN L. KOHANSKI, LANDS N/F OF DAVID HOEY AND LANDS OF JACQUELINE SHEPPARD A DISTANCE OF 345.25 FEET TO A POINT AT ITS INTERSECTION WITH THE PROPERTY DIVISION LINE BETWEEN LANDS N/F OF STEVE CRISCI, ON THE SOUTH, AND SAID LANDS OF FILIBERTI, ON THE NORTH; THENCE NORTH 87° 24' 55" WEST, ALONG SAID PROPERTY DIVISION LINE A DISTANCE OF 241.62 FEET TO A POINT ON THE EASTERLY HIGHWAY BOUNDARY OF ROUTE 9W; THENCE NORTH 04° 08' 55" EAST, ALONG SAID HIGHWAY BOUNDARY A DISTANCE OF 344.87 FEET TO THE POINT OR PLACE OF BEGINNING.

ZONING INFORMATION
BUSINESS DISTRICT - B
SOURCE TOWN OF NEWBURGH

ITEMS	REQUIRED
MIN LOT AREA	15,000 SQ. FT.
MIN FRONTAGE	100'
MIN FRONT YARD	40'
MIN 1 SIDE YARD	15'
SIDE TOTAL	30'
MIN REAR YARD	30'
MAX BUILDING HEIGHT	35'

OTE: ZONING CRITERIA IDENTIFIED HEREON ARE
BASED UPON PRELIMINARY RESEARCH
AND PRESENTED FOR REFERENCE ONLY.
SAME MUST BE CONFIRMED WITH LOCAL
ZONING OFFICIAL AND LEGAL COUNSEL
TO CONFIRM VALIDITY.
TO CONTINUE VALIDITIT.

LEGEND

LEGEND	
124 125	EXISTING CONTOUR
× 123.45	EXISTING SPOT ELEVATION
× TC 123.45	EXIST. TOP OF CURB ELEVATION
× G 122.95	EXIST. GUTTER ELEVATION
OH	OVERHEAD WIRES
G	APPROX, LOC. UNDERGROUND GAS LINE
V	HYDRANT
wv MV	WATER VALVE
UP # 🗕	UTILITY POLE
UPLP #	UTILITY POLE/LIGHT POLE
	SIGN
·	MAIL BOX
	CATCH BASIN OR INLET
.7# ◯	DECIDUOUS TREE & TRUNK SIZE
Δ	DELINEATION FLAG
E.O.P.	EDGE OF PAVEMENT
S.W.L.	SOLID WHITE LINE
<i>S.Y.L</i> .	SOLID YELLOW LINE
DA. Y.L.	DASHED YELLOW LINE

UTILITIES:

UTILITY COMPANY

THE FOLLOWING COMPANIES WERE NOTIFIED BY NEW YORK ONE-CALL SYSTEM (1-800-962-7962) AND REQUESTED TO MARK OUT UNDERGROUND FACILITIES AFFECTING AND SERVICING THIS SITE. THE UNDERGROUND UTILITY INFORMATION SHOWN HEREON IS BASED UPON THE UTILITY COMPANIE'S RESPONSE TO THIS REQUEST. SERIAL NUMBER: 04189-152-003-01

CENTRAL HUDSON GAS AND ELECTIC SOUTH GAS CENTRAL HUDSON GAS AND ELECTRIC SOUTH ELECTRIC TIME WARNER CABLE HUDSON VALLEY TOWN OF NEWBURGH HIGHWAY VERIZON / HUDSON VALLEY

845-206-6046 845-206-6046 800-262-8600 845-564-7813 855-226-9564

PHONE NUMBER

P.O.B.

285.72

INV=278.7±-

INV=278.3± ---

12" CMP

INV=276.1±-

CONC. CURI

GUY POLE

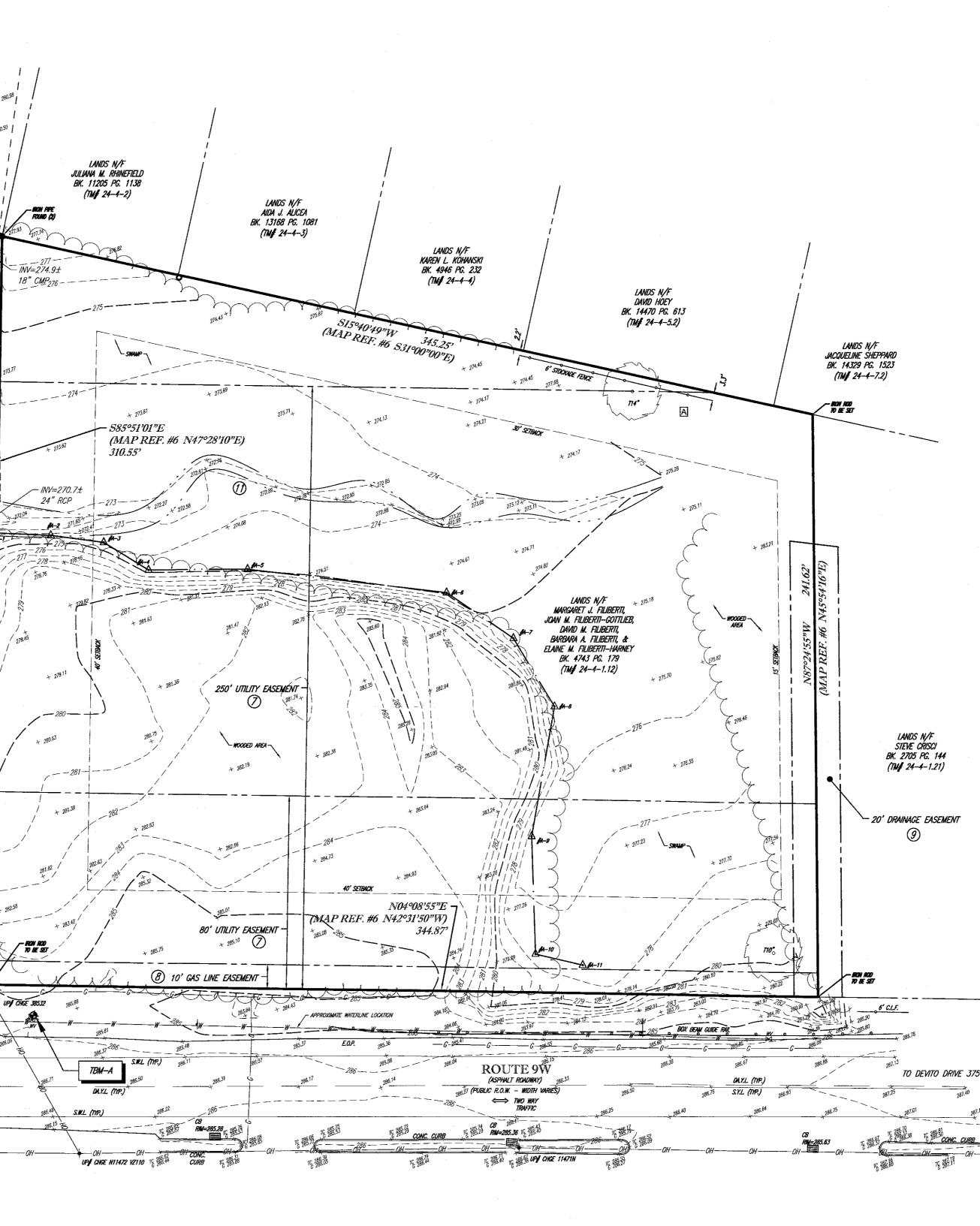
UP# CHGE 11473 VZ111

FOP

10" CPP

12" CMP

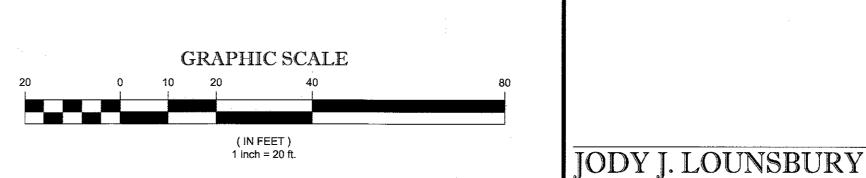
TABLE OF POSSIBLE ENCROACHMENTS A 6' STOCKADE FENCE NOTE: THESE ARE THE POSSIBLE ENCROACHMENTS OBSERVED DURING THE PROCESS OF CONDUCTING THE FIELD WORK. THERE MAY BE OTHERS NOT RECOGNIZED BY THE SURVEYOR.




ALTA/NSPS LAND TITLE SURVEY

THIS SURVEY IS CERTIFIED TO: (FIDELITY NATIONAL TITLE INSURANCE AGENCY) (HIX SNEDEKER COMPANIES)

THIS IS TO CERTIFY THAT THIS MAP OR PLAT AND THE SURVEY ON WHICH IT WAS BASED WERE MADE IN ACCORDANCE WITH THE "2016 MINIMUM STANDARD DETAIL REQUIREMENTS FOR ALTA/NSPS_LAND TITLE SURVEYS", JOINTLY ESTABLISHED AND ADOPTED BY ALTA AND NSPS, AND INCLUDES ITEMS 1, 3, 6(a), 6(b), 8, 11, 13, 14, 17, 18 & 19 OF TABLE A THEREOF. THE FIELD WORK WAS COMPLETED ON APRIL 25, 2019.



THE STATE OF NEW YORK REQUIRES NOTIFICATION BY EXCAVATORS, DESIGNERS, OR ANY PERSON PREPARING TO DISTURB THE EARTH'S SURFACE ANYWHERE IN THE STATE.



VICINITY MAP ©2008 DeLorme, Street Atlas USA

NOTES:

- 1. PROPERTY KNOWN AS LOT 1.12, BLOCK 4 AS SHOWN ON THE OFFICIAL TAX MAP OF THE TOWN OF NEWBURGH, ORANGE COUNTY, NEW YORK SECTION 24.
- AREA = 94,176± SQ. FT. OR 2.162± ACRES
- 3. LOCATION OF UNDERGROUND UTILITIES ARE APPROXIMATE. LOCATIONS AND SIZES ARE BASED ON UTILITY MARK-OUTS, ABOVE GROUND STRUCTURES THAT WERE VISIBLE & ACCESSIBLE IN THE FIELD, AND THE MAPS AS LISTED IN THE REFERENCES AVAILABLE AT THE TIME OF THE SURVEY. AVAILABLE AS-BUILT PLANS AND UTILITY MARKOUT DOES NOT ENSURE MAPPING OF ALL UNDERGROUND UTILITIES AND STRUCTURES. BEFORE ANY EXCAVATION IS TO BEGIN, ALL UNDERGROUND UTILITIES SHOULD BE VERIFIED AS TO THEIR LOCATION, SIZE AND TYPE BY THE PROPER UTILITY COMPANIES. CONTROL POINT ASSOCIATES, INC. DOES NOT GUARANTEE THE UTILITIES SHOWN COMPRISE ALL SUCH UTILITIES IN THE AREA EITHER IN SERVICE OR ABANDONED.
- 4. THIS PLAN IS BASED ON INFORMATION PROVIDED, BY A SURVEY PREPARED IN THE FIELD BY CONTROL POINT

- ASSOCIATES, INC. AND OTHER REFERENCE MATERIAL AS LISTED HEREON.

- INSURANCE COMPANY, COMMITMENT NO. M-072027, WITH AN EFFECTIVE DATE OF 03/10/19. WHERE THE

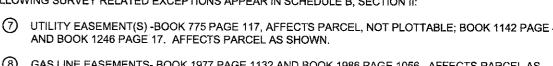
- 5. THIS SURVEY IS PREPARED WITH REFERENCE TO A TITLE REPORT PREPARED BY FIDELITY NATIONAL TITLE

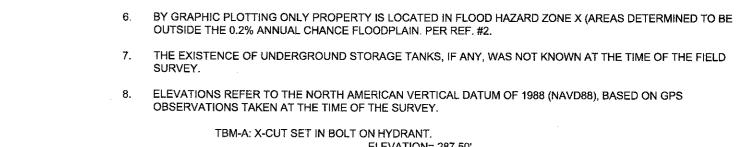
- FOLLOWING SURVEY RELATED EXCEPTIONS APPEAR IN SCHEDULE B, SECTION II: (7) UTILITY EASEMENT(S) -BOOK 775 PAGE 117, AFFECTS PARCEL, NOT PLOTTABLE; BOOK 1142 PAGE 481
- SHOWN. 9 N.Y.S. DEPARTMENT OF TRANSPORTATION APPROPRIATION OF DRAINAGE EASEMENT, NEWBURGH
- 8 GAS LINE EASEMENTS- BOOK 1977 PAGE 1132 AND BOOK 1986 PAGE 1056. AFFECTS PARCEL AS

CEDAR HILL CEMETERY S.H. 5007, OCTOBER 03, 1972 IN BOOK 1937 PAGE 63, MAP 29, PARCEL NO. 54.

1 POLICY EXCEPTS RIPARIAN RIGHTS AND EASEMENTS OF OTHERS IN, TO AND OVER BROOK RUNNING THROUGH PREMISES, BUT POLICY DOES NOT INSURE ANY RIPARIAN RIGHTS OR EASEMENTS IN

- AND BOOK 1246 PAGE 17. AFFECTS PARCEL AS SHOWN.





UNAUTHORIZED ALTERATION OR ADDITION TO A SURVEY MAP BEARING A LICENSED LAND

EDUCATION LAW.

NEW YORK PROFESSIONAL LAND SURVEYOR #50715

SURVEYOR'S SEAL IS A VIOLATION OF SECTION 7209, SUB-DIVISION 2, OF THE NEW YORK STATE

ONLY COPIES FROM THE ORIGINAL OF THIS SURVEY MARKED WITH AN ORIGINAL OF THE LAND

SURVEYOR'S EMBOSSED OR INK SEAL SHALL BE CONSIDERED TO BE VALID TRUE COPIES.

- PRIOR TO CONSTRUCTION IT IS THE CONTRACTOR'S RESPONSIBILITY TO VERIFY THAT THE BENCHMARKS ILLUSTRATED ON THIS SKETCH HAVE NOT BEEN DISTURBED AND THEIR ELEVATIONS HAVE BEEN CONFIRMED.
- ELEVATION= 287.50'
- TBM-A: X-CUT SET IN BOLT ON HYDRANT.

2002 AND FILED IN THE OPRANGE COUNTY CLERK'S OFFICE AS MAP 175-02...

AND FILED IN THE ORANGE COUNTY CLERK'S OFFICE AS MAP 8776.

APPROVED:

J.J.L.

1. THE OFFICIAL TAX ASSESSOR'S MAP OF TOWN OF NEWBURGH, ORANGE COUNTY, NEW YORK, SHEET #24.

MAP ENTITLED "NATIONAL FLOOD INSURANCE PROGRAM, FIRM, FLOOD INSURANCE RATE MAP, TOWN OF

3. MAP ENTITLED "PLAN FOR DAVID FILIBERTI, ET. AL FINAL PLAN MAJOR SUBDIVISION", PREPARED BY GREVAS HILDRETH LAND SURVEYORS, P.C. DATED NOVEMBER 1994, LAST REVISED APRIL 10, 1995 AND FILED IN THE

4. MAP ENTITLED "MAP OF LOT LINE REVISION PREPARED FOR OLD POST CONTRACTORS, TOWN OF NEWBURGH,

5. MAP ENTITLED "PLAN OF SUBDIVISION FOR GANUS BUILDING CORP. ORCHARD HEIGHTS FORMERLY LANDS OF

JOHN FILIBERTITOWN OF NEWBURGH, CO. OF ORANGE NY", PREPARED BY ARTHUR W. EUSTANCE N.Y.S.

LICENSE #19550 DATED APRIL 18, 1952, REVISED OCTOBER 24, 1952 AND FILED IN THE ORANGE COUNTY

6. MAP ENTITLED "LOT LINE CHANGE & SUBDIVISION PLAN LANDS OF JOSEPH FILIBERTI, ET AL TOWN OF

LOT 1.12 / BLOCK 4

STATE OF NEW YORK

ORANGE COUNTY, NEW YORK", PREPARED BY DENNIS E. WALDEN N.Y. STATE LICENSE #49555 DATED JULY 15,

NEWBURGH, ORANGE COUNTY, N.Y. PREPARED BY VINCENT J. DOCE ASSOCIATES DATED DECEMBER 30, 1987

ALTA/NSPS LAND TITLE SURVEY

TOWN OF NEWBURGH, ORANGE COUNTY

7 COMPUTER DRIVE WEST

518.217.5010 - 908.668.9595 FAX

ALBANY, NY 12205

05.09.201

DATE

WWW CPASURVEY COM

CONTROL POIN

ASSOCIATES INC. PC

SCALE

1" = 30'

ROUTE 9W & NORTH HILL LANE

FILE NO.

09-190083

WARREN, NJ 908.668.00

OF 1

CHALFONT, PA 215.712.980 MT. LAUREL, NJ 609.857.209

NEW YORK, NY 646.780.0411 LONG ISLAND, NY 631.580.2645

ROCHESTER, NY 585.250.176 SOUTHBOROUGH, MA 508.948.300

DWG. NO.

NEWBURGH, ORANGE COUNTY, PANEL 142 OF 630", COMMUNITY-PANEL NUMBER 360627 0142 E, MAP REVISED:

- OBSERVATIONS TAKEN AT THE TIME OF THE SURVEY.

- 8. ELEVATIONS REFER TO THE NORTH AMERICAN VERTICAL DATUM OF 1988 (NAVD88), BASED ON GPS

FAVOR OF THE OWNER OF THE PREMISES HEREIN.

AFFECTS PARCEL AS SHOWN.

ANY CONFLICTS MUST BE REPORTED PRIOR TO CONSTRUCTION. 9. NO PROPOSED CHANGES IN STREET RIGHT OF WAY LINES HAVE BEEN MADE AVAILABLE TO THE SURVEYOR

AUGUST 03, 2009.

CLERK'S OFFICE AS MAP 1519.

FIELD DATE

04-25-19

FIELD BOOK NO

FIELD BOOK PG.

19-5

1-2

FIELD CREW

R.F.L.

DRAWN:

DATE

D.J.D.

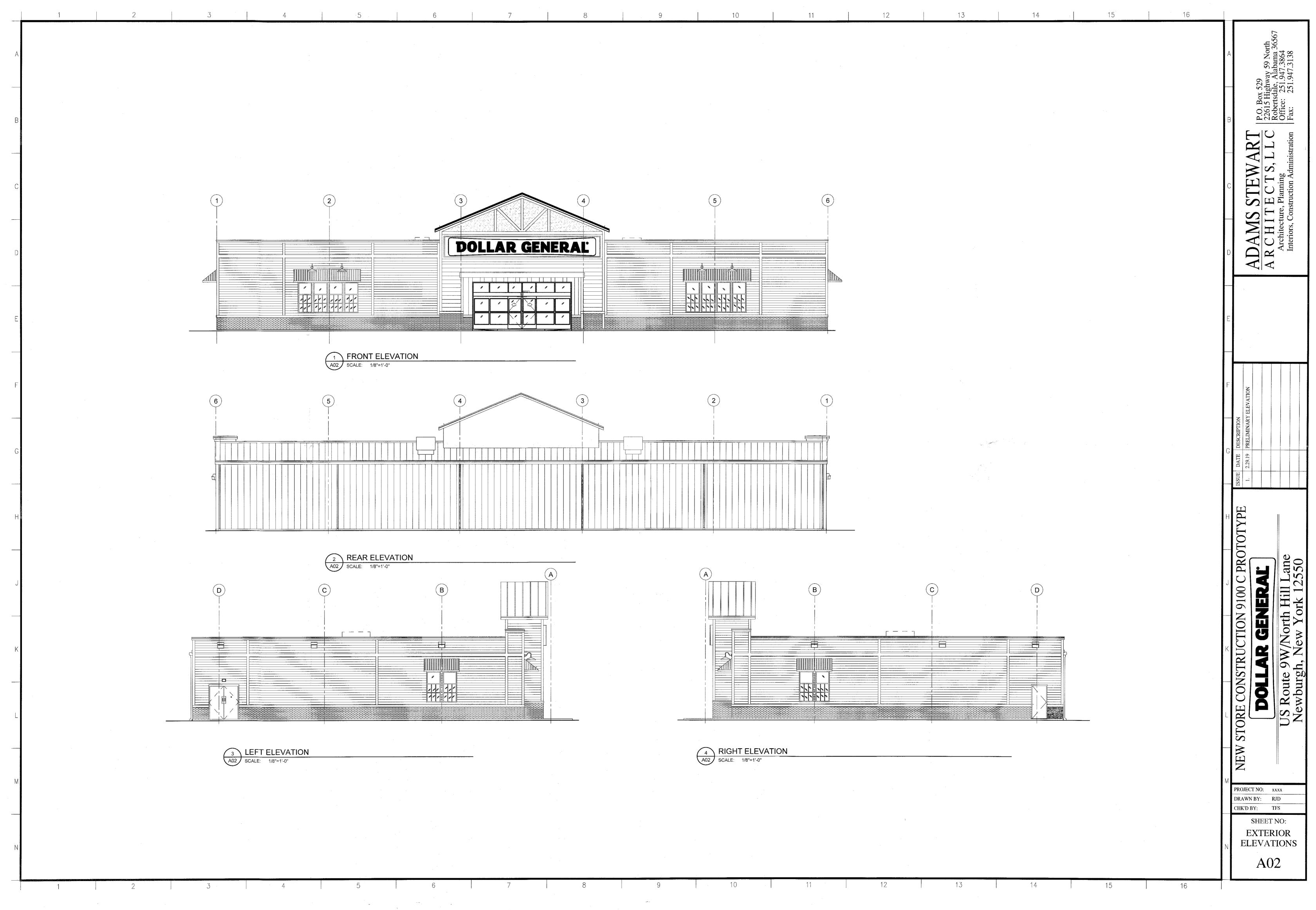
REVIEWED:

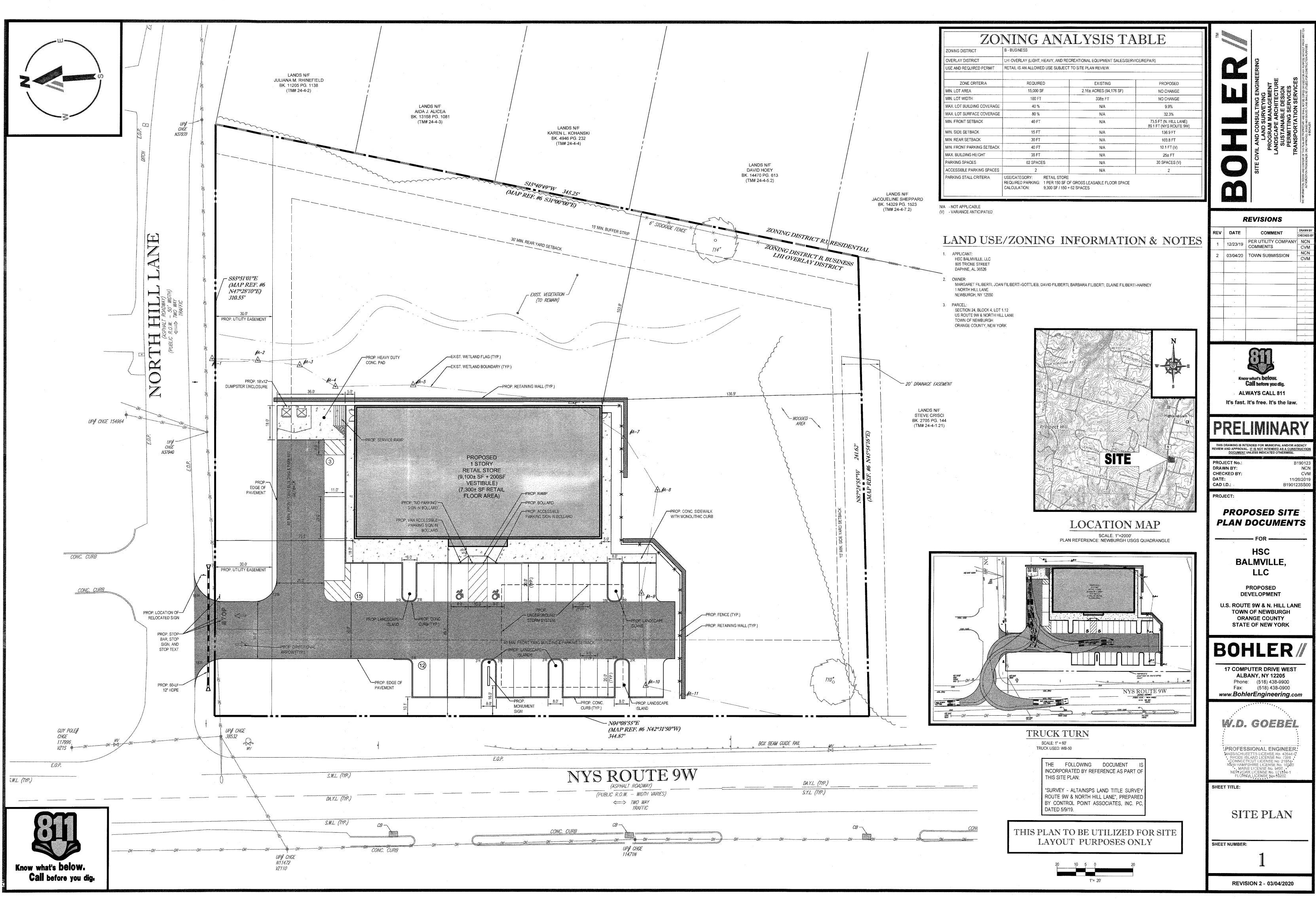
W.T.W.

REFERENCES:

BY THE CONTROLLING JURISDICTION.

ORANGE COUNTY CLERK'S OFFICE AS MAP 128-95.





1819012310RAWINGSIPLAN SETSI03-030_WORKIB190123SS00---->LAYOUT; UTILITY

.