

MARK J. EDSALL, P.E., P.P. (NY, NJ & PA)
MICHAEL W. WEEKS, P.E. (NY, NJ & PA)
MICHAEL J. LAMOREAUX, P.E. (NY, NJ, PA, VT, VA & CT)
PATRICK J. HINES
LYLE R. SHUTE, P.E. LEED-AP (NY, NJ, PA)

Main Office 33 Airport Center Drive Suite 202 New Windsor, New York 12553

(845) 567-3100 fax: (845) 567-3232

e-mail: mheny@mhepc.com

Principal Emeritus: RICHARD D. McGOEY, P.E. (NY & PA) WILLIAM J. HAUSER, P.E. (NY, NJ & PA)

TOWN OF NEWBURGH PLANNING BOARD TECHNICAL REVIEW COMMENTS

PROJECT: HAMMOND SUBDIVISION

PROJECT NO.: 20-08

PROJECT LOCATION: SECTION 1, BLOCK 1, LOT 63.23

REVIEW DATE: 23 JUNE 2020 MEETING DATE: 2 JULY 2020

PROJECT REPRESENTATIVE: JONATHAN CELLA, P.E.

- 1. Application, site plan check list, fee acknowledgement and proxy's are not executed in the packet received by this office.
- 2. The Narrative report submitted identifies two of the lots greater than five acres, however a review of the plan identifies only one of the lots in excess of five acres with four of the lots being less than five acres.
- 3. The Narrative report Item#7 identifies 4.8 acres of disturbance. The construction of a private roadway in the Town of Newburgh requires compliance with the Town of Newburgh's Stormwater Management regulations including the submission of a SWPPP.
- 4. Lots proposed for two family should be labeled as such on the plans, as Bulk requirements differ between the two family and single family residences in the AR Zone.
- 5. Parking for four vehicles must be depicted on the lots proposed for two family dwellings.
- 6. Section 185-48.2 Two Family Dwellings identifies that architecture and entrance details of the units shall provide the appearance of a single family residence. This section continues to state that the Planning Board shall review the building plans under its Architectural Review Board powers and described for uses under site plan approval in Section 185-59 of this chapter.
- 7. Sheet 4 of 6 contains the septic system design chart information. Lot #2 identifies a potential for a six bedroom house design, however depicts a 1250 gallon septic tank. In addition a 6 bedroom residence would require dosing in the design of the sanitary sewer disposal system.



- 8. Septic Notes should be revised to include the provision of submitting an As Built drawing with the certification to the Code Enforcement Officer prior to issuance of a C.O.
- 9. The Applicants representative has requested to evaluate the separation distance between the septic reserve area on Lot #1 and the proposed well on Lot #2.
- 10. The grading for the shallow absorption trench depicted on Lot #2 appears incomplete.
- 11. A Private Road Access and Maintenance Agreement must be approved by the Planning Board Attorney. It is noted that two of the lots contain proposed two family structures which should be appropriately addressed in the Private Road Access and Maintenance Agreement.
- 12. Check well separation distances between the proposed well on Lot #5 and the adjoining septic on the neighboring lot to the southwest.
- 13. Town Board approval for the roadway name will be required.
- 14. A roadway profile should be provided on the plans. Roadway profiles should address the grading and drainage at the entrance to Cronk Road.
- 15. Drainage at all driveways should be addressed with an appropriate culvert.
- 16. The grading for the private roadway does not depict the required swale. Roadway drainage should be addressed on the plans.
- 17. Label separation of wells to property line as 15 foot minimum.
- 18. The project abuts the Ulster County/Orange County line as well as the municipal border with the Town of Plattekill. Submission to the Orange County Planning Department is required as well as notification of Plattekill prior to the Public Hearing.

Respectfully submitted,

McGoey, Hauser and Edsall Consulting Engineers, D.P.C.

Patral of Offenes

Patrick J. Hines

Principal

PJH/kbw

TOWN OF NEWBURGH PLANNING BOARD

APPLICATION PACKAGE
for
SUBDIVISIONS,
SITE PLANS,
LOT LINE CHANGES
And
SPECIAL EXCEPTION USE PERMITS

Procedures and Requirements

July 2013

TOWN OF NEWBURGH PLANNING BOARD 308 GARDNERTOWN ROAD NEWBURGH, NEW YORK 12550 (845) 564-7804 fax: (845) 564-7802 planningboard@hvc.rr.com

TO WHOM IT MAY CONCERN:

This package of information and forms is provided at assist the applicant in the preparation of a submission of a site plan, subdivision, lot line change or special exception use permit to the Town of Newburgh Planning Board. In most cases the application will be prepared initially by a licensed professional engineer, architect, surveyor or land planner. Since in almost every case such professional will be required for the process, they should be retained as early as possible.

Procedurally, the applicant should contact the Planning Board to discuss the potential project and obtain the necessary forms and regulations.

The Zoning and Subdivision Regulations of the Town of Newburgh require that the applicant must present plans to the Secretary of the Planning Board. When your application is complete, it will be placed on the next **AVAILABLE** agenda. Submittals must be handed in to the Planning Board Secretary at least 10 days prior to the next meeting, but the date of the appearance at a meeting will be determined by the next available time slot, not necessarily the next meeting. You will be notified of the date, time and place of your meeting.

A minimum of **FOURTEEN** (14) sets of **FOLDED PLANS** for a major or minor subdivision or a site plan must be submitted with a **COMPLETED** application, and **FIFTEEN** (15) sets of plans must be submitted if plans need to be submitted to the Town of Newburgh Traffic Consultant. This completed application must include a **LONG FORM OR FULL EAF** for every project except lot line changes, 2 lot subdivisions under 3 acres or site plans impacting less than one acre, along with a **NARRATIVE** of the proposed project. The narrative should include the action being taken, the size of the parcel, what zone the parcel is in, the water and sewer information, any Zoning Board of Appeals relief needed, and whether the parcel is on a private or town road. Complex or unusual projects should be discussed in greater detail.

Following the first meeting before the Planning Board the applicant is required to send an Adjoiner Notice to property owners within 500 feet of the parcels in question (please see final page of the package for full instructions).

Upon initial review of a Short Form, the Planning Board may require specific additional environmental information or the preparation of a Long Form. Long Form part 1 should be completed by the applicant. The Board will review and may modify Part 2 prior to making a decision on the SEQRA aspect of the project.

All fees for consulting and professional services that the Planning Board incurs during the review of the applications will be the responsibility of the applicant. An advance deposit for these fees will be required and will be placed in an escrow account with the Town. If the escrow account falls below the 40% of the initial deposit, the applicant will be required to immediately make an additional deposit to the escrow account prior to any further review of the project application by the Planning Board.

Very truly yours,

JOHN P. EWASUTYN, Chairman Town of Newburgh Planning Board

TOWN OF NEWBURGH APPLICATION FOR SUBDIVISION/SITE PLAN REVIEW

RETURN TO: Town of Newburgh Planning Board 308 Gardnertown Road Newburgh, New York 12550

DA	TE RECEIVED:	TOWN FILE NO: PLANNING BOARD # 2020-08
	(Appl	ication fee returnable with this application)
1.	Title of Subdivision	on/Site Plan (Project name): SUBDIVISION FOR JOHN AND CARMEN HAMMOND
2.	Owner of Lands t	to be reviewed:
	Name	JOHN AND CARMEN HAMMOND
	Address	6 MADRE CRISTO ROAD
		WALLKILL, NEW YORK 12589
	Phone	
3.		nation (If different than owner):
	Name	SAME
	Address	
	Renresentative	JONATHAN CELLA, P.E.
	Phone	845-741-0363
	Fax	013 711 0303
	Email	jonathancella@hotmail.com
4.	Subdivision/Site l	Plan prepared by:
	Name	JONATHAN CELLA, P.E.
	Address	51 HUNT ROAD
	-	WALLKILL, NEW YORK 12589
	Phone/Fax	845-741-0363 jonathancella@hotmail.com
5.	Location of lands CRONK ROAD	to be reviewed: (S/B/L: 1-1-63.23)
6.	Zone AR	Fire District PLATTEKILL FIRE DISTRICT
-•	Acreage 44.9	
7.	Tax Map: Section	n 1 Block 1 Lot 63.23

δ.	J								
	Number of existing	g lot	s	11		Nu	ımber	of proposed lots	5
	Lot line change	N/	A						
	Site plan review								
	Clearing and grad	ling	N/A						
		_	N/A						
	Easements or other in (Describe general)				•				
10.	The undersigned her identified application	•	_				•		
	Signature						Title	PROFESSIONAL E	NGINEER
	Date:								

<u>NOTE:</u> If property abuts and has its access to a County or State Highway or road, the following information must be placed on the subdivision map or site plan: entrance location, entrance profile, sizing of pipe (minimum length of pipe to be 24 feet).

The applicant will also be required to submit an additional set of plans, narrative letter and EAF if referral to the Orange County Planning Department is required under General Municipal Law Section 239.

TOWN OF NEWBURGH PLANNING BOARD

RESIDENTIAL SUBDIVISION FOR JOHN AND CARMEN HAMMOND PROJECT NAME

CHECKLIST FOR MAJOR/MINOR SUBDIVISION AND/OR SITE PLAN

- I. The following items shall be submitted with a COMPLETED Planning Board Application Form.
- 1. X Environmental Assessment Form As Required
- 2. X Proxy Statement
- 3. X Application Fees
- 4. X Completed Checklist (Automatic rejection of application without checklist)
- II. The following checklist items shall be incorporated on the Subdivision Plat or Site Plan prior to consideration of being placed on the Planning Board Agenda. Non-submittal of the checklist will result in application rejection.
- 1. X Name and address of applicant
- 2. X Name and address of owner (if different from applicant)
- 3. X Subdivision or Site Plan and Location
- 4. X Tax Map Data (Section-Block-Lot)
- 5. X Location map at a scale of 1" = 2,000 ft. or less on a tax map or USCGS map base only with property outlined
- 6. X Zoning table showing what is required in the particular zone and what applicant is proposing. A table is to be provided for each proposed lot
- 7.__X Show zoning boundary if any portion of proposed site is within or adjacent to a different zone
- 8. X Date of plan preparation and/or plan revisions
- 9. \times Scale the plan is drawn to (Max 1" = 100')
- 10. X North Arrow pointing generally up

11. X Surveyor,s Certification 12.____ Surveyor's seal and signature 13. X Name of adjoining owners 14. X Wetlands and 100 ft. buffer zone with an appropriate note regarding D.E.C. or A.C.O.E. requirements 15._N/A Flood plain boundaries 16._X_ Certified sewerage system design and placement by a Licensed Professional Engineer must be shown on plans in accordance with Local Law #1 1989 17. X Metes and bounds of all lots 18. X Name and width of adjacent streets; the road boundary is to be a minimum of 25 ft. from the physical center line of the street 19._X Show existing or proposed easements (note restrictions) 20. X Right-of-way width and Rights of Access and Utility Placement 21. X Road profile and typical section (minimum traveled surface, excluding shoulders, is to be 18 ft. wide) 22. X Lot area (in sq. ft. for each lot less than 2 acres) 23.__X Number of lots including residual lot 24. N/A Show any existing waterways 25. X A note stating a road maintenance agreement is to be filed in the County Clerk's Office where applicable 26. X Applicable note pertaining to owners review and concurrence with plat together with owner's signature 27. X Show any improvements, i.e. drainage systems, water lines, sewer lines, etc. 28. X Show all existing houses, accessory structures, wells and septic systems on and within 200 ft. of the parcel to be subdivided 29. X Show topographical data with 2 or 5 ft. contours on initial submission

30 Indicate any reference to a previous s date and previous lot number	ubdivision, i.e. filed map number,
31X If a private road, Town Board approve the plan that no town services will be paspecs) is to be furnished and installed	<u>-</u> :
32X Number of acres to be cleared or time	per harvested
33. $\underline{N/A}$ Estimated or known cubic yards of m from the site	aterial to be excavated and removed
34. N/A Estimated or known cubic yards of fi	ll required
35X The amount of grading expected or k to readiness	nown to be required to bring the site
36. N/A Type and amount of site preparation strip of wetlands or within the Critical in sq. ft. or cubic yards.	
37. N/A Any amount of site preparation within course on the site. Please explain in sq.	
38List of property owners within 500 fee attached statement).	t of all parcels to be developed (see
The plan for the proposed subdivision or site I this checklist.	nas been prepared in accordance with
Bv:	JONATHAN CELLA, P.E.
- y ·	Licensed Professional
Dat	e:
This list is designed to be a guide ONLY. The may require additional notes or revisions prio	
Prepared (insert date):	

STATEMENT TO APPLICANTS

RE: TOWN OF NEWBURGH CLEARING AND GRADING LAW

The Town of Newburgh Clearing and Grading Control Law requires a separate permit for most site preparation activities, including clearing, grading, tree cutting, excavating and filling. Site preparation activities performed following site plan or subdivision approval by the Planning Board may by exempt from the permit application, public hearing, fee and bonding requirements of the law provided the subdivision or site plan application has been reviewed for conformance with the clearing and grading law and the approval conditioned on compliance with the standards set forth in the law. Completion of the attached form will enable the Planning Board to review your application for conformance with the law's requirements. In the event it is not completed you many be required to apply for a separated permit for your site preparation activities. A sediment and erosion control plan and a plan showing the areas to be cleared, filled, graded or subjected to tree cutting, the types of vegetation affected and the proposed disposition of the destroyed vegetation must accompany the form. A SEQRA long form or full EAF should be utilized to discuss any environmental impacts and must accompany the application.

TOWN OF NEWBURGH APPLICATION FOR CLEARING AND GRADING

Name of applicant: N/A	
Name of owner on premises:	
Address of owner:	
Telephone number of owner:	
Telephone number of applicant:	
State whether applicant is owner, les	ssee, agent, architect, engineer or contractor:
Location of land on which proposed	work will be done:
Section: Block:	Lot: Sub. Div.:
Zoning District of Property:	Size of Lot:
Area of lot to be cleared or graded:	
Proposed completion of date:	
Name of contractor/agent, if differen	nt than owner:
Address:	
Telephone number:	
Date of Planning Board Approval:	(if required
I hereby agree to hold the Town of N	Newburgh harmless from any claims arising
from the proposed activity.	
Signature of owner:	Date:
Signature of applicant (if different t	han owner):
TOWN ACTION:	
Examined:	20
Approved:	
Disapproved.	20

FEE LAW SUMMARY

PENDING APPLICATIONS

All applicants with matters pending before the Planning Board as of the effective date of this local law shall be required to post as escrow in the manner and upon the terms and conditions set forth below:

- (a) The Planning Board, in consultation with the applicant, shall compute the amount of the escrow to be posted with the Town. Such amount shall be reasonably related to the costs attendant to the Town's review of the application as of the effective date of this local law. Under no circumstances shall the escrow include amounts attributable to any costs incurred by the Town prior to the effective date of this local law.
- (b) Once computed and established by Resolution of the Planning Board, the applicant shall, within fifteen (15) days of said resolution, post escrow fees with the Secretary of the Planning Board. Failure to deliver the said escrow fees may result in delay of the further processing of the application.

SEVERABILITY

In the event a court of law determined that any provision of this chapter is unenforceable, then only that provision shall be affected and all other provisions shall be fully enforceable.

EFFECTIVE DATE:

This local law shall take effect immediately upon filing in the Office of the Secretary of State.

FEE ACKNOWLEDGEMENT

The town of Newburgh Municipal Code sets forth the schedule of fees for applications to the Planning Board. The signing of this application indicates your acknowledgement of responsibility for payment of these fees to the Planning Board for review of this application, including, but not limited to escrow fees for professional services (planner/consultant, engineering, legal), public hearing and site inspection. Applicant's submissions and resubmissions are not complete and will not be considered by the planning board or placed upon its agenda unless all outstanding fees have been paid. Fees incurred after the stamping of plans will remain the responsibility of the applicant prior to approval of a building permit or certificate of occupancy. Fee schedules are available from the Planning Board Secretary and are on the Town's website.

JOHN AND CARMEN HAMMOND
APPLICANT'S NAME (printed)
APPLICANTS SIGNATURE
DATE
DATE

Note: if the property abuts and has access to a County or State Highway or road, the following information must be place on the subdivision map: entrance location, entrance profile, sizing of drainage pipe (minimum length of pipe to be twenty-four (24) feet).

PROXY

(OWNER)JOHN AND CARMEN HAMMOND	DEPOSES AND SAYS THAT HE/SHE
RESIDES AT 6-14 MADRE CRISTO, NEV	WBURGH, NEW YORK 12550
IN THE COUNTY OFORANGE COUN	TTY
AND STATE OFNEW YORK	
AND THAT HE/SHE IS THE OWNER	IN FEE OF
CRONK ROAD (S/B/L:1-1-63.23)	
WHICH IS THE PREMISES DESCRIB	
APPLICATION AS DESCRIBED THE	REIN TO THE TOWN OF NEWBURGH
PLANNING BOARD ANDJONATHAN	N CELLA, P.E. IS AUTHORIZED
TO REPRESENT THEM AT MEETING	GS OF SAID BOARD.
DATED:	
	OWNERS SIGNATURE
	OWNERS NAME (printed)
	WALLES OF CACON WALLES
NAMES OF ADDITIONAL REPRESENTATIVES	WITNESS' SIGNATURE
REI RESERTATIVES	WITNESS' NAME (printed)

PLANNING BOARD DISCLAIMER STATEMENT TO APPLICANTS

The applicant is advised that the Town of Newburgh Municipal Code, which contains the Town's Zoning Law, is subject to amendment. Submission of an application to this Board does not grant the applicant any right to continued review under the Code's current standards and requirements. It is possible that the applicant will be required to meet changed standards or new Code requirements made while the application is pending.

An approval by this Board does not constitute permission, nor grant any right to connect to or use municipal services such as sewer, water or roads. It is the applicant's responsibility to apply for and obtain the Town of Newburgh and other agency approvals not within this Board's authority to grant.

The applicant hereby acknowledges, consents, and agrees to the above.

	JOHN AND CARMEN HAMMOND
DATED	APPLICANT'S NAME (printed)
	APPLICANT'S SIGNATURE

<u>DISCLOSURE ADDENDUM STATEMENT TO APPLICATION,</u> <u>PETITION AND REQUEST</u>

Mindful of the provisions of Section 809 of the General Municipal Law of the State of New York, and of the Penal provisions thereof as well, the undersigned applicant states that no State Officer, Officer or Employee of the Town of Newburgh, or Orange County, has any interest, financial or otherwise, in this application or with, or in the applicant as defined in said Statute, except the following person or persons who is or are represented to have only the following type of interest, in the nature and to the extent hereinafter indicated:

X	NONE
	NAME, ADDRESS, RELATIONSHIP OR INTEREST (financial or otherwise)
	s disclosure addendum statement is annexed to and made a part of the petition,
	and request made by the undersigned applicant to the following Board or he Town of Newburgh.
X	TOWN BOARD PLANNING BOARD ZONING BOARD OF APPEALS ZONING ENFORCEMENT OFFICER BUILDING INSPECTOR OTHER
	JOHN AND CARMEN HAMMOND
DA	ATED INDIVIDUAL APPLICANT
	CORPORATE OR PARTNERSHIP APPLICANT
	BY:
	(Pres.) (Partner) (Vice-Pres.) (Sec.) (Treas.)

AGRICULTURAL NOTE

(Required to be placed on all plans where property lies within 500 feet of land in active agricultural production or operation)

Property adjacent to lots (1) is in active agricultural operation and production and residents must be aware that such property is protected by New York State "Right to Farm Laws" as regulated by the Department of Agriculture and Markets. From time to time during and prior to the normal growing season land and crops may be sprayed from the ground or by air, manure may be applied, and periodic noise may occur from machinery operation at various times throughout the day. Residents should be aware of this action by the adjacent property owners.

(1) Specific lots adjacent to the active farming area which are impacted shall be inserted in this space.

AGRICULTURAL DATA STATEMENT

(Required pursuant to Agricultural and Markets Law §305-a for applications for site plan approvals, use variances and subdivision approvals that will occur on property within a County Agricultural District containing an active farm operation or on property with boundaries within five hundred feet of an active farm operation located in a County Agricultural District)

ARCHITECTURAL REVIEW

The Town of Newburgh Planning Board had been authorized to act as the Architectural Review Board for all: site plans, projects involving ten or more dwelling units, and any construction that would affect the character of a neighborhood under Section §185-59 of the Town Code (Zoning Law).

In order to perform this task, at some point prior to final approval, the applicant shall provide the Planning Board with elevations of buildings for all sides and a written (separately or on drawings) description of the materials, colors and textures to be used in construction. Plans shall also include topographical information and any screening of portions of the buildings, either existing or proposed.

Samples of the material and colors to be used shall either be submitted to the Planning Board or brought to the meeting at which architectural review will be discussed.

ARCHITECTURAL REVIEW FORM TOWN OF NEWBURGH PLANNING BOARD

N/A	
DATE:	
NAME	OF PROJECT:
The app	licant is to submit in writing the following items prior to signing of the site
plans.	
EXTER	IOR FINISH (skin of the building):
	Type (steel, wood, block, split block, etc.)
COLOF	R OF THE EXTERIOR OF BUILDING:
ACCEN	TTTRIM:
	Location:
	Color:
	Type (material):
PARAP	ET (all roof top mechanicals are to be screened on all four sides):
ROOF:	
	Type (gabled, flat, etc.):
	Material (shingles, metal, tar & sand, etc.):
	Color

WINDO	DWS/SHUTTERS:
	Color (also trim if different):
	Type:
DOORS	S:
	Color:
	Type (if different than standard door entrée):
SIGN:	
	Color:
	Material:
	Square footage of signage of site:
Please p	orint name and title (owner, agent, builder, superintendent of job, etc.)
Signatu	re

LIST OF ADJACENT PROPERTY OWNERS

Within ten business days following the applicant's first appearance before the Planning Board, the applicant shall forward a letter prepared by the Planning Board or an authorized agent of the Planning Board to all property owners within 500 feet of the land involved in the application, as the names of such owners appear on the last completed assessment roll of the Town, notifying the property owners of the receipt of the plat and application, by first class mail. **The list of property owners shall be provided to the applicant from the Planning Board, through the Town Assessor's office.** The applicant shall thereafter submit a duly executed, notarized affidavit of mailing to the Planning Board. Further appearances before the Planning Board shall be prohibited until an affidavit meeting the requirements has been delivered. In the event a modification to an application proposes an increase in the number of lots or the relocation of a proposed road or drainage basin to a location adjacent to an adjoining property, then a supplementary letter shall be required to be forwarded in the same manner advising of the modification.

Full Environmental Assessment Form Part 1 - Project and Setting

Instructions for Completing Part 1

Part 1 is to be completed by the applicant or project sponsor. Responses become part of the application for approval or funding, are subject to public review, and may be subject to further verification.

Complete Part 1 based on information currently available. If additional research or investigation would be needed to fully respond to any item, please answer as thoroughly as possible based on current information; indicate whether missing information does not exist, or is not reasonably available to the sponsor; and, when possible, generally describe work or studies which would be necessary to update or fully develop that information.

Applicants/sponsors must complete all items in Sections A & B. In Sections C, D & E, most items contain an initial question that must be answered either "Yes" or "No". If the answer to the initial question is "Yes", complete the sub-questions that follow. If the answer to the initial question is "No", proceed to the next question. Section F allows the project sponsor to identify and attach any additional information. Section G requires the name and signature of the applicant or project sponsor to verify that the information contained in Part 1 is accurate and complete.

A. Project and Applicant/Sponsor Information.

Name of Action or Project:			
Project Location (describe, and attach a general location map):			
Brief Description of Proposed Action (include purpose or need):			
Name of Applicant/Sponsor:	Telephone:		
Tunic of Applicant Sponsor.			
	E-Mail:		
Address:			
Addicss.			
City/PO:	State:	Zip Code:	
City/1 O.	State.	Zip code.	
Project Contact (if not same as sponsor; give name and title/role):	Telephone:		
Troject Contact (ii not same as sponson, give name and track total).			
	E-Mail:		
Address:	L		
Audicos.			
CI. TO	Lac	7' 0 1	
City/PO:	State:	Zip Code:	
Property Owner (if not same as sponsor):	Telephone:		
	E-Mail:		
	L-Man.		
Address:			
City/PO:	State:	Zip Code:	
		_	

B. Government Approvals

B. Government Approvals, Funding, or Sport assistance.)	nsorship. ("Funding" includes grants, loans, ta	x relief, and any other	forms of financial
Government Entity	If Yes: Identify Agency and Approval(s) Required	Applicati (Actual or p	
a. City Counsel, Town Board, ☐ Yes ☐ No or Village Board of Trustees			
b. City, Town or Village ☐ Yes ☐ No Planning Board or Commission			
c. City, Town or ☐ Yes ☐ No Village Zoning Board of Appeals			
d. Other local agencies □ Yes □ No			
e. County agencies □ Yes □ No			
f. Regional agencies □ Yes □ No			
g. State agencies □ Yes □ No			
h. Federal agencies □ Yes □ No			
i. Coastal Resources.i. Is the project site within a Coastal Area, or	or the waterfront area of a Designated Inland W	aterway?	□ Yes □ No
ii. Is the project site located in a communityiii. Is the project site within a Coastal Erosion	with an approved Local Waterfront Revitalizat Hazard Area?	ion Program?	□ Yes □ No □ Yes □ No
C. Planning and Zoning			
C.1. Planning and zoning actions.			
 Will administrative or legislative adoption, or an only approval(s) which must be granted to enable If Yes, complete sections C, F and G. If No, proceed to question C.2 and con 		-	□ Yes □ No
C.2. Adopted land use plans.	· · · · · · · · · · · · · · · · · · ·		
a. Do any municipally- adopted (city, town, vill where the proposed action would be located?		include the site	□ Yes □ No
If Yes, does the comprehensive plan include spewould be located?		roposed action	□ Yes □ No
b. Is the site of the proposed action within any l Brownfield Opportunity Area (BOA); design or other?) If Yes, identify the plan(s):	ocal or regional special planning district (for exated State or Federal heritage area; watershed r		□ Yes □ No
c. Is the proposed action located wholly or part or an adopted municipal farmland protection If Yes, identify the plan(s):		oal open space plan,	□ Yes □ No

C.3. Zoning	
a. Is the site of the proposed action located in a municipality with an adopted zoning law or ordinance. If Yes, what is the zoning classification(s) including any applicable overlay district?	□ Yes □ No
b. Is the use permitted or allowed by a special or conditional use permit?	□ Yes □ No
c. Is a zoning change requested as part of the proposed action?	□ Yes □ No
If Yes, i. What is the proposed new zoning for the site?	
C.4. Existing community services.	
a. In what school district is the project site located?	
b. What police or other public protection forces serve the project site?	
c. Which fire protection and emergency medical services serve the project site?	
d. What parks serve the project site?	
D. Project Details	
D.1. Proposed and Potential Development	
a. What is the general nature of the proposed action (e.g., residential, industrial, commercial, recreational; if mixed components)?	l, include all
b. a. Total acreage of the site of the proposed action? acres	
b. Total acreage to be physically disturbed? acres c. Total acreage (project site and any contiguous properties) owned	
or controlled by the applicant or project sponsor? acres	
c. Is the proposed action an expansion of an existing project or use? i. If Yes, what is the approximate percentage of the proposed expansion and identify the units (e.g., acres, miles square feet)? % Units:	☐ Yes ☐ No , housing units,
square feet)? % Units: d. Is the proposed action a subdivision, or does it include a subdivision?	□ Yes □ No
If Yes, i. Purpose or type of subdivision? (e.g., residential, industrial, commercial; if mixed, specify types)	
ii. Is a cluster/conservation layout proposed?iii. Number of lots proposed?	□ Yes □ No
iv. Minimum and maximum proposed lot sizes? Minimum Maximum	
 e. Will the proposed action be constructed in multiple phases? i. If No, anticipated period of construction: months ii. If Yes: 	□ Yes □ No
 Total number of phases anticipated Anticipated commencement date of phase 1 (including demolition) month year Anticipated completion date of final phase month year Generally describe connections or relationships among phases, including any contingencies where progred determine timing or duration of future phases: 	

	t include new resid				□ Yes □ No
If Yes, show num	bers of units propo				
	One Family	Two Family	Three Family	Multiple Family (four or more)	
Initial Phase					
At completion					
of all phases					
D 4	1 1 1	• • • • •	1	1	- 77 - 77
	osed action include	new non-residentia	al construction (inclu	iding expansions)?	□ Yes □ No
If Yes,	of structures				
ii Dimensions (in feet) of largest p	ronosed structure:	height:	width; andlength	
iii. Approximate	extent of building s	space to be heated	or cooled:	square feet	
				I result in the impoundment of any	□ Yes □ No
				result in the impoundment of any agoon or other storage?	⊔ res ⊔ No
If Yes,	s creation of a water	suppry, reservoir,	, pond, lake, waste ia	igoon of other storage:	
	impoundment:				
ii. If a water imp	impoundment:oundment, the prince	cipal source of the	water:	☐ Ground water ☐ Surface water stream	s □ Other specify:
iii. If other than w	vater, identify the ty	pe of impounded/o	contained liquids and	d their source.	
iv. Approximate	size of the proposed	d impoundment.	Volume:	million gallons; surface area:	acres
v. Dimensions o	f the proposed dam	or impounding str	ucture:	height; length	
				ructure (e.g., earth fill, rock, wood, conc	rete):
D.2. Project Op	erations				
			ning on Anadaina da	i	D Van D Na
				uring construction, operations, or both? or foundations where all excavated	□ Yes □ No
materials will r		mon, grading or in	stanation of utilities	or foundations where all excavated	
If Yes:	cmam onsite)				
	rnose of the excava	tion or dredging?			
				be removed from the site?	·
	at duration of time?				
				ged, and plans to use, manage or dispose	of them.
iv. Will there be	onsite dewatering of	or processing of ex	cavated materials?		□ Yes □ No
v What is the to	ital area to be dredge	ed or excavated?		_acres	
vi What is the m	avimum area to be	worked at any one	time?	acres	
		•		feet	
	vation require blast		n dreaging.	icct	□ Yes □ No
				crease in size of, or encroachment	□ Yes □ No
•	ng wetland, waterbo	ody, shoreline, bea	ch or adjacent area?		
If Yes:	.1 1 . 1 . 1	1.1	CC 4 1 /1		
				vater index number, wetland map number	
description):					

ii. Describe how the proposed action would affect that waterbody or wetland, e.g. excavation, fill, placem alteration of channels, banks and shorelines. Indicate extent of activities, alterations and additions in sq	
iii. Will the proposed action cause or result in disturbance to bottom sediments? If Yes, describe:	Yes □ No
<i>iv</i> . Will the proposed action cause or result in the destruction or removal of aquatic vegetation? If Yes:	□ Yes □ No
acres of aquatic vegetation proposed to be removed:	
expected acreage of aquatic vegetation remaining after project completion:	
• purpose of proposed removal (e.g. beach clearing, invasive species control, boat access):	
proposed method of plant removal:	
if chemical/herbicide treatment will be used, specify product(s):	
v. Describe any proposed reclamation/mitigation following disturbance:	
. Will the proposed action use, or create a new demand for water?	□ Yes □ No
Yes:	
i. Total anticipated water usage/demand per day: gallons/day	
ii. Will the proposed action obtain water from an existing public water supply?	□ Yes □ No
Yes:	
Name of district or service area:	
Does the existing public water supply have capacity to serve the proposal? Let be a principle of the principle of the proposal.	□ Yes □ No
• Is the project site in the existing district?	□ Yes □ No
Is expansion of the district needed?	□ Yes □ No
Do existing lines serve the project site? Will be a serve the project site?	□ Yes □ No
ii. Will line extension within an existing district be necessary to supply the project? Yes:	□ Yes □ No
Describe extensions or capacity expansions proposed to serve this project:	
Source(s) of supply for the district:	
iv. Is a new water supply district or service area proposed to be formed to serve the project site? Yes:	□ Yes □ No
Applicant/sponsor for new district:	
Date application submitted or anticipated:	
Proposed source(s) of supply for new district:	
v. If a public water supply will not be used, describe plans to provide water supply for the project:	
vi. If water supply will be from wells (public or private), what is the maximum pumping capacity:	_ gallons/minute.
. Will the proposed action generate liquid wastes?	□ Yes □ No
Yes:	
i. Total anticipated liquid waste generation per day: gallons/day	11 . 1
ii. Nature of liquid wastes to be generated (e.g., sanitary wastewater, industrial; if combination, describe a approximate volumes or proportions of each):	
approximate volumes of proportions of each).	
i. Will the proposed action use any existing public wastewater treatment facilities? If Yes:	□ Yes □ No
Name of wastewater treatment plant to be used:	
Name of district:	
 Does the existing wastewater treatment plant have capacity to serve the project? 	□ Yes □ No
 Is the project site in the existing district? 	□ Yes □ No
 Is expansion of the district needed? 	□ Yes □ No

Do existing sewer lines serve the project site?	□ Yes □ No
• Will a line extension within an existing district be necessary to serve the project?	□ Yes □ No
If Yes:	
Describe extensions or capacity expansions proposed to serve this project:	
iv. Will a new wastewater (sewage) treatment district be formed to serve the project site?	□ Yes □ No
If Yes:	
Applicant/sponsor for new district:	
Date application submitted or anticipated:	
What is the receiving water for the wastewater discharge?	
v. If public facilities will not be used, describe plans to provide wastewater treatment for the project, including speci	fying proposed
receiving water (name and classification if surface discharge or describe subsurface disposal plans):	
vi. Describe any plans or designs to capture, recycle or reuse liquid waste:	
e. Will the proposed action disturb more than one acre and create stormwater runoff, either from new point sources (i.e. ditches, pipes, swales, curbs, gutters or other concentrated flows of stormwater) or non-point	□ Yes □ No
sources (i.e. thenes, pipes, swales, curbs, guiters of other concentrated flows of stormwater) of non-point source (i.e. sheet flow) during construction or post construction?	
If Yes:	
i. How much impervious surface will the project create in relation to total size of project parcel?	
Square feet or acres (impervious surface)	
Square feet or acres (parcel size)	
ii. Describe types of new point sources.	
iii. Where will the stormwater runoff be directed (i.e. on-site stormwater management facility/structures, adjacent pr groundwater, on-site surface water or off-site surface waters)?	
If to surface waters, identify receiving water bodies or wetlands:	
Will stormwater runoff flow to adjacent properties?	□ Yes □ No
<i>iv.</i> Does the proposed plan minimize impervious surfaces, use pervious materials or collect and re-use stormwater?	□ Yes □ No
f. Does the proposed action include, or will it use on-site, one or more sources of air emissions, including fuel	□ Yes □ No
combustion, waste incineration, or other processes or operations?	
If Yes, identify: i. Mobile sources during project operations (e.g., heavy equipment, fleet or delivery vehicles)	
i. Woone sources during project operations (e.g., neavy equipment, freet of derivery vehicles)	
ii. Stationary sources during construction (e.g., power generation, structural heating, batch plant, crushers)	
iii. Stationary sources during operations (e.g., process emissions, large boilers, electric generation)	
g. Will any air emission sources named in D.2.f (above), require a NY State Air Registration, Air Facility Permit,	□ Yes □ No
or Federal Clean Air Act Title IV or Title V Permit?	
If Yes:	
i. Is the project site located in an Air quality non-attainment area? (Area routinely or periodically fails to meet	\square Yes \square No
ambient air quality standards for all or some parts of the year)	
ii. In addition to emissions as calculated in the application, the project will generate:	
•Tons/year (short tons) of Carbon Dioxide (CO ₂)	
•Tons/year (short tons) of Nitrous Oxide (N ₂ O)	
•Tons/year (short tons) of Perfluorocarbons (PFCs)	
•Tons/year (short tons) of Sulfur Hexafluoride (SF ₆)	
•Tons/year (short tons) of Carbon Dioxide equivalent of Hydroflourocarbons (HFCs)	
 Tons/year (short tons) of Hazardous Air Pollutants (HAPs) 	

h. Will the proposed action generate or emit methane (including, but not limited to, sewage treatment plants, landfills, composting facilities)? If Yes:		□ Yes □ No
i. Estimate methane generation in tons/year (metric):ii. Describe any methane capture, control or elimination me electricity, flaring):	easures included in project design (e.g., combustion to go	enerate heat or
i. Will the proposed action result in the release of air polluta quarry or landfill operations? If Yes: Describe operations and nature of emissions (e.g., die action).		□ Yes □ No
 j. Will the proposed action result in a substantial increase in new demand for transportation facilities or services? If Yes: i. When is the peak traffic expected (Check all that apply): □ Randomly between hours of	: □ Morning □ Evening □ Weekend	□ Yes □ No
 iii. Parking spaces: Existing	g? sting roads, creation of new roads or change in existing available within ½ mile of the proposed site? ortation or accommodations for use of hybrid, electric	Yes No
 k. Will the proposed action (for commercial or industrial profor energy? If Yes: i. Estimate annual electricity demand during operation of the project other): iii. Anticipated sources/suppliers of electricity for the project other): iiii. Will the proposed action require a new, or an upgrade, to 	he proposed action: et (e.g., on-site combustion, on-site renewable, via grid/l	□ Yes □ No ocal utility, or □ Yes □ No
Hours of operation. Answer all items which apply. i. During Construction: Monday - Friday: Saturday: Sunday: Holidays:	 ii. During Operations: Monday - Friday:	

m. Will the proposed action produce noise that will exceed existing ambient noise levels during construction,	□ Yes □ No
operation, or both? If yes:	
i. Provide details including sources, time of day and duration:	
	
<i>ii.</i> Will the proposed action remove existing natural barriers that could act as a noise barrier or screen?	□ Yes □ No
Describe:	
n. Will the proposed action have outdoor lighting? If yes:	□ Yes □ No
i. Describe source(s), location(s), height of fixture(s), direction/aim, and proximity to nearest occupied structures:	
<i>ii.</i> Will proposed action remove existing natural barriers that could act as a light barrier or screen?	□ Yes □ No
Describe:	
o. Does the proposed action have the potential to produce odors for more than one hour per day?	□ Yes □ No
If Yes, describe possible sources, potential frequency and duration of odor emissions, and proximity to nearest	
occupied structures:	
p. Will the proposed action include any bulk storage of petroleum (combined capacity of over 1,100 gallons)	□ Yes □ No
or chemical products 185 gallons in above ground storage or any amount in underground storage?	
If Yes:	
i. Product(s) to be stored	
iii. Generally, describe the proposed storage facilities:	
q. Will the proposed action (commercial, industrial and recreational projects only) use pesticides (i.e., herbicides,	□ Yes □ No
insecticides) during construction or operation?	
If Yes:i. Describe proposed treatment(s):	
ii. Will the proposed action use Integrated Pest Management Practices?	□ Yes □ No
r. Will the proposed action (commercial or industrial projects only) involve or require the management or disposal	□ Yes □ No
of solid waste (excluding hazardous materials)? If Yes:	
<i>i.</i> Describe any solid waste(s) to be generated during construction or operation of the facility:	
• Construction: tons per (unit of time)	
• Operation : tons per (unit of time)	
ii. Describe any proposals for on-site minimization, recycling or reuse of materials to avoid disposal as solid waste:Construction:	
Construction.	
• Operation:	
iii. Proposed disposal methods/facilities for solid waste generated on-site:	
Construction:	
Operation:	

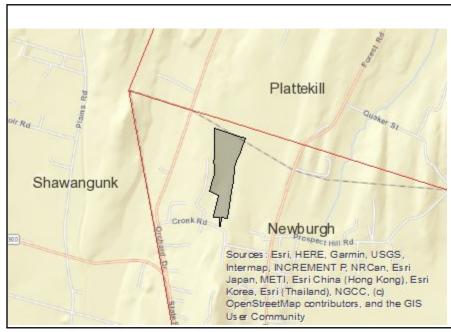
	nanagement facility?	☐ Yes ☐ No
other disposal activities):		
 ii. Anticipated rate of disposal/processing: Tons/month, if transfer or other non-combustion/thermal treatment, or 		
• Tons/hour, if combustion or thermal treatment		
cial generation, treatment	, storage, or disposal of hazard	ous □ Yes □ No
generated, handled or ma	naged at facility:	
azardous wastes or constit	tuents:	
	us constituents:	
		□ Yes □ No
wastes which will not be so	ent to a hazardous waste facilit	y:
ential (suburban) Ru		
Current	Acrossa After	Changa
Current Acreage	Acreage After Project Completion	Change (Acres +/-)
		_
		_
		_
		_
		_
		_
		_
		_
	ombustion/thermal treatment	reatmentyears cial generation, treatment, storage, or disposal of hazard generated, handled or managed at facility: azardous wastes or constituents: ons/month yeling or reuse of hazardous constituents: offsite hazardous waste facility? vastes which will not be sent to a hazardous waste facilit

c. Is the project site presently used by members of the community for public recreation?	
i. If Yes: explain:	□ Yes □ No
d. Are there any facilities serving children, the elderly, people with disabilities (e.g., schools, hospitals, licensed day care centers, or group homes) within 1500 feet of the project site? If Yes, i. Identify Facilities:	□ Yes □ No
e. Does the project site contain an existing dam?	□ Yes □ No
If Yes:	□ Tes □ No
i. Dimensions of the dam and impoundment:	
• Dam height: feet	
• Dam length: feet	
• Surface area: acres	
• Volume impounded: gallons OR acre-feet ii. Dam's existing hazard classification:	
iii. Provide date and summarize results of last inspection:	
f. Has the project site ever been used as a municipal, commercial or industrial solid waste management facility, or does the project site adjoin property which is now, or was at one time, used as a solid waste management facility Yes:	□ Yes □ No lity?
i. Has the facility been formally closed?	□ Yes □ No
If yes, cite sources/documentation:	
<i>ii.</i> Describe the location of the project site relative to the boundaries of the solid waste management facility:	
iii. Describe any development constraints due to the prior solid waste activities:	
g. Have hazardous wastes been generated, treated and/or disposed of at the site, or does the project site adjoin property which is now or was at one time used to commercially treat, store and/or dispose of hazardous waste? If Yes:	□ Yes □ No
g. Have hazardous wastes been generated, treated and/or disposed of at the site, or does the project site adjoin property which is now or was at one time used to commercially treat, store and/or dispose of hazardous waste?	□ Yes □ No
g. Have hazardous wastes been generated, treated and/or disposed of at the site, or does the project site adjoin property which is now or was at one time used to commercially treat, store and/or dispose of hazardous waste? If Yes: i. Describe waste(s) handled and waste management activities, including approximate time when activities occurr	□ Yes □ No
g. Have hazardous wastes been generated, treated and/or disposed of at the site, or does the project site adjoin property which is now or was at one time used to commercially treat, store and/or dispose of hazardous waste? If Yes: i. Describe waste(s) handled and waste management activities, including approximate time when activities occurr h. Potential contamination history. Has there been a reported spill at the proposed project site, or have any remedial actions been conducted at or adjacent to the proposed site?	□ Yes □ No
g. Have hazardous wastes been generated, treated and/or disposed of at the site, or does the project site adjoin property which is now or was at one time used to commercially treat, store and/or dispose of hazardous waste? If Yes: i. Describe waste(s) handled and waste management activities, including approximate time when activities occurr h. Potential contamination history. Has there been a reported spill at the proposed project site, or have any remedial actions been conducted at or adjacent to the proposed site? If Yes: i. Is any portion of the site listed on the NYSDEC Spills Incidents database or Environmental Site	□ Yes □ No
g. Have hazardous wastes been generated, treated and/or disposed of at the site, or does the project site adjoin property which is now or was at one time used to commercially treat, store and/or dispose of hazardous waste? If Yes: i. Describe waste(s) handled and waste management activities, including approximate time when activities occurr the proposed project site, or have any remedial actions been conducted at or adjacent to the proposed site? If Yes: i. Is any portion of the site listed on the NYSDEC Spills Incidents database or Environmental Site Remediation database? Check all that apply:	□ Yes □ No red: □ Yes □ No □ Yes □ No
g. Have hazardous wastes been generated, treated and/or disposed of at the site, or does the project site adjoin property which is now or was at one time used to commercially treat, store and/or dispose of hazardous waste? If Yes: i. Describe waste(s) handled and waste management activities, including approximate time when activities occurr h. Potential contamination history. Has there been a reported spill at the proposed project site, or have any remedial actions been conducted at or adjacent to the proposed site? If Yes: i. Is any portion of the site listed on the NYSDEC Spills Incidents database or Environmental Site	□ Yes □ No red: □ Yes □ No □ Yes □ No
g. Have hazardous wastes been generated, treated and/or disposed of at the site, or does the project site adjoin property which is now or was at one time used to commercially treat, store and/or dispose of hazardous waste? If Yes: i. Describe waste(s) handled and waste management activities, including approximate time when activities occurr remedial actions been conducted at or adjacent to the proposed site? If Yes: i. Is any portion of the site listed on the NYSDEC Spills Incidents database or Environmental Site Remediation database? Check all that apply: Yes - Spills Incidents database	□ Yes □ No red: □ Yes □ No □ Yes □ No
g. Have hazardous wastes been generated, treated and/or disposed of at the site, or does the project site adjoin property which is now or was at one time used to commercially treat, store and/or dispose of hazardous waste? If Yes: i. Describe waste(s) handled and waste management activities, including approximate time when activities occurr h. Potential contamination history. Has there been a reported spill at the proposed project site, or have any remedial actions been conducted at or adjacent to the proposed site? If Yes: i. Is any portion of the site listed on the NYSDEC Spills Incidents database or Environmental Site Remediation database? Check all that apply: Yes - Spills Incidents database Provide DEC ID number(s): Neither database ii. If site has been subject of RCRA corrective activities, describe control measures: iii. Is the project within 2000 feet of any site in the NYSDEC Environmental Site Remediation database?	□ Yes □ No red: □ Yes □ No □ Yes □ No
g. Have hazardous wastes been generated, treated and/or disposed of at the site, or does the project site adjoin property which is now or was at one time used to commercially treat, store and/or dispose of hazardous waste? If Yes: i. Describe waste(s) handled and waste management activities, including approximate time when activities occurr he proposed waste(s) handled and waste management activities, including approximate time when activities occurr he proposed site? If Yes: i. Is any portion of the site listed on the NYSDEC Spills Incidents database or Environmental Site Remediation database? Check all that apply: Yes - Spills Incidents database	□ Yes □ No red: □ Yes □ No □ Yes □ No

v. Is the project site subject to an institutional control limiting property uses?	□ Yes □ No
 If yes, DEC site ID number: Describe the type of institutional control (e.g., deed restriction or easement): 	
 Describe the type of institutional control (e.g., deed restriction or easement): Describe any use limitations: 	
Describe any engineering controls:	
 Will the project affect the institutional or engineering controls in place? 	□ Yes □ No
Explain:	
E.2. Natural Resources On or Near Project Site	
a. What is the average depth to bedrock on the project site? feet	
b. Are there bedrock outcroppings on the project site?	□ Yes □ No
If Yes, what proportion of the site is comprised of bedrock outcroppings?%	
c. Predominant soil type(s) present on project site:	%
	% %
	%
d. What is the average depth to the water table on the project site? Average: feet	
e. Drainage status of project site soils: Well Drained: % of site	
□ Moderately Well Drained:% of site	
□ Poorly Drained% of site	
f. Approximate proportion of proposed action site with slopes: 0-10%: % of site	
□ 10-15%:% of site □ 15% or greater:% of site	
	D.V. D.N.
g. Are there any unique geologic features on the project site? If Yes, describe:	□ Yes □ No
1 200, 400011001	
h. Surface water features.	
i. Does any portion of the project site contain wetlands or other waterbodies (including streams, rivers,	□ Yes □ No
ponds or lakes)?	
ii. Do any wetlands or other waterbodies adjoin the project site?	\square Yes \square No
If Yes to either <i>i</i> or <i>ii</i> , continue. If No, skip to E.2.i.	
iii. Are any of the wetlands or waterbodies within or adjoining the project site regulated by any federal,	□ Yes □ No
state or local agency? iv. For each identified regulated wetland and waterbody on the project site, provide the following information	on.
• Streams: Name Classification	
 Lakes or Ponds: Name Classification 	
Wetlands: Name Approximate Size Wetland No. (if regulated by DEC)	e
• Wetland No. (if regulated by DEC) v. Are any of the above water bodies listed in the most recent compilation of NYS water quality-impaired	□ Yes □ No
waterbodies?	- 1 c s - 110
If yes, name of impaired water body/bodies and basis for listing as impaired:	
i. Is the project site in a designated Floodway?	□ Yes □ No
j. Is the project site in the 100-year Floodplain?	□ Yes □ No
k. Is the project site in the 500-year Floodplain?	□ Yes □ No
1. Is the project site located over, or immediately adjoining, a primary, principal or sole source aquifer?	□ Yes □ No
If Yes: i. Name of aquifer:	
6. I raine of aquiter.	

m. Identify the predominant wildlife species that occupy or use the project site:	
n. Does the project site contain a designated significant natural community? If Yes: i. Describe the habitat/community (composition, function, and basis for designation):	□ Yes □ No
ii. Source(s) of description or evaluation:	
iii. Extent of community/habitat:	
• Currently: acres	
Following completion of project as proposed: acres	
• Gain or loss (indicate + or -): acres	
 o. Does project site contain any species of plant or animal that is listed by the federal government or NYS as endangered or threatened, or does it contain any areas identified as habitat for an endangered or threatened specific species and listing (endangered or threatened): i. Species and listing (endangered or threatened): 	
p. Does the project site contain any species of plant or animal that is listed by NYS as rare, or as a species of special concern?	□ Yes □ No
If Yes: i. Species and listing:	
q. Is the project site or adjoining area currently used for hunting, trapping, fishing or shell fishing? If yes, give a brief description of how the proposed action may affect that use:	□ Yes □ No
E.3. Designated Public Resources On or Near Project Site	
a. Is the project site, or any portion of it, located in a designated agricultural district certified pursuant to Agriculture and Markets Law, Article 25-AA, Section 303 and 304? If Yes, provide county plus district name/number:	□ Yes □ No
b. Are agricultural lands consisting of highly productive soils present? i. If Yes: acreage(s) on project site? ii. Source(s) of soil rating(s):	□ Yes □ No
The second secon	
 c. Does the project site contain all or part of, or is it substantially contiguous to, a registered National Natural Landmark? If Yes: i. Nature of the natural landmark: □ Biological Community □ Geological Feature 	□ Yes □ No
ii. Provide brief description of landmark, including values behind designation and approximate size/extent:	
d. Is the project site located in or does it adjoin a state listed Critical Environmental Area? If Yes: i. CEA name:	□ Yes □ No
ii. Basis for designation:	

e. Does the project site contain, or is it substantially contiguous to, a but which is listed on the National or State Register of Historic Places, of Office of Parks, Recreation and Historic Preservation to be eligible for If Yes:	r that has been determined by the Commission	
i. Nature of historic/archaeological resource: □ Archaeological Site	☐ Historic Building or District	
ii. Name:		
f. Is the project site, or any portion of it, located in or adjacent to an archaeological sites on the NY State Historic Preservation Office (SF		□ Yes □ No
 g. Have additional archaeological or historic site(s) or resources been in If Yes: i. Describe possible resource(s): ii. Basis for identification: 		□ Yes □ No
tt. Dasis for identification.		
h. Is the project site within fives miles of any officially designated and scenic or aesthetic resource? If Yes:	publicly accessible federal, state, or local	□ Yes □ No
i. Identify resource:		
i. Identify resource:ii. Nature of, or basis for, designation (e.g., established highway overletc.):		scenic byway,
iii. Distance between project and resource:n	niles.	
 i. Is the project site located within a designated river corridor under the Program 6 NYCRR 666? If Yes: 		□ Yes □ No
<i>i.</i> Identify the name of the river and its designation:		
ii. Is the activity consistent with development restrictions contained in	6NYCRR Part 666?	□ Yes □ No
F. Additional Information Attach any additional information which may be needed to clarify you	ur project.	
If you have identified any adverse impacts which could be associated measures which you propose to avoid or minimize them.	with your proposal, please describe those im	npacts plus any
G. Verification I certify that the information provided is true to the best of my knowled	edge.	
Applicant/Sponsor Name	Date	
Signature	Title	



Disclaimer: The EAF Mapper is a screening tool intended to assist project sponsors and reviewing agencies in preparing an environmental assessment form (EAF). Not all questions asked in the EAF are answered by the EAF Mapper. Additional information on any EAF question can be obtained by consulting the EAF Workbooks. Although the EAF Mapper provides the most up-to-date digital data available to DEC, you may also need to contact local or other data sources in order to obtain data not provided by the Mapper. Digital data is not a substitute for agency determinations.



B.i.i [Coastal or Waterfront Area]	No
B.i.ii [Local Waterfront Revitalization Area]	No
C.2.b. [Special Planning District]	Digital mapping data are not available or are incomplete. Refer to EAF Workbook.
E.1.h [DEC Spills or Remediation Site - Potential Contamination History]	Digital mapping data are not available or are incomplete. Refer to EAF Workbook.
E.1.h.i [DEC Spills or Remediation Site - Listed]	Digital mapping data are not available or are incomplete. Refer to EAF Workbook.
E.1.h.i [DEC Spills or Remediation Site - Environmental Site Remediation Database]	Digital mapping data are not available or are incomplete. Refer to EAF Workbook.
E.1.h.iii [Within 2,000' of DEC Remediation Site]	No
E.2.g [Unique Geologic Features]	No
E.2.h.i [Surface Water Features]	Yes
E.2.h.ii [Surface Water Features]	Yes
E.2.h.iii [Surface Water Features]	Yes - Digital mapping information on local and federal wetlands and waterbodies is known to be incomplete. Refer to EAF Workbook.
E.2.h.iv [Surface Water Features - Wetlands Name]	Federal Waters, NYS Wetland
E.2.h.iv [Surface Water Features - Wetlands Size]	NYS Wetland (in acres):38.3
E.2.h.iv [Surface Water Features - DEC Wetlands Number]	NB-30
E.2.h.v [Impaired Water Bodies]	No
E.2.i. [Floodway]	No
E.2.j. [100 Year Floodplain]	Yes
E.2.k. [500 Year Floodplain]	No

E.2.I. [Aquifers]	No
E.2.n. [Natural Communities]	Yes
E.2.n.i [Natural Communities - Name]	Red Maple-Hardwood Swamp
E.2.n.i [Natural Communities - Acres]	1460.0
E.2.o. [Endangered or Threatened Species]	No
E.2.p. [Rare Plants or Animals]	No
E.3.a. [Agricultural District]	No
E.3.c. [National Natural Landmark]	No
E.3.d [Critical Environmental Area]	No
E.3.e. [National or State Register of Historic Places or State Eligible Sites]	Digital mapping data are not available or are incomplete. Refer to EAF Workbook.
E.3.f. [Archeological Sites]	No
E.3.i. [Designated River Corridor]	No

To: Town of Newburgh Planning Board
John P. Ewasutyn, Chairman, and Planning Board Members
308 Gardnertown Road
Newburgh, New York 12550

Re.: Initial Submission for

Town of Newburgh Planning Board Proj. No. 2020-08 Proposed Minor Residential Subdivision for John and Carmen Hammond

Cronk Road (S/B/L: 1-1-63.23), Town of Newburgh, Orange County, New York

Dear Chairman and Planning Board Members:

Enclosed please find plans and Planning Board application package for the above referenced project. The subject parcel lies on the northern side of Cronk Road, with the frontage of the subject property lying between 57 and 65 Cronk Road.

- 1. The subject parcel is a total of 44.9 acres and in the AR Zoning District.
- 2. The property touches the Orange/Ulster County Boundary along the subject property's Northeast corner.
- 3. The subject parcel includes both NYSDEC and federal wetlands. Neither of these wetlands, including their buffers, will be disturbed. The submitted documents include a wetland delineation that has been signed by the NYSDEC.
- 4. There are a total of five (5) proposed residential building lots of which three (3) lots will be for single family residences and two (2) lots will be for two family residences. All lots meet bulk zoning requirements. As two (2) lots are more than 5 acres the subdivision is considered a minor subdivision and OCDH approval is not required.
- 5. The lots will be accessed by a proposed private road with a total length of approximately 650+/-linear feet. This road has been designed to Town standards for a private road, including cross section, slopes, etc..
- 6. All lots will be serviced by individual onsite wells and sewage disposal systems.
- 7. The submitted plans also include an Erosion and Sedimentation Control Plan which show that a total 4.8 acres will be disturbed, and therefore this erosion and sedimentation control plans serves as the SWPPP for this project.
- 8. Project plans include all required road and site grading, SDS designs, well locations, etc. required for construction of the road and all lots on this project.

Proposed Minor Residential Subdivision for John and Carmen Hammond

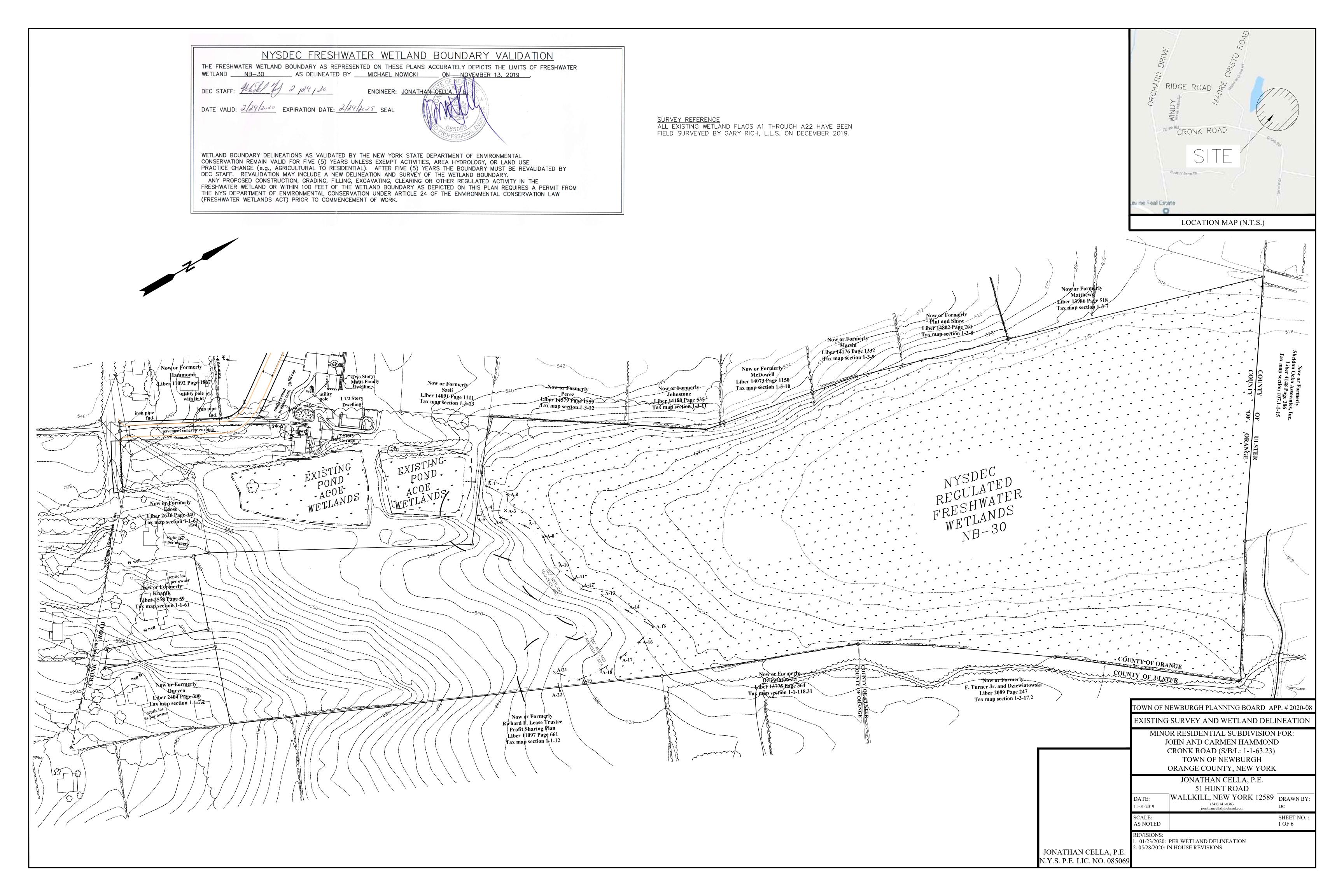
Cronk Road (S/B/L: 1-1-63.23), Town of Newburgh, Orange County, N.Y. Page 1 of 2

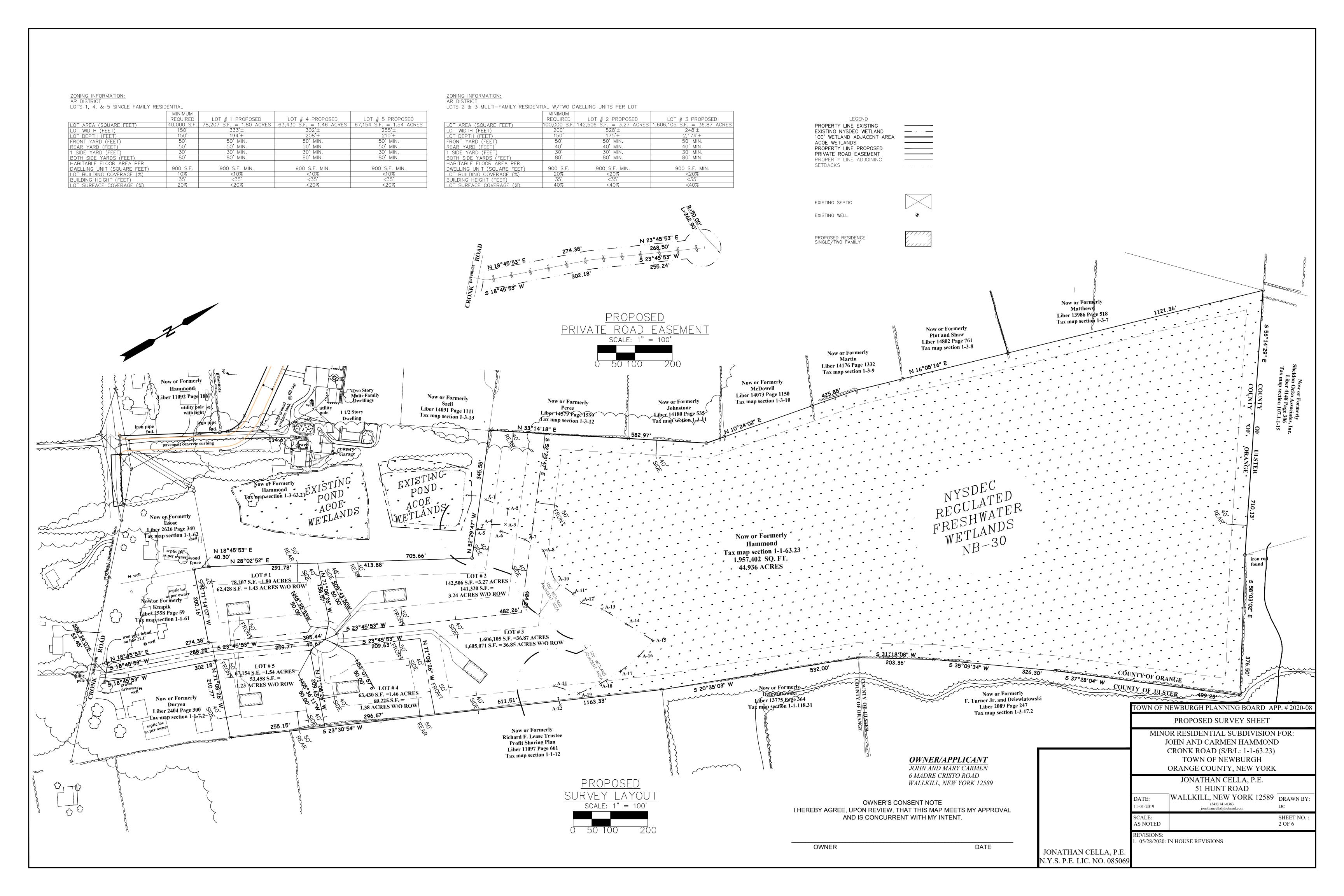
At this time we respectfully request that the submitted material be review	ed and the application
be considered for the next available Town of Newburgh Planning Board agenda.	Please do not hesitate to
contact me with any questions or concerns related to this matter. Thank you.	

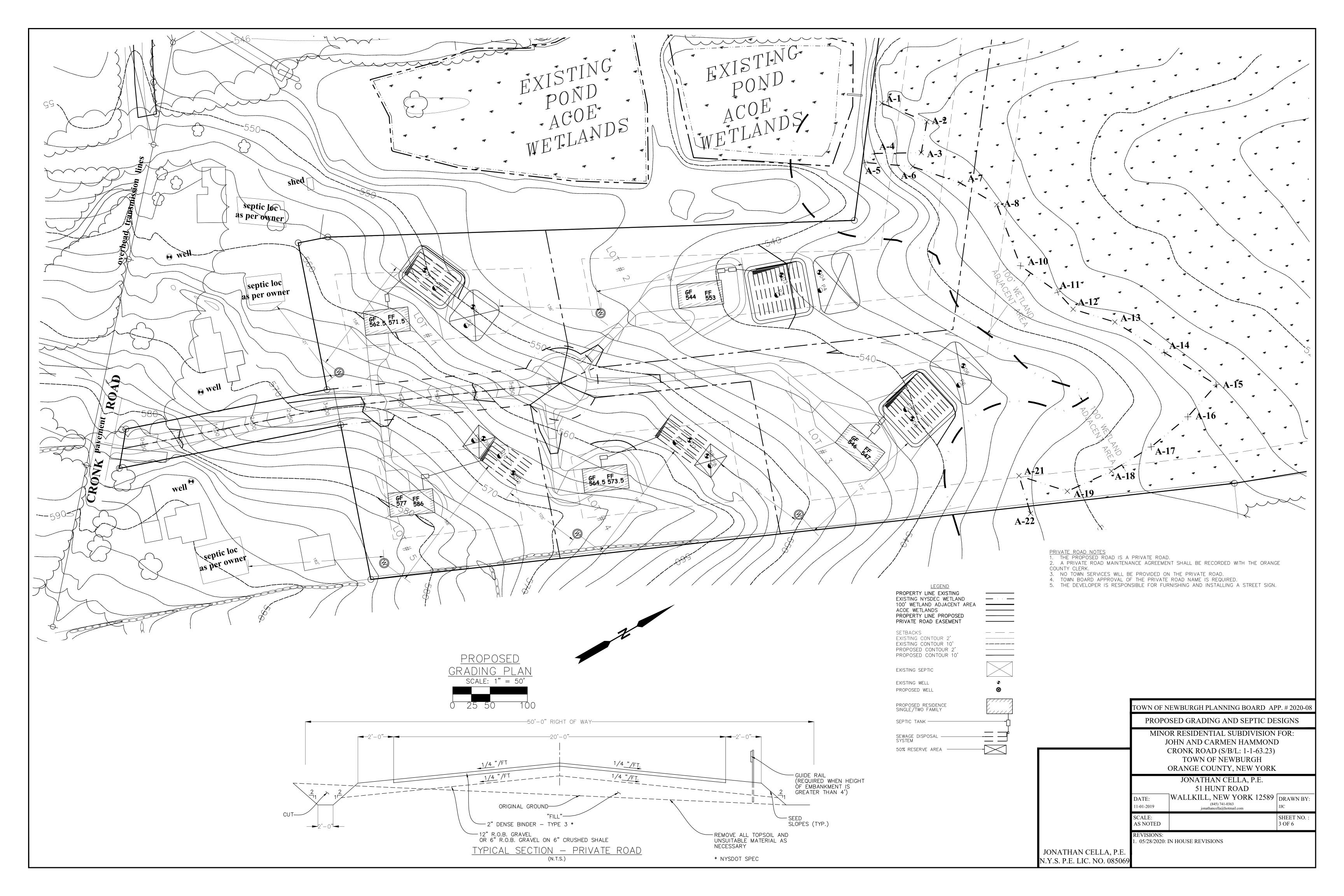
Sincerely:

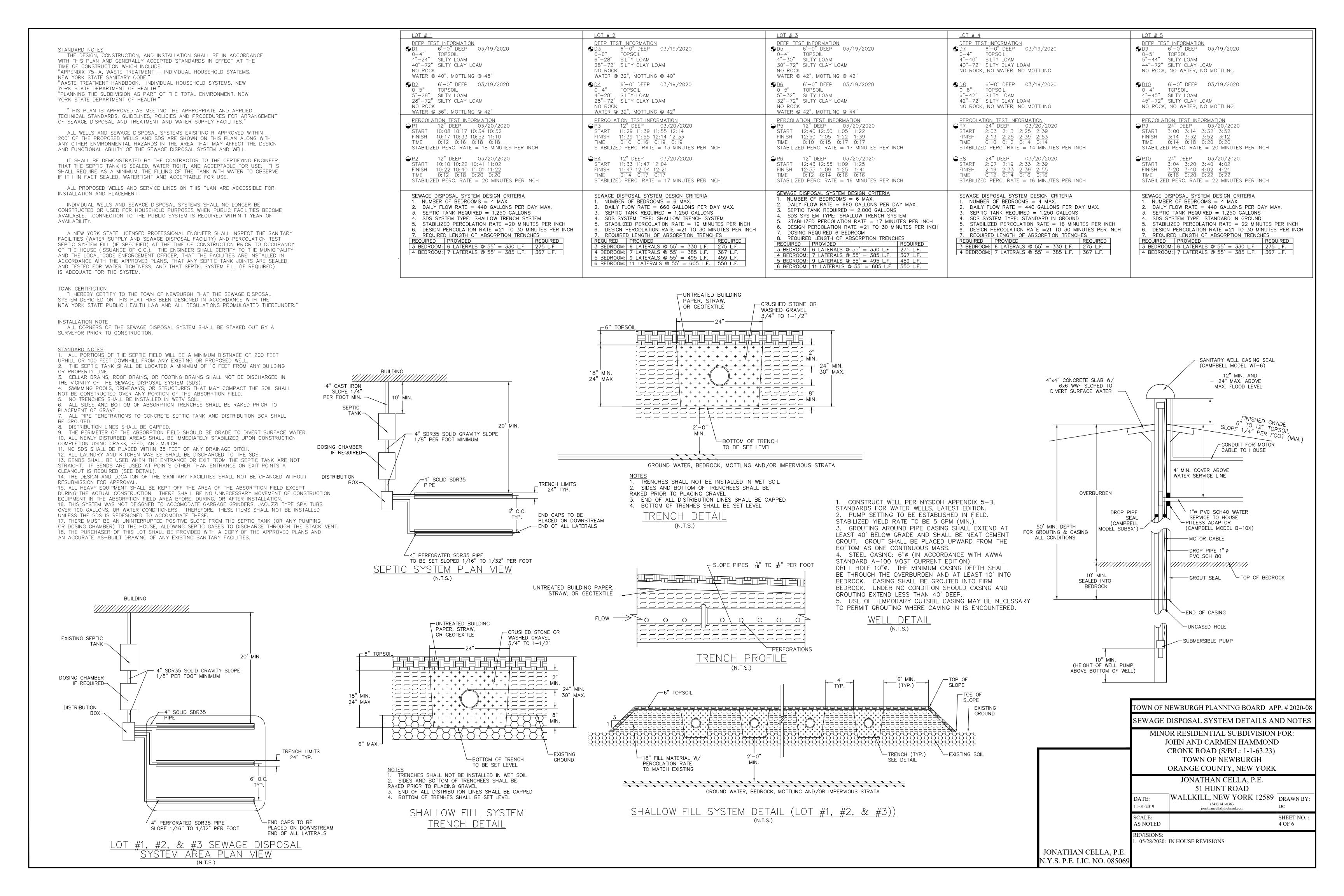
Jonathan Cella, P.E.
Project Engineer
51 Hunt Road, Wallkill, New York 12589
845-741-0363, jonathancella@hotmail.com

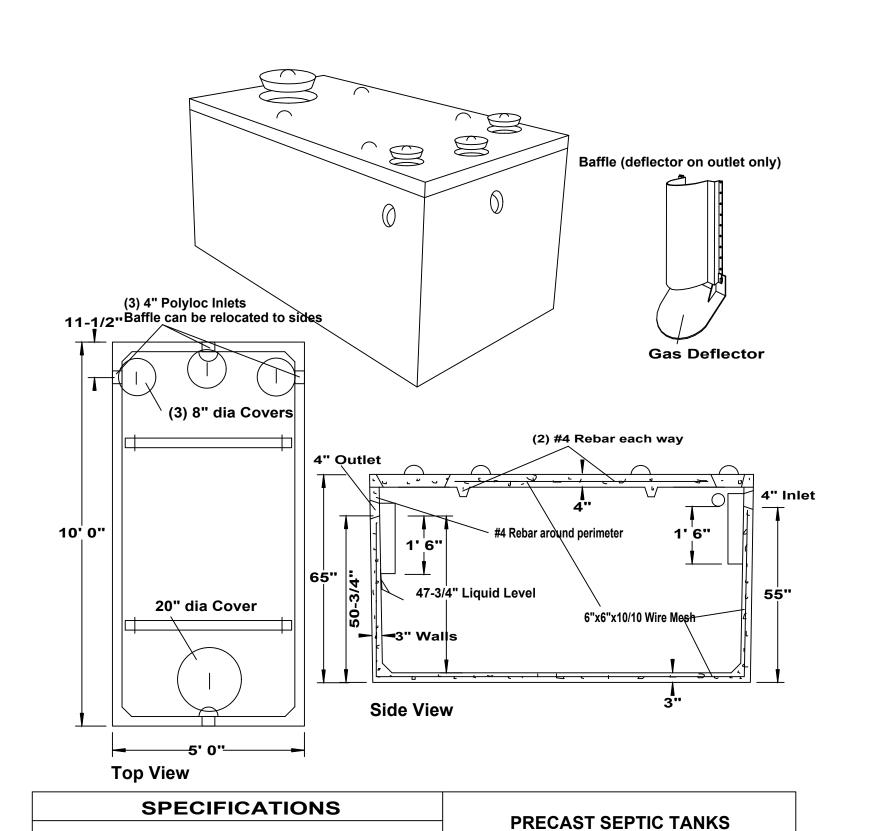
Town of Newburgh, Orange County, N.Y.













Reinforcement: #4 Rebar, 6x6x10ga. WWM

Construction Joint: Butyl Rubber Sealant

Pipe Connection: Polylok Seal (patented)

Air Entrainment: 5%

Weight = 9,500 lbs

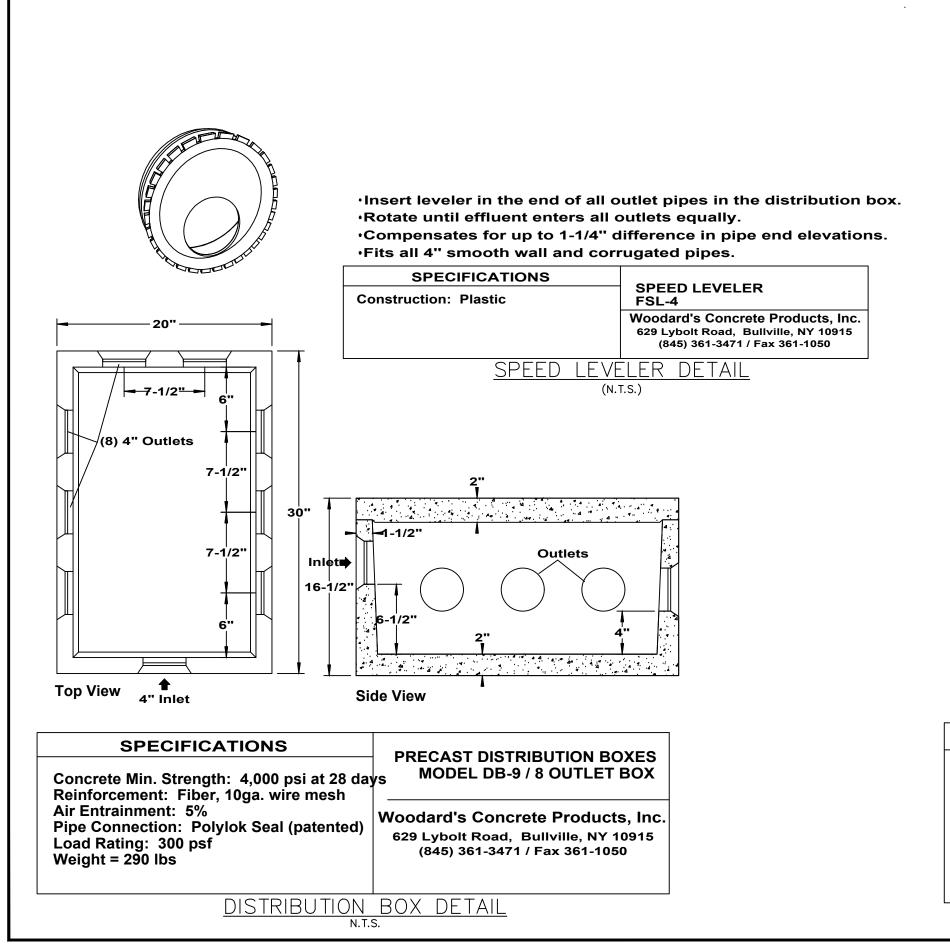
Load Rating: 300 psf

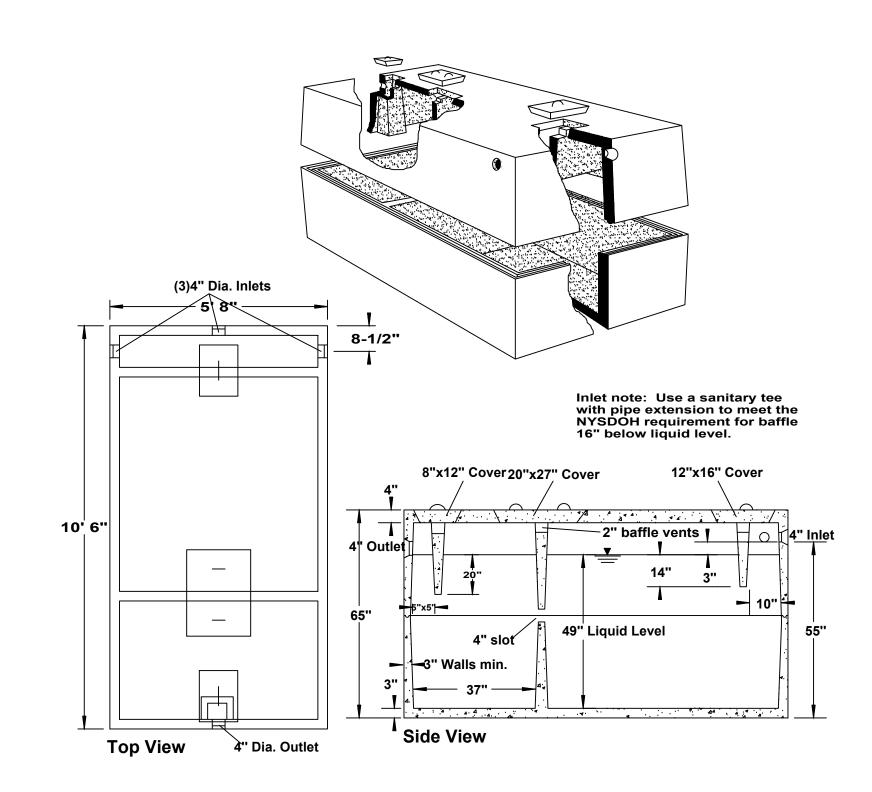
|Concrete Min. Strength: 4,000 psi at 28 days | MODEL ST-1250 / 1250 GALLONS

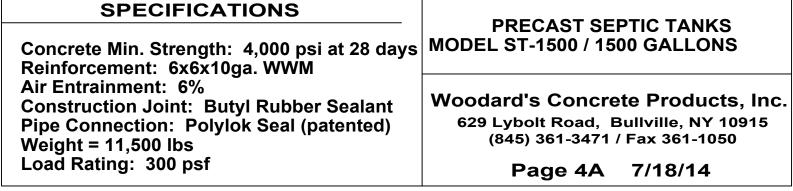
Woodard's Concrete Products, Inc.

629 Lybolt Road, Bullville, NY 10915

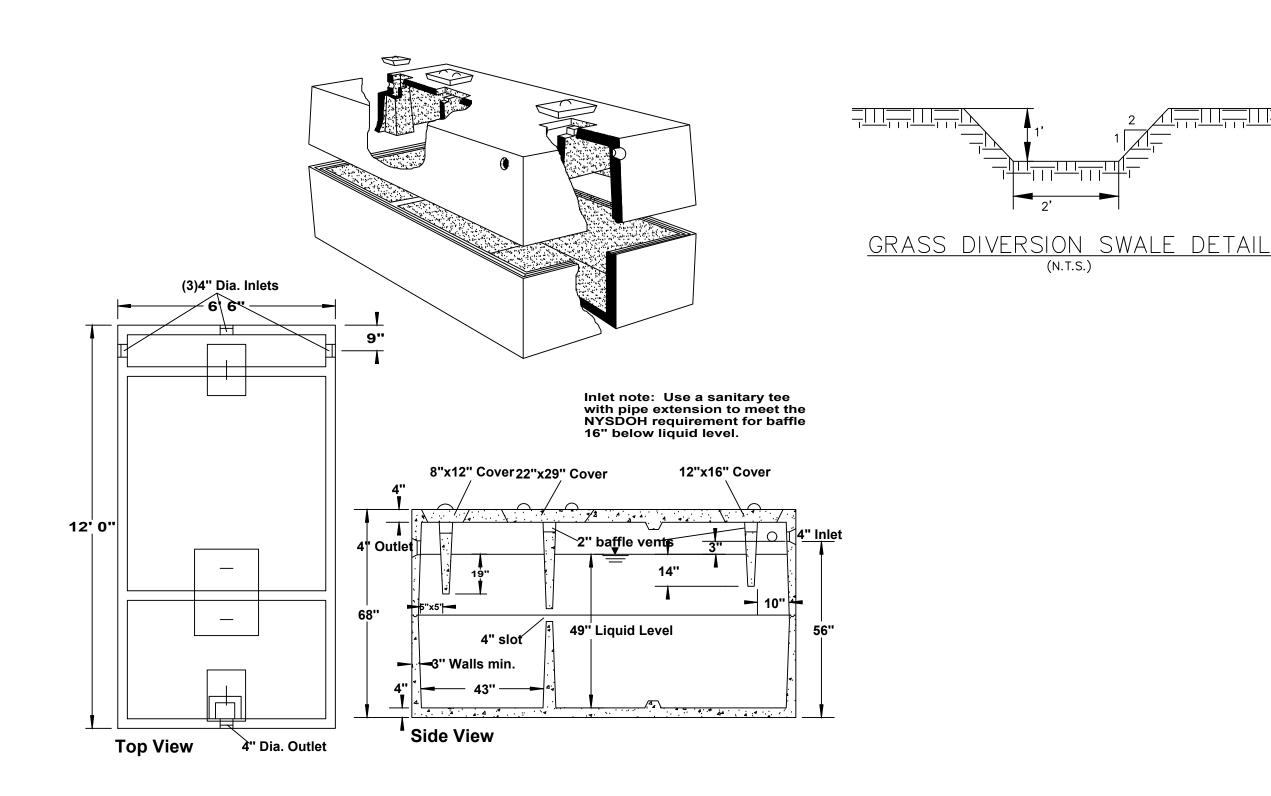
(845) 361-3471 / Fax 361-1050







www.woodardsconcrete.com



SPECIFICATIONS Concrete Min. Strength: 4,000 psi at 28 days Reinforcement: #4 Rebar gr.60, 6x6x10ga. WWM Air Entrainment: 6%

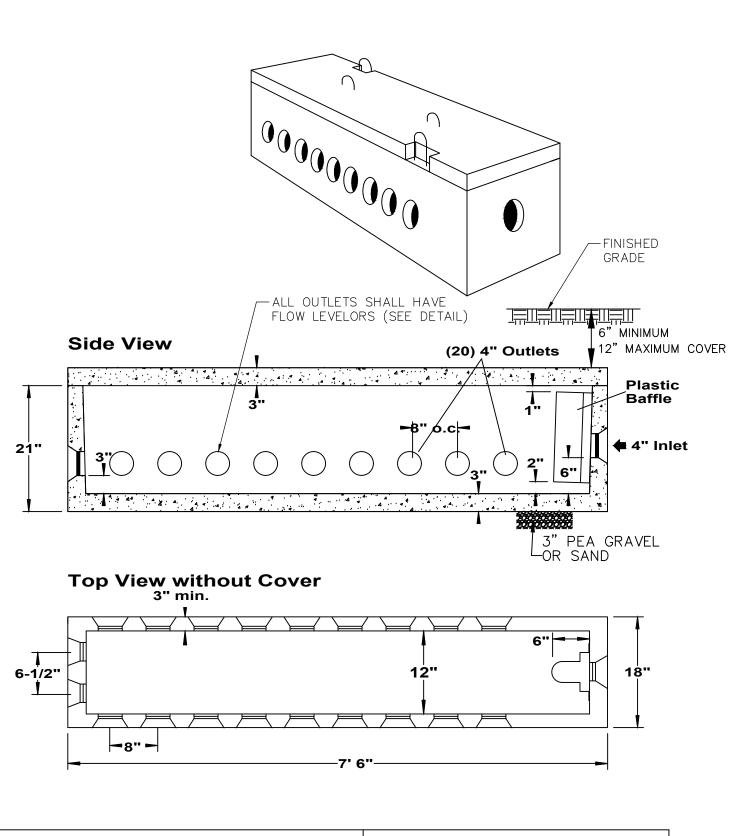
Construction Joint: Butyl Rubber Sealant Pipe Connection: Polylok Seal (patented) Weight = 15,500 lbs Load Rating: 300 psf

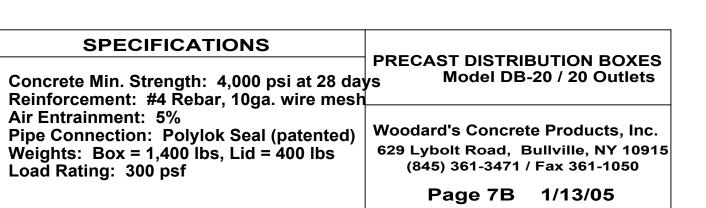
PRECAST SEPTIC TANKS **MODEL ST-2000 / 2000 GALLONS**

Woodard's Concrete Products, Inc. 629 Lybolt Road, Bullville, NY 10915 (845) 361-3471 / Fax 361-1050 Page 5A 7/18/14

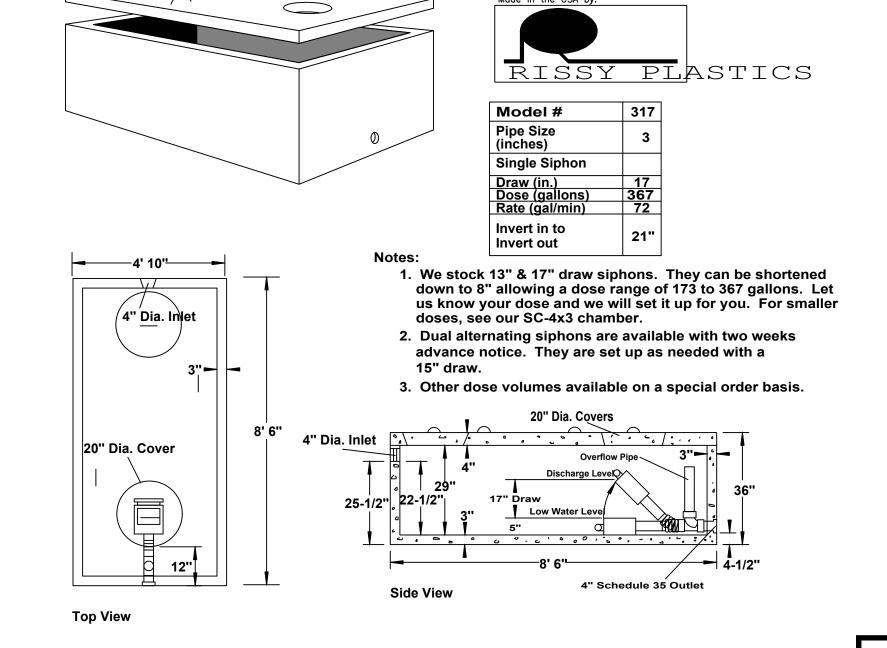
www.woodardsconcrete.com

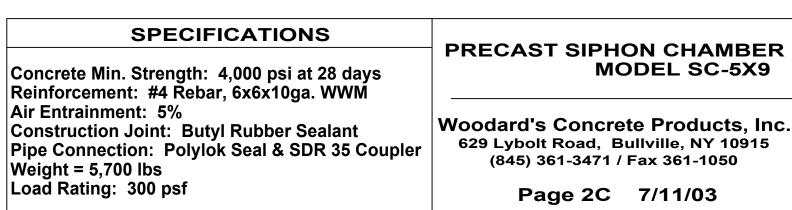
"Flout" Siphons



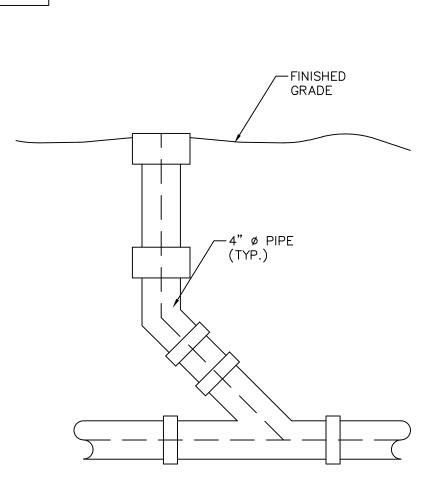


www.woodardsconcrete.com





www.woodardsconcrete.com



CLEANOUT DETAIL

CLEANOUTS SHALL BE INSTALLED BEFORE ALL PIPE BENDS BETWEEN THE SEPTIC TANK AND DISTRIBUTION BOX AND OR AT EVERY 75' OF STRAIGHT PIPE. CLEANOUTS SHALL NOT BE USED WITH PUMP CHAMBERS.

> SEWAGE DISPOSAL SYSTEM DETAILS AND NOTES MINOR RESIDENTIAL SUBDIVISION FOR: JOHN AND CARMEN HAMMOND CRONK ROAD (S/B/L: 1-1-63.23) TOWN OF NEWBURGH ORANGE COUNTY, NEW YORK JONATHAN CELLA, P.E.

> TOWN OF NEWBURGH PLANNING BOARD APP. # 2020-08

51 HUNT ROAD WALLKILL, NEW YORK 12589 DRAWN BY: (845) 741-0363 1-01-2019 SCALE: SHEET NO. AS NOTED 5 OF 6 . 05/28/2020: IN HOUSE REVISIONS

N.Y.S. P.E. LIC. NO. 085069

JONATHAN CELLA, P.E.

