

TOWN OF NEWBURGH PLANNING BOARD TECHNICAL REVIEW COMMENTS

PROJECT NAME: NEWBURGH SELF STORAGE-1420 ROUTE 300

PROJECT NO.: 24-6

PROJECT LOCATION: SECTION 60, BLOCK 3, LOT 22.222/1420 Route 300

REVIEW DATE: 15 MARCH 2024 MEETING DATE: 21 MARCH 2024

PROJECT REPRESENTATIVE: COLLIERS ENGINEERING/JUSTIN DATES, RLA

- 1. The project proposes to convert the existing Showtime Cinemas Movie Theater site for self-storage use, including renovation of the existing theater building and the addition of conventional self-storage structures throughout the parcel.
- 2. Project requires referral to the Zoning Board of Appeals, as self-storage facilities in the IB Zone have a maximum permitted building height of 15 feet. The existing movie theater structure is 28 feet high.
- 3. Site has two access points on state highways, NYS Route 52 and NYS Route 300. Submission to Orange County Planning and NYSDOT will be required.
- 4. The applicant is requested to submit a calculation for the lot surface coverage.
- 5. The Code Enforcement Departments comments regarding fire access to the existing structure should be received. Buildings 30 feet and less require a 20 foot wide fire access road.
- 6. The site would be considered a re-development site under the NYSDEC Stormwater SPDES Permit system. A SWPPP in compliance with those regulations will be required.
- 7. No additional approval for sewer flow form City of Newburgh is required.
- 8. Numerous structures are located at the required Bulk Table setbacks. A note should be added to the plans requiring staking of the structures with submission of a Survey Plot Plan to the Building Department prior to construction of footings.
- 9. Information pertaining to the easement from the parcel to NYS Rout 52 should be submitted.

This appears to be across a separate parcel.

- 10. Architectural review of the site will be required.
- 11. All buildings will be required to have a fire suppression sprinkler system. Details of the improvements to the water system should be depicted.
- 12. Existing utilities serving the site should be depicted.
- 13. Future submissions should include landscaping, soil erosion sediment control, grading and lighting.
- 14. This is an initial appearance, Adjoiner's Notices must be sent out in compliance with Town Code.

Respectfully submitted,

MHE Engineering, D.P.C.

Patrit of Offenes

Patrick J. Hines

Principal

PJH/kbw

TOWN OF NEWBURGH PLANNING BOARD

APPLICATION PACKAGE
for
SUBDIVISIONS,
SITE PLANS,
LOT LINE CHANGES
And
SPECIAL EXCEPTION USE PERMITS

Procedures and Requirements

July 2013

TOWN OF NEWBURGH PLANNING BOARD 308 GARDNERTOWN ROAD NEWBURGH, NEW YORK 12550 (845) 564-7804 fax: (845) 564-7802 planningboard@hvc.rr.com

TO WHOM IT MAY CONCERN:

This package of information and forms is provided at assist the applicant in the preparation of a submission of a site plan, subdivision, lot line change or special exception use permit to the Town of Newburgh Planning Board. In most cases the application will be prepared initially by a licensed professional engineer, architect, surveyor or land planner. Since in almost every case such professional will be required for the process, they should be retained as early as possible.

Procedurally, the applicant should contact the Planning Board to discuss the potential project and obtain the necessary forms and regulations.

The Zoning and Subdivision Regulations of the Town of Newburgh require that the applicant must present plans to the Secretary of the Planning Board. When your application is complete, it will be placed on the next **AVAILABLE** agenda. Submittals must be handed in to the Planning Board Secretary at least 10 days prior to the next meeting, but the date of the appearance at a meeting will be determined by the next available time slot, not necessarily the next meeting. You will be notified of the date, time and place of your meeting.

A minimum of FOURTEEN (14) sets of FOLDED PLANS for a major or minor subdivision or a site plan must be submitted with a COMPLETED application, and FIFTEEN (15) sets of plans must be submitted if plans need to be submitted to the Town of Newburgh Traffic Consultant. This completed application must include a LONG FORM OR FULL EAF for every project except lot line changes, 2 lot subdivisions under 3 acres or site plans impacting less than one acre, along with a NARRATIVE of the proposed project. The narrative should include the action being taken, the size of the parcel, what zone the parcel is in, the water and sewer information, any Zoning Board of Appeals relief needed, and whether the parcel is on a private or town road. Complex or unusual projects should be discussed in greater detail.

Following the first meeting before the Planning Board the applicant is required to send an Adjoiner Notice to property owners within 500 feet of the parcels in question (please see final page of the package for full instructions).

Upon initial review of a Short Form, the Planning Board may require specific additional environmental information or the preparation of a Long Form. Long Form part 1 should be completed by the applicant. The Board will review and may modify Part 2 prior to making a decision on the SEQRA aspect of the project.

All fees for consulting and professional services that the Planning Board incurs during the review of the applications will be the responsibility of the applicant. An advance deposit for these fees will be required and will be placed in an escrow account with the Town. If the escrow account falls below the 40% of the initial deposit, the applicant will be required to immediately make an additional deposit to the escrow account prior to any further review of the project application by the Planning Board.

Very truly yours,

JOHN P. EWASUTYN, Chairman Town of Newburgh Planning Board

TOWN OF NEWBURGH APPLICATION FOR SUBDIVISION/SITE PLAN REVIEW

RETURN TO: Town of Newburgh Planning Board 308 Gardnertown Road Newburgh, New York 12550

DATE RECEIVED:(Application		: TOWN FILE NO: 24-06 plication fee returnable with this application)
1.		sion Site Plan (Project name): Newburgh Self Storage
2.	Owner of Land	s to be reviewed:
	Name	Sam Newburgh, LLC
	Address	157 Dove Hill Drive
		Manhasset, NY 11030
	Phone	
3.		mation (If different than owner):
	Name	Michael Moyer
	Address	2178 Industrial Drive
		Bethlehem, PA 18017
	Representati	ve
	Phone	(610) 952-2122
	Fax	
	Email	Budgetstorageus@yahoo.com
4.	Subdivision/Site	Plan prepared by:
	Name	Colliers Engineering & Design (Attn. Justin E. Dates R.L.A.)
	Address	555 Hudson Valley Avenue, Suite 101
		New Windsor, NY 12553
	Phone/ Fax	(845) 875-4952
5.		ls to be reviewed: 300, Newburgh, NY 12550
6.	Zone IB Acreage 8.43	Fire District Winona Lake School District Newburgh Enlarged City School District
7.		on 60 Block 3 Lot 22.222

	Number of existing lots Number of proposed lots		
	Lot line change N/A		
	Site plan review for proposed self-storage center		
	Clearing and grading N/A		
	Other		
PROVIDE A WRITTEN SINGLE PAGE DESCRIPTION OR NARRATIVE OF THE PROJECT 9. Easements or other restrictions on property: (Describe generally) Drainage Easement (SE corner of site)			
	(Describe generally) Drainage Easement (SE corner of site)		
10.	(Describe generally) Drainage Easement (SE corner of site) The undersigned hereby requests approval by the Planning Board of the above identified application and scheduling for an appearance on an agenda:		
10.	(Describe generally) Drainage Easement (SE corner of site) The undersigned hereby requests approval by the Planning Board of the above		

<u>NOTE:</u> If property abuts and has its access to a County or State Highway or road, the following information must be placed on the subdivision map or site plan: entrance location, entrance profile, sizing of pipe (minimum length of pipe to be 24 feet).

The applicant will also be required to submit an additional set of plans, narrative letter and EAF if referral to the Orange County Planning Department is required under General Municipal Law Section 239.

TOWN OF NEWBURGH PLANNING BOARD

Newburgh Self Storage PROJECT NAME

CHECKLIST FOR MAJOR/MINOR SUBDIVISION AND/OR SITE PLAN

I. The following items shall be submitted with a COMPLETED Planning Board **Application Form.** 1. X Environmental Assessment Form As Required 2. X Proxy Statement 3. X Application Fees 4. X Completed Checklist (Automatic rejection of application without checklist) II. The following checklist items shall be incorporated on the Subdivision Plat or Site Plan prior to consideration of being placed on the Planning Board Agenda. Non-submittal of the checklist will result in application rejection. 1. X Name and address of applicant 2. X Name and address of owner (if different from applicant) 3. X Subdivision of Site Plan and Location 4. X Tax Map Data (Section-Block-Lot) 5. X Location map at a scale of 1" = 2,000 ft. or less on a tax map or USCGS map base only with property outlined 6. X Zoning table showing what is required in the particular zone and what applicant is proposing. A table is to be provided for each proposed lot 7. N/A Show zoning boundary if any portion of proposed site is within or adjacent to a different zone 8. X Date of plan preparation and/or plan revisions 9. \times Scale the plan is drawn to (Max 1" = 100")

10. X North Arrow pointing generally up

12. X Surveyor's seal and signature 13. X Name of adjoining owners 14. N/A Wetlands and 100 ft. buffer zone with an appropriate note regarding D.E.C. or A.C.O.E. requirements 15.N/A Flood plain boundaries 16.N/A Certified sewerage system design and placement by a Licensed Professional Engineer must be shown on plans in accordance with Local Law #1 1989 17. X Metes and bounds of all lots 18.____ Name and width of adjacent streets; the road boundary is to be a minimum of 25 ft. from the physical center line of the street 19. X Show existing or proposed easements (note restrictions) 20. X Right-of-way width and Rights of Access and Utility Placement 21. N/A Road profile and typical section (minimum traveled surface, excluding shoulders, is to be 18 ft. wide) 22. X Lot area (in sq. ft. for each lot less than 2 acres) 23. X Number of lots including residual lot 24. N/A Show any existing waterways 25. N/A A note stating a road maintenance agreement is to be filed in the County Clerk's Office where applicable 26.N/A Applicable note pertaining to owners review and concurrence with plat together with owner's signature 27.____ Show any improvements, i.e. drainage systems, water lines, sewer lines, etc. 28.____ Show all existing houses, accessory structures, wells and septic systems on and within 200 ft. of the parcel to be subdivided 29. Show topographical data with 2 or 5 ft. contours on initial submission

11. X Surveyor, S Certification

30. N/A Indicate any reference to a previous subdivision, i.e. filed map number, date and previous lot number			
31. <u>N/A</u> If a private road, Town Board approval of name is required, and notes on the plan that no town services will be provided and a street sign (per town specs) is to be furnished and installed			
32. N/A Number of acres to be cleared or timber harvested			
Estimated or known cubic yards of material to be excavated and removed from the site			
34 Estimated or known cubic yards of fill required			
35 The amount of grading expected or known to be required to bring the site to readiness			
36. N/A Type and amount of site preparation which falls within the 100 ft. buffer strip of wetlands or within the Critical Environmental Area. Please explain in sq. ft. or cubic yards.			
37. N/A Any amount of site preparation within a 100 year floodplain or any water course on the site. Please explain in sq. ft. or cubic yards.			
38List of property owners within 500 feet of all parcels to be developed (see attached statement).			
The plan for the proposed subdivision or site has been prepared in accordance with this checklist.			
By:Justin E. Dates, R.L.A Licensed Professional			
Date: 3 7 2024			
This list is designed to be a guide ONLY. The Town of Newburgh Planning Board may require additional notes or revisions prior to granting approval.			

Prepared (insert date):

STATEMENT TO APPLICANTS

RE: TOWN OF NEWBURGH CLEARING AND GRADING LAW

The Town of Newburgh Clearing and Grading Control Law requires a separate permit for most site preparation activities, including clearing, grading, tree cutting, excavating and filling. Site preparation activities performed following site plan or subdivision approval by the Planning Board may by exempt from the permit application, public hearing, fee and bonding requirements of the law provided the subdivision or site plan application has been reviewed for conformance with the clearing and grading law and the approval conditioned on compliance with the standards so forth in the law. Completion of the attached form will enable the Planning Board to review your application for conformance with the law's requirements. In the event it is not completed you many be required to apply for a separated permit for your site preparation activities. A sediment and erosion control plan and a plan showing the areas to be cleared, filled, graded or subjected to tree cutting, the types of vegetation affected and the proposed disposition of the destroyed vegetation must accompany the form. A SEQRA long form or full EAF should be utilized to discuss any environmental impacts and must accompany the application.

TOWN OF NEWBURGH APPLICATION FOR CLEARING AND GRADING

Name of applicant:	
Name of owner on premises:	
Address of owner:	
Telephone number of owner:	
Telephone number of applicant:	
State whether applicant is owner, lessee, ag	gent, architect, engineer or contractor:
Location of land on which proposed work	will be done:
Section: Block:	Lot: Sub. Div.:
Zoning District of Property:	Size of Lot:
Area of lot to be cleared or graded:	
Proposed completion of date:	
Name of contractor/agent, if different than	owner:
Address:	
Telephone number:	
Date of Planning Board Appr val:	(if required)
I hereby agree to hold the Jown of Newbur	gh harmless from any claims arising
from the proposed activity.	· · · · · · · · · · · · · · · · · · ·
Signature of owner:	Date:
Signature of applicant (if different than ow	ner):
TOWN ACTION:	74 3 0
Examined:	20
Approved:	20
Disapproved:	20

FEE LAW SUMMARY

PENDING APPLICATIONS

All applicants with matters pending before the Planning Board as of the effective date of this local law shall be required to post as escrow in the manner and upon the terms and conditions set forth below:

- (a) The Planning Board, in consultation with the applicant, shall compute the amount of the escrow to be posted with the Town. Such amount shall be reasonably related to the costs attendant to the Town's review of the application as of the effective date of this local law. Under no circumstances shall the escrow include amounts attributable to any costs incurred by the Town prior to the effective date of this local law.
- (b) Once computed and established by Resolution of the Planning Board, the applicant shall, within fifteen (15) days of said resolution, post escrow fees with the Secretary of the Planning Board. Failure to deliver the said escrow fees may result in delay of the further processing of the application.

SEVERABILITY

In the event a court of law determined that any provision of this chapter is unenforceable, then only that provision shall be affected and all other provisions shall be fully enforceable.

EFFECTIVE DATE:

This local law shall take effect immediately upon filing in the Office of the Secretary of State.

FEE ACKNOWLEDGEMENT

The town of Newburgh Municipal Code sets forth the schedule of fees for applications to the Planning Board. The signing of this application indicates your acknowledgement of responsibility for payment of these fees to the Planning Board for review of this application, including, but not limited to escrow fees for professional services (planner/consultant, engineering, legal), public hearing and site inspection. Applicant's submissions and resubmissions are not complete and will not be considered by the planning board or placed upon its agenda unless all outstanding fees have been paid. Fees incurred after the stamping of plans will remain the responsibility of the applicant prior to approval of a building permit or certificate of occupancy. Fee schedules are available from the Planning Board Secretary and are on the Town's website.

APPLICANT'S NAME (printed)

APPLICANTS SIGNATURE

3 | 5 | 2 4

DATE

Note: if the property abuts and has access to a County or State Highway or road, the following information must be place on the subdivision map: entrance location, entrance profile, sizing of drainage pipe (minimum length of pipe to be twenty-four (24) feet).

Jemes Hochteter	
(OWNER) reveging wember, DEPOSE	ES AND SAYS THAT HE/SHE
RESIDES AT 187 DOUE Hill Dr	
IN THE COUNTY OF Passas	
AND STATE OF VEW YORK 11	036
AND THAT HE/SHE IS THE OWNER IN FEE (
WHICH IS THE PREMISES DESCRIBED IN T	HE EODECOINC
WHICH IS THE PREMISES DESCRIBED IN T	HE FOREGOING
APPLICATION AS DESCRIBED THEREIN TO Michael Moyer &	
PLANNING BOARD AND Engineering & De	
TO REPRESENT THEM AT MEETINGS OF SA	AID BOARD.
DATED: 3/4/24	OWNERS SIGNATURE
	OWNERS SIGNATURE OWNERS NAME (printed)
NAMES OF ADDITIONAL	WITNESS' SIGNATURE
REPRESENTATIVES -	EUZABETH CHEENEY WITNESS' NAME (printed)

PLANNING BOARD DISCLAIMER STATEMENT TO APPLICANTS

The applicant is advised that the Town of Newburgh Municipal Code, which contains the Town's Zoning Law, is subject to amendment. Submission of an application to this Board does not grant the applicant any right to continued review under the Code's current standards and requirements. It is possible that the applicant will be required to meet changed standards or new Code requirements made while the application is pending.

An approval by this Board does not constitute permission, nor grant any right to connect to or use municipal services such as sewer, water or roads. It is the applicant's responsibility to apply for and obtain the Town of Newburgh and other agency approvals not within this Board's authority to grant.

The applicant hereby acknowledges, consents, and agrees to the above.

DATED Moper APPLICANT'S NAME (printed)

APPLICANT'S SIGNATURE

DISCLOSURE ADDENDUM STATEMENT TO APPLICATION, PETITION AND REQUEST

Mindful of the provisions of Section 809 of the General Municipal Law of the State of New York, and of the Penal provisions thereof as well, the undersigned applicant states that no State Officer, Officer or Employee of the Town of Newburgh, or Orange County, has any interest, financial or otherwise, in this application or with, or in the applicant as defined in said Statute, except the following person or persons who is or are represented to have only the following type of interest, in the nature and to the extent hereinafter indicated:

	NONE	
	NAME, ADDRESS, RELATIONSHIP OR INTEREST (financial or otherwise)	
application an	isclosure addendum statement is annexed to and made a part of the petition, d request made by the undersigned applicant to the following Board or Town of Newburgh.	
TOWN BOARD PLANNING BOARD ZONING BOARD OF APPEALS ZONING ENFORCEMENT OFFICER BUILDING INSPECTOR OTHER		
3 \r\ DATI	Ly INDIVIDUAL APPLICANT	
	CORPORATE OR PARTNERSHIP APPLICANT	
	BY:(Pres.) (Partner) (Vice-Pres.)	
	(Pres.) (Partner) (Vice-Pres.) (Sec.) (Treas.)	

AGRICULTURAL NOTE

(Required to be placed on all plans where property lies within 500 feet of land in active agricultural production or operation)

Property adjacent to lots (1) is in active agricultural operation and production and residents must be aware that such property is protected by New York state "Right to Farm Laws" as regulated by the Department of Agriculture and Markets. From time to time during and prior to the normal growing season land and crops may be sprayed from the ground or by air, manure may be applied, and periodic noise may occur from machinery operation at various times throughout the day. Residents should be aware of this action by the adjacent property owners.

(1) Specific lots adjacent to the active farming area which are impacted shall be inserted in this space.

AGRICULTURAL DATA STATEMENT

(Required pursuant to Agricultural and Markets Law §305-a for applications for site plan approvals, use variances and subdivision approvals that will occur on property within a County Agricultural District containing an active farm operation or on property with boundaries within five hundred feet of an active farm operation located in a County Agricultural District)

Name and address of the applicant:	
Description of the proposed project	:
Location of the proposed project: _	
Name(s) and address(es) of any own	ner(s) of land within a County Agricultural
	perations and located within five hundred feet of
A tax map or other map nowing th	e site of the proposed project relative to the
location of the identified farm opera	tions must be attached to this form.
APPLICANT'S SIGNATURE	
DATE	

ARCHITECTURAL REVIEW

The Town of Newburgh Planning Board had been authorized to act as the Architectural Review Board for all: site plans, projects involving ten or more dwelling units, and any construction that would affect the character of a neighborhood under Section §185-59 of the Town Code (Zoning Law).

In order to perform this task, at some point prior to final approval, the applicant shall provide the Planning Board with elevations of buildings for all sides and a written (separately or on drawings) description of the materials, colors and textures to be used in construction. Plans shall also include topographical information and any screening of portions of the buildings, either existing or proposed.

Samples of the material and colors to be used shall either be submitted to the Planning Board or brought to the meeting at which architectural review will be discussed.

ARCHITECTURAL REVIEW FORM TOWN OF NEWBURGH PLANNING BOARD

DATE: 3/5/24
NAME OF PROJECT: Newburgh Self-Storage
The applicant is to submit in writing the following items prior to signing of the site
plans.
EXTERIOR FINISH (skin of the building):
Type (steel, wood, block, split block, etc.)
METAL SIDING, CMU (EXISTING BUILDING)
COLOR OF THE EXTERIOR OF BUILDING:
GRAY
ACCENT TRIM:
Location: COANY/CORNICE
Color: TBD
Type (material): METAL
Type (material).
PARAPET (all roof top mechanicals are to be screened on all four sides):
NONE. EXISTING ROOF TOP UNITS ON EXISTING BUILDING
Morage Strong level to Obite one Strong Polipping
TO ON
ROOF:
Type (gabled, flat, etc.): EXISTING: FLAT, NEW: SLOPED
Material (shingles, metal, tar & sand, etc.): METAL
Color: GALVALUME

WINDOWS/SHUTTERS:
Color (also trim if different): No SHUTTERS
Type: REPLACEMENT WINDOWS TO BE CLEAR ANDDITED ALUMI
DOORS:
Color: GRAY
Type (if different than standard door entrée): OVER HEND, COILING
SIGN:
Color: TBD
Material: ACRYLIC
Square footage of signage of site:
Mich (Muga
Please print name and title (owner, agent, builder, superintendent of job, etc.)
Signature

LIST OF ADJACENT PROPERTY OWNERS

Within ten business days following the applicant's first appearance before the Planning Board, the applicant shall forward a letter prepared by the Planning Board or an authorized agent of the Planning Board to all property owners within 500 feet of the land involved in the application, as the names of such owners appear on the last completed assessment roll of the Town, notifying the property owners of the receipt of the plat and application, by first class mail. The list of property owners shall be provided to the applicant from the Planning Board, through the Town Assessor's office. The applicant shall thereafter submit a duly executed, notarized affidavit of mailing to the Planning Board. Further appearances before the Planning Board shall be prohibited until an affidavit meeting the requirements has been delivered. In the event a modification to an application proposes an increase in the number of lots or the relocation of a proposed road or drainage basin to a location adjacent to an adjoining property, then a supplementary letter shall be required to be forwarded in the same manner advising of the modification.

1333

Moyer, Mooney, Rehrig Investments 7757 Martins Creek Belvidere Hwy Bangor, PA 18013 DBA Budget Storage

3/6/2024

Pay to the Order of

TOWN OF NEWBURGH PLANNING BOARD

**20,250.00

TOWN OF NEWBURGH PLANNING BOARD

APPLICTION; COMMERCIAL SITE PLAN

#**********************************

537850373@

Moyer, Mooney, Rehrig Investments 7757 Martins Creek Belvidere Hwy

Bangor, PA 18013 DBA Budget Storage

FIDELITY DEP AND DISCOUNT BANK 60-312/313

1334

3/6/2024

Pay to the

TOWN OF NEWBURGH PLANNING BOARD

**16,145.00

TOWN OF NEWBURGH PLANNING BOARD

ESCROW; SITE PLAN

#******** #****************** 537850373#

Moyer, Mooney, Rehrig Investments 7757 Martins Creek Belvidere Hwy

FIDELITY DEP AND DISCOUNT BANK 60-312/313

1335

Bangor, PA 18013 DBA Budget Storage

3/6/2024

Pay to the Order of .

TOWN OF NEWBURGH PLANNING BOARD

\$**2,000.00

Two Thousand and 00/100*****

TOWN OF NEWBURGH PLANNING BOARD

SEQRA

#OO1335# #O31303129#

5378503731

Moyer, Mooney, Rehrig Investments 7757 Martins Creek Belvidere Hwy

Bangor, PA 18013 DBA Budget Storage

FIDELITY DEP AND DISCOUNT BANK 60-312/313

1336

3/6/2024

Pay to the

TOWN OF NEWBURGH PLANNING BOARD

\$ **150.00

One Hundred Fifty and 00/100**********

TOWN OF NEWBURGH PLANNING BOARD

PUBLIC HEARING

MOD1336# #031303129#

5378503731

555 Hudson Valley Avenue Suite 101 New Windsor New York 12553

Main: 877 627 3772



Narrative Summary

To: Town of Newburgh Planning Board

Colliers Engineering & Design From:

Date: March 7, 2024

Subject: Newburgh Self Storage

Tax Lot: 60-3-22.222

1420 NYS Route 300

Town of Newburgh, Orange County, NY

CED Project No.: 24000891A

On behalf of the Applicant, Colliers Engineering & Design has developed the attached Planning Board Application documents, including a Sketch Site Plan for the above referenced project. The existing parcel is tax lot 60-3-22.222 and approximately 8.43 acres in size with roadway frontage along NYS Route 300 to the West. The site also has access to NYS Route 52 via an easement over the adjacent parcel to the North. The parcel currently contains the Showtime Cinemas Movie Theater and associated parking areas (overall impervious coverage is ±5.8 acres). The site is located within the Town of Newburgh IB (Interchange Business) Zoning District, the Town of Newburgh Consolidated Water District, and Crossroads Sewer District. The site is currently serviced by Town water and sanitary

The applicant is proposing to redevelop the site with a self-storage center. A self-storage center use is a permitted use within the IB Zone, subject to site plan approval by the Planning Board. The project involves renovating the interior of the existing movie theater building into a 2-story storage facility (theater portion) and a drive-thru (within current concession portion of the building) and a 3,300 S.F. storage addition on the front side (north side). Additionally, ten (10) proposed buildings dedicated to self-storage totaling 71,825 S.F. and a 600 S.F. office building. The development complies with the bulk requirements established for the IB zone, except for the maximum permitted building height of 15 feet for self-storage centers. The existing height of the movie theater structure is 28 feet. The applicant shall seek a 13-foot height variance from the Zoning Board of Appeals.

Project No. 24000891A March 7, 2024 Page 2 | 2



The estimated site disturbance for the proposed project development is ±6.9 acres. This requires the preparation of a Stormwater Pollution Prevention Plan (SWPPP) in accordance with NYSDEC and Town of Newburgh requirements to provide stormwater management/mitigation for water quantity and quality. Please note that the proposed development will result in a decrease of impervious coverage by ±0.9 acres and the stormwater design will adhere to the alternative approach permitted within Chapter 9: Redevelopment Activity from the NYS Stormwater Management Design Manual.

The proposed office space (600 SF) is the only building that requires potable water and sanitary sewer service and will be accommodated by connections to existing water and sewer lines on site. The project is anticipated to generate a water and sewer demand of 15GPD, for the one (1) employee of the office space. No other buildings are required to have potable water or sanitary sewer service.

At this time, the Applicant is seeking to have further discussions with the Town of Newburgh Planning Board for this proposed project at the next available meeting.

Full Environmental Assessment Form Part 1 - Project and Setting

Instructions for Completing Part 1

Part 1 is to be completed by the applicant or project sponsor. Responses become part of the application for approval or funding, are subject to public review, and may be subject to further verification.

Complete Part 1 based on information currently available. If additional research or investigation would be needed to fully respond to any item, please answer as thoroughly as possible based on current information; indicate whether missing information does not exist, or is not reasonably available to the sponsor; and, when possible, generally describe work or studies which would be necessary to update or fully develop that information.

Applicants/sponsors must complete all items in Sections A & B. In Sections C, D & E, most items contain an initial question that must be answered either "Yes" or "No". If the answer to the initial question is "Yes", complete the sub-questions that follow. If the answer to the initial question is "No", proceed to the next question. Section F allows the project sponsor to identify and attach any additional information. Section G requires the name and signature of the applicant or project sponsor to verify that the information contained in Part 1 is accurate and complete.

A. Project and Applicant/Sponsor Information.

Name of Action or Project:		
Newburgh Self Storage		
Project Location (describe, and attach a general location map):		
1420 Route 300, Town of Newburgh, Orange County, NY (Tax Lot: 60-3-22.222)		
Brief Description of Proposed Action (include purpose or need):		
The existing parcel is tax lot 60-3-22.222 and approximately 8.43 acres in size with roadway access to NYS Route 52 via an easement over the adjacent parcel to the North. The parcel associated parking areas. The site is located within the Town of Newburgh IB (Interchange Water District, and Crossroads Sewer District. The site is currently serviced by Town water The applicant is proposing to redevelop the site with a self-storage center. A self-storage ce plan approval by the Planning Board. The project involves renovating the interior of the exis (theater portion) and a drive-thru (within current concession portion of the building) and a 3,3 Additionally, ten (10) proposed buildings dedicated to self-storage totaling 71,825 S.F. and a bulk requirements established for the IB zone, except for the maximum permitted building he the movie theater structure is 28 feet. The applicant shall seek a 13-foot height variance from	currently contains the Showtime Cin Business) Zoning District, the Town and sanitary sewer. nter use is a permitted use within the ting movie theater building into a 2-s 100 S.F. storage addition on the from 600 S.F. office building. The developed the tight of 15 feet for self-storage cente	emas Movie Theater and of Newburgh Consolidated e IB Zone, subject to site tory storage facility t side (north side). opment complies with the
Name of Applicant/Sponsor:	Telephone: (610) 952-2122	
Michael Moyer	E-Mail: Budgetstorageus@yahoo.com	
Address: 2178 Industrial Drive		
City/PO: Bethlehem	State: PA	Zip Code: 18017
Project Contact (if not same as sponsor; give name and title/role):	Telephone: (845) 875-4952	1
Colliers Engineering & Design (Attn. Justin E. Dates R.L.A.) E-Mail: justin.dates@collierseng.com		g.com
Address: 555 Hudson Valley Ave - Suite 101	•	
City/PO:	State:	Zip Code:
New Windsor	NY	12553
Property Owner (if not same as sponsor):	Telephone:	
Sam Newburgh, LLC		
Address: 157 Dove Hill Drive	•	
City/PO: Manhasset	State: NY	Zip Code: ₁₁₀₃₀

B. Government Approvals

B. Government Approvals, Funding, or Sponsorship. ("Funding" includes grants, loans, tax relief, and any other forms of financial assistance.)			
Government Entity	If Yes: Identify Agency and Approval(s) Required	Application Date (Actual or projected)	
a. City Counsel, Town Board, ☐ Yes ✓ No or Village Board of Trustees			
b. City, Town or Village ✓Yes□No Planning Board or Commission	Town of Newburgh Planning Board: Site Plan	March 2024	
c. City, Town or Village Zoning Board of Appeals Town of Newburgh ZBA: Area Variance (Bldg. Ht.) TBD			
d. Other local agencies ✓ Yes□No	Building Department: Building Permit	TBD	
e. County agencies ✓ Yes ☐ No	Orange County Planning: GML 239 Referral Orange County Dept. of Health: Water Extension	TBD	
f. Regional agencies ☐Yes ✔No			
g. State agencies □Yes☑No			
h. Federal agencies ☐Yes ☑No			
i. Coastal Resources.i. Is the project site within a Coastal Area, or the waterfront area of a Designated Inland Waterway?			
ii. Is the project site located in a community with an approved Local Waterfront Revitalization Program?iii. Is the project site within a Coastal Erosion Hazard Area?			☐ Yes ✓ No ☐ Yes ✓ No
C. Planning and Zoning			
C.1. Planning and zoning actions.			
Will administrative or legislative adoption, or amendment of a plan, local law, ordinance, rule or regulation be the only approval(s) which must be granted to enable the proposed action to proceed? ■ If Yes, complete sections C, F and G. ■ If No, proceed to question C.2 and complete all remaining sections and questions in Part 1			
C.2. Adopted land use plans.			
a. Do any municipally- adopted (city, town, village or county) comprehensive land use plan(s) include the site where the proposed action would be located?			□Yes ☑ No
If Yes, does the comprehensive plan include specific recommendations for the site where the proposed action would be located?			
b. Is the site of the proposed action within any local or regional special planning district (for example: Greenway; Brownfield Opportunity Area (BOA); designated State or Federal heritage area; watershed management plan; or other?) If Yes, identify the plan(s): □ Yes ☑ No ■ Yes ☑ No			
c. Is the proposed action located wholly or partially within an area listed in an adopted municipal open space plan, or an adopted municipal farmland protection plan? If Yes, identify the plan(s):			

C.3. Zoning	
a. Is the site of the proposed action located in a municipality with an adopted zoning law or ordinance. If Yes, what is the zoning classification(s) including any applicable overlay district? IB (Interchange Business) Zoning District	∠ Yes □ No
b. Is the use permitted or allowed by a special or conditional use permit?	✓ Yes□ No
c. Is a zoning change requested as part of the proposed action?	☐ Yes Z No
If Yes, i. What is the proposed new zoning for the site?	
C.4. Existing community services.	
a. In what school district is the project site located? Newburgh Enlarged City School District	_
b. What police or other public protection forces serve the project site? Newburgh Town Police	
c. Which fire protection and emergency medical services serve the project site? Winona Lake Engine Co. 2, Town Of Newburgh Emergency Medical Services	
d. What parks serve the project site? Alogonquin Park	
D. Project Details	
D.1. Proposed and Potential Development	
a. What is the general nature of the proposed action (e.g., residential, industrial, commercial, recreational; if mixed components)? Commercial	d, include all
b. a. Total acreage of the site of the proposed action? 8.43 acres	
b. Total acreage to be physically disturbed? acres c. Total acreage (project site and any contiguous properties) owned	
or controlled by the applicant or project sponsor? <u>8.43</u> acres	
c. Is the proposed action an expansion of an existing project or use? i. If Yes, what is the approximate percentage of the proposed expansion and identify the units (e.g., acres, miles square feet)? % Units:	☐ Yes No , housing units,
d. Is the proposed action a subdivision, or does it include a subdivision?	□Yes ☑ No
If Yes, <i>i.</i> Purpose or type of subdivision? (e.g., residential, industrial, commercial; if mixed, specify types)	
ii. Is a cluster/conservation layout proposed?iii. Number of lots proposed?	□Yes Z No
iv. Minimum and maximum proposed lot sizes? Minimum Maximum	
e. Will the proposed action be constructed in multiple phases? i. If No, anticipated period of construction: ii. If Yes:	□ Yes Z No
Total number of phases anticipated	
 Anticipated commencement date of phase 1 (including demolition) month year Anticipated completion date of final phase month year 	
 Generally describe connections or relationships among phases, including any contingencies where progred determine timing or duration of future phases: 	

f. Does the project	t include new resid	ential uses?			□Yes ☑ No
	bers of units propo				
	One Family	Two Family	Three Family	Multiple Family (four or more)	
Initial Phase					
At completion					
of all phases				<u> </u>	
	sed action include	new non-residentia	al construction (inclu	iding expansions)?	∠ Yes□No
If Yes, <i>i</i> . Total number	of structures	10			
			15 height	55 width; and 340 length	
iii. Approximate	extent of building	space to be heated	or cooled:	±67,300 square feet	
				I result in the impoundment of any	✓ Yes □No
				agoon or other storage?	M I es I No
If Yes,	s creation of a wate	i suppry, reservoir	, pond, take, waste te	igoon of other storage.	
<i>i</i> . Purpose of the	impoundment: Sto	rmwater control/treat	ment facilities		
	oundment, the princ			☐ Ground water ☐ Surface water strear	ns O ther specify:
Stormwater run					
	vater, identify the ty	pe of impounded/	contained liquids and	d their source.	
N/A iv Approximate	size of the propose	d impoundment	Volume:	TBD million gallons; surface area:	TDD acres
				height; N/A length	IBD acres
				ructure (e.g., earth fill, rock, wood, cond	erete):
	ter basins will have co				
D.2. Project Ope	erations				
a. Does the propo	sed action include	any excavation, m	ining, or dredging, d	uring construction, operations, or both?	☐Yes ✓ No
(Not including	general site prepara			or foundations where all excavated	
materials will r	emain onsite)				
If Yes:					
i. What is the pu	rpose of the excava	ition or dredging?		o be removed from the site?	
ii. How much ma	terial (including roo	ck, earth, sediment	s, etc.) is proposed to	be removed from the site?	
	(specify tons or culat duration of time				
iii Describe natu	re and characteristic	s cs of materials to b	ne excavated or dreds	ged, and plans to use, manage or dispose	e of them
iii. Describe natai	te and enaracteristic	os or materials to t	e executated of dreag	sed, and plans to use, manage of dispose	or them.
		or processing of ex	ccavated materials?		□Yes□No
If yes, descri	be				
	tal area to be dredg		4. 0	acres	
	aximum area to be			acres feet	
	vation require blas		or dredging?	feet	□Yes□No
at. Sammarize sit	e recramation goule	. шта рит			
					_
b. Would the pror	osed action cause	or result in alterati	on of, increase or de	crease in size of, or encroachment	☐Yes No
			ach or adjacent area?	,	
If Yes:	_	-	-		
				vater index number, wetland map numb	er or geographic
description):					

ii. Describe how the proposed action would affect that waterbody or wetland, e.g. excavation, fill, placeme alteration of channels, banks and shorelines. Indicate extent of activities, alterations and additions in squ	
<i>iii.</i> Will the proposed action cause or result in disturbance to bottom sediments? If Yes, describe:	□Yes Z No
iv. Will the proposed action cause or result in the destruction or removal of aquatic vegetation? If Yes:	□Yes□No
• acres of aquatic vegetation proposed to be removed:	
 expected acreage of aquatic vegetation remaining after project completion: purpose of proposed removal (e.g. beach clearing, invasive species control, boat access): 	
 proposed method of plant removal: if chemical/herbicide treatment will be used, specify product(s): 	
v. Describe any proposed reclamation/mitigation following disturbance:	
- Will de la constant	7 57 5 51.
c. Will the proposed action use, or create a new demand for water? If Yes:	∠ Yes □ No
i. Total anticipated water usage/demand per day: 15 gallons/day	
<i>ii.</i> Will the proposed action obtain water from an existing public water supply? If Yes:	∠ Yes □No
Name of district or service area: Town of Newburgh Consolidated Water District	
Does the existing public water supply have capacity to serve the proposal?	✓ Yes □ No
• Is the project site in the existing district?	∠ Yes No Yes No
 Is expansion of the district needed? Do existing lines serve the project site?	☐ Yes ☐ No ✓ Yes ☐ No
iii. Will line extension within an existing district be necessary to supply the project?	☐Yes Z No
If Yes:	<u></u>
Describe extensions or capacity expansions proposed to serve this project:	
Source(s) of supply for the district:	
• Source(s) of supply for the district: iv. Is a new water supply district or service area proposed to be formed to serve the project site? If, Yes:	☐ Yes Z No
Applicant/sponsor for new district:	
 Date application submitted or anticipated: Proposed source(s) of supply for new district: 	
v. If a public water supply will not be used, describe plans to provide water supply for the project:	
vi. If water supply will be from wells (public or private), what is the maximum pumping capacity:NA	gallons/minute.
d. Will the proposed action generate liquid wastes?	✓ Yes □No
 If Yes: i. Total anticipated liquid waste generation per day:	components and
Sanitary Waste Water	
iii. Will the proposed action use any existing public wastewater treatment facilities? If Yes:	✓ Yes □No
Name of wastewater treatment plant to be used: City of Newburgh Wastewater Treatment Facility	
Name of district: Town of Newburgh Crossroads Sewer District	
• Does the existing wastewater treatment plant have capacity to serve the project?	✓ Yes □No
 Is the project site in the existing district? Is expansion of the district needed?	⊘ Yes □No □Yes ⊘ No
- 15 expansion of the district needed:	T 1 62 110

 Do existing sewer lines serve the project site? 	✓ Yes □No
 Will a line extension within an existing district be necessary to serve the project? 	□Yes ☑ No
If Yes:	
Describe extensions or capacity expansions proposed to serve this project:	
Will a grant constant (sources) treatment district he formed to source the grant site?	
iv. Will a new wastewater (sewage) treatment district be formed to serve the project site?If Yes:	□Yes ☑ No
Applicant/sponsor for new district:	
Date application submitted or anticipated:	
What is the receiving water for the wastewater discharge?	
v. If public facilities will not be used, describe plans to provide wastewater treatment for the project, including spec	ifving proposed
receiving water (name and classification if surface discharge or describe subsurface disposal plans):	, 61 1
N/A	
vi. Describe any plans or designs to capture, recycle or reuse liquid waste:	
None	
e. Will the proposed action disturb more than one acre and create stormwater runoff, either from new point	☑ Yes □No
sources (i.e. ditches, pipes, swales, curbs, gutters or other concentrated flows of stormwater) or non-point	
source (i.e. sheet flow) during construction or post construction?	
If Yes:	
i. How much impervious surface will the project create in relation to total size of project parcel?	
Square feet or <u>±4.9</u> acres (impervious surface) Square feet or <u>8.43</u> acres (parcel size)	
ii. Describe types of new point sources. On-site stormwater conveyance system	
a. Describe types of hem point sources.	
iii. Where will the stormwater runoff be directed (i.e. on-site stormwater management facility/structures, adjacent p	roperties,
groundwater, on-site surface water or off-site surface waters)?	
On-site stormwater management facility	
TC	
If to surface waters, identify receiving water bodies or wetlands: N/A	
Will stormwater runoff flow to adjacent properties?	☐ Yes ✓ No
iv. Does the proposed plan minimize impervious surfaces, use pervious materials or collect and re-use stormwater?	✓ Yes No
f. Does the proposed action include, or will it use on-site, one or more sources of air emissions, including fuel	✓ Yes □No
combustion, waste incineration, or other processes or operations?	
If Yes, identify:	
<i>i</i> . Mobile sources during project operations (e.g., heavy equipment, fleet or delivery vehicles)	
Moving trucks and customer cars/trucks (No Fleet Vehicles)	
ii. Stationary sources during construction (e.g., power generation, structural heating, batch plant, crushers)	
Potential for stationary power generators iii. Stationary sources during operations (e.g., process emissions, large boilers, electric generation)	
Building HVAC Equipment	
g. Will any air emission sources named in D.2.f (above), require a NY State Air Registration, Air Facility Permit,	□Yes ☑ No
or Federal Clean Air Act Title IV or Title V Permit?	
If Yes:	
i. Is the project site located in an Air quality non-attainment area? (Area routinely or periodically fails to meet	□Yes□No
ambient air quality standards for all or some parts of the year)	
ii. In addition to emissions as calculated in the application, the project will generate:	
•Tons/year (short tons) of Carbon Dioxide (CO ₂)	
•Tons/year (short tons) of Nitrous Oxide (N_2O)	
•Tons/year (short tons) of Perfluorocarbons (PFCs)	
•Tons/year (short tons) of Sulfur Hexafluoride (SF ₆)	
•Tons/year (short tons) of Carbon Dioxide equivalent of Hydroflourocarbons (HFCs)	
 Tons/year (short tons) of Hazardous Air Pollutants (HAPs) 	

h. Will the proposed action generate or emit methane (including, but not limited to, sewage treatment plants, landfills, composting facilities)? If Yes: i. Estimate methane generation in tons/year (metric):	∏Yes ∕ No
ii. Describe any methane capture, control or elimination measures included in project design (e.g., combustion to g electricity, flaring):	generate heat or
 i. Will the proposed action result in the release of air pollutants from open-air operations or processes, such as quarry or landfill operations? If Yes: Describe operations and nature of emissions (e.g., diesel exhaust, rock particulates/dust): 	□Yes • No
j. Will the proposed action result in a substantial increase in traffic above present levels or generate substantial new demand for transportation facilities or services? If Yes: i. When is the peak traffic expected (Check all that apply): Morning Evening Weekend Randomly between hours of to . ii. For commercial activities only, projected number of truck trips/day and type (e.g., semi trailers and dump truck)	
 iii. Parking spaces: Existing Proposed Net increase/decrease iv. Does the proposed action include any shared use parking? v. If the proposed action includes any modification of existing roads, creation of new roads or change in existing vi. Are public/private transportation service(s) or facilities available within ½ mile of the proposed site? vii Will the proposed action include access to public transportation or accommodations for use of hybrid, electric or other alternative fueled vehicles? viii. Will the proposed action include plans for pedestrian or bicycle accommodations for connections to existing pedestrian or bicycle routes? 	Yes ✓ No access, describe: ✓ Yes ☐ No ☐ Yes ✓ No ☐ Yes ✓ No
 k. Will the proposed action (for commercial or industrial projects only) generate new or additional demand for energy? If Yes: i. Estimate annual electricity demand during operation of the proposed action: ii. Anticipated sources/suppliers of electricity for the project (e.g., on-site combustion, on-site renewable, via grid/other): iii. Will the proposed action require a new, or an upgrade, to an existing substation? 	
1. Hours of operation. Answer all items which apply. ii. During Operations: • Monday - Friday: 7AM-7PM • Monday - Friday: 24 HR • Saturday: 7AM-7PM • Saturday: 24 HR • Sunday: As Permitted • Sunday: 24 HR • Holidays: As Permitted • Holidays: 24 HR	

m. Will the proposed action produce noise that will exceed existing ambient noise levels during construction, operation, or both?	Z Yes □No
If yes:	
i. Provide details including sources, time of day and duration:	
Heavy equipment & generators utilized during the permitted construction times.	
<i>ii.</i> Will the proposed action remove existing natural barriers that could act as a noise barrier or screen?	☐ Yes Z No
Describe:	— 103 — 110
n. Will the proposed action have outdoor lighting?	Z Yes □No
If yes:	
i. Describe source(s), location(s), height of fixture(s), direction/aim, and proximity to nearest occupied structures:	
Combination of LED wallpacks and pole mounted fixtures for the site.	
ii. Will proposed action remove existing natural barriers that could act as a light barrier or screen?	☐ Yes Z No
Describe:	LI I ES ELINO
Describe.	
o. Does the proposed action have the potential to produce odors for more than one hour per day? If Yes, describe possible sources, potential frequency and duration of odor emissions, and proximity to nearest	☐ Yes ☑ No
occupied structures:	
p. Will the proposed action include any bulk storage of petroleum (combined capacity of over 1,100 gallons) or chemical products 185 gallons in above ground storage or any amount in underground storage?	☐ Yes ☑ No
If Yes:	
ii. Volume(s) per unit time (e.g., month, year)	
iii. Generally, describe the proposed storage facilities:	
q. Will the proposed action (commercial, industrial and recreational projects only) use pesticides (i.e., herbicides,	☐ Yes ☑ No
insecticides) during construction or operation?	
If Yes:	
<i>i.</i> Describe proposed treatment(s):	
	
ii. Will the proposed action use Integrated Pest Management Practices?	☐ Yes ☐No
r. Will the proposed action (commercial or industrial projects only) involve or require the management or disposal	✓ Yes ∐No
of solid waste (excluding hazardous materials)? If Yes:	
<i>i.</i> Describe any solid waste(s) to be generated during construction or operation of the facility:	
• Construction: 9.7 tons per Month (unit of time)	
• Operation : 0.13 tons per Month (unit of time)	
ii. Describe any proposals for on-site minimization, recycling or reuse of materials to avoid disposal as solid waster	
Construction: Recycle excess or scrap construction materials.	
Operation: Recycle glass, plastics, cardboard, etc.	
iii Dunnagad dianagal mathada/facilities for salid wasta garageted as site.	
 iii. Proposed disposal methods/facilities for solid waste generated on-site: Construction: Local hauling company and solid waste landfill 	
Construction: Local naturing company and solid waste landing	
Operation: Local hauling company and solid waste landfill	
	_

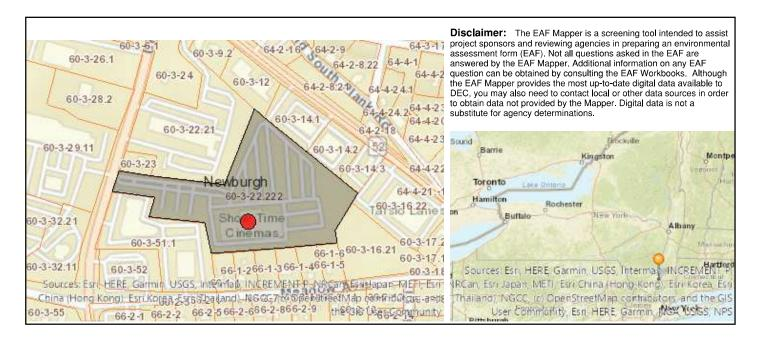
s. Does the proposed action include construction or modification of a solid waste management facility?			☐ Yes 🗹 No
If Yes: i. Type of management or handling of waste proposed for the site (e.g., recycling or transfer station, composting, landfill, or			
			g, ianuiii, or
other disposal activities):			
• Tons/month, if transfer or other non-combustion/thermal treatment, or			
• Tons/hour, if combustion or thermal	treatment		
iii. If landfill, anticipated site life:			
t. Will the proposed action at the site involve the comme	rcial generation, treatment, sto	orage, or disposal of hazard	ous □Yes ☑ No
waste?			
If Yes:		- A - 4 C 114	
<i>i</i> . Name(s) of all hazardous wastes or constituents to be	e generated, nandled or manag	ed at facility:	
-			
ii. Generally describe processes or activities involving l	nazardous wastes or constituer	nts:	
iii Spacify amount to be handled or generated to	ans/manth		
<i>iii</i> . Specify amount to be handled or generatedto iv. Describe any proposals for on-site minimization, rec	ons/monui veling or reuse of hazardous c	constituents:	
	joining of rouse of numeratous e		
-			
v. Will any hazardous wastes be disposed at an existing	g offsite hazardous waste facil	ity?	□Yes□No
If Yes: provide name and location of facility:			<u> </u>
If No: describe proposed management of any hazardous	wastes which will not be sent	to a hazardous waste facilit	·V:
E. Site and Setting of Droposed Action			
E. Site and Setting of Proposed Action			
E.1. Land uses on and surrounding the project site			
a. Existing land uses.			
i. Check all uses that occur on, adjoining and near the project site.			
☐ Urban ☐ Industrial ☑ Commercial ☑ Residential (suburban) ☐ Rural (non-farm) ☐ Forest ☐ Agriculture ☐ Aquatic ☐ Other (specify):			
ii. If mix of uses, generally describe:	(specify).		
Residential to the South of the site & Commercial properties surround the remainder of the site.			
b. Land uses and covertypes on the project site.			
Land use or	Current	Acreage After	Change
Covertype	Acreage	Project Completion	(Acres +/-)
Roads, buildings, and other paved or impervious	±5.8	±4.9	0.0
surfaces			-0.9
Forested	0.0	0.0	0.0
Meadows, grasslands or brushlands (non-	±1.0	±1.23	+0.23
agricultural, including abandoned agricultural)			
Agricultural (includes active orchards, field, greenhouse etc.)	0.0	0.0	0.0
Surface water features			
(lakes, ponds, streams, rivers, etc.)	0.0	0.0	0.0
Wetlands (freshwater or tidal)	0.0	0.0	0.0
Non-vegetated (bare rock, earth or fill)			
	0.0	0.0	0.0
• Other			
Describe: Landscape Areas	±1.63	±2.3	+0.67
1			

d. Are there any facilities serving children, the elderly, people with disabilities (e.g., schools, hospitals, licensed day care centers, or group homes) within 1500 feet of the project site? If Yes, i. Identify Facilities: "Tots-N-Us" (1451 RT 300, Newburgh, NY 12550) E. Does the project site contain an existing dam? If Yes: i. Dimensions of the dam and impoundment: • Dam height: • Dam height: • Dam height: • Dam sexisting hazard classification: iii. Provide date and summarize results of last inspection: If Yes area: • Volume impounded: gallons OR acre-feet ii. Dam's existing hazard classification: iii. Provide date and summarize results of last inspection: If Yes: i. Has the project site ever been used as a municipal, commercial or industrial solid waste management facility, Yes \(\) No or does the project site adjoin property which is now, or was at one time, used as a solid waste management facility? If Yes: i. Has the facility been formally closed? • If yes, cits sources/documentation: iii. Describe any development constraints due to the prior solid waste activities: g. Have hazardous wastes been generated, treated and/or disposed of at the site, or does the project site adjoin property which is now or was at one time used to commercially treat, store and/or dispose of hazardous waste? If Yes: i. Describe any development constraints due to the prior solid waste activities: g. Have hazardous wastes been generated, treated and/or disposed of at the site, or does the project site adjoin property which is now or was at one time used to commercially treat, store and/or dispose of hazardous waste? If Yes: i. Describe any development constraints due to the prior solid waste activities: g. Have hazardous wastes been generated, treated and/or disposed of at the site, or does the project site adjoin property which is now or was at one time used to commercially treat, store and/or dispose of hazardous waste? If Yes: i. Describe any development constraints due to the prior solid waste	c. Is the project site presently used by members of the community for public recreation? i. If Yes: explain:	□Yes☑No
e. Does the project site contain an existing dam? If Yes. i. Dimensions of the dam and impoundment: • Dam height: • Dam height: • Dam length: • Surface area: • Volume impounded: ii. Dam's existing hazard classification: iii. Provide date and summarize results of last inspection: iii. Provide date and summarize results of last inspection: iii. Provide date and summarize results of last inspection: iii. Provide date and summarize results of last inspection: iii. Provide date and summarize results of last inspection: iii. Provide date and summarize results of last inspection: iii. Provide date and summarize results of last inspection: iii. Has the facility been formally closed? • If yes, cite sources/documentation: iii. Describe the location of the project site relative to the boundaries of the solid waste management facility: iii. Describe any development constraints due to the prior solid waste activities: g. Have hazardous wastes been generated, treated and/or disposed of at the site, or does the project site adjoin property which is now or was at one time used to commercially treat, store and/or dispose of hazardous waste? If Yes: i. Describe waste(s) handled and waste management activities, including approximate time when activities occurred: h. Potential contamination history. Has there been a reported spill at the proposed project site, or have any remedial actions been conducted at or adjacent to the proposed site? If Yes: i. Is any portion of the site listed on the NYSDEC Spills Incidents database or Environmental Site Yes = Provide DEC ID number(s): Yes = No Remediation database Provide DEC ID number(s): Yes = No Remediation database Provide DEC ID number(s): Yes = No Remediation database Provide DEC ID number(s): Yes = No Remediation database Provide DEC ID number(s): Yes = No Remediation database Provide DEC ID number(s): Yes = No Remediation database Provide DEC ID number(s): Yes = No Remediation database Provide DEC ID number(s): Yes = No Reme	d. Are there any facilities serving children, the elderly, people with disabilities (e.g., schools, hospitals, licensed day care centers, or group homes) within 1500 feet of the project site? If Yes, i. Identify Facilities:	✓ Yes No
If Yes: i. Dimesions of the dam and impoundment: Dam height: Da	"Tots-N-Us" (1451 RT 300, Newburgh, NY 12550)	
Dam height: feet Dam length: feet Surface area: acres Volume impounded: gallons OR acre-feet Jam's existing hazard classification: gallons OR acre-feet Jam's existing hazard classification: Jam's existing hazard classification Jam's existing hazard classification Jam's existing hazard classification: Jam's existing hazard classification Jam's existing hazard classification: Jam's existing hazard classification	If Yes:	□Yes ☑ No
Surface area: Volume impounded: gallons OR acre-feet ii. Dam's existing hazard classification: iii. Provide date and summarize results of last inspection: f. Has the project site ever been used as a municipal, commercial or industrial solid waste management facility, or does the project site adjoin property which is now, or was at one time, used as a solid waste management facility? If Yes: i. Has the facility been formally closed? If yes, cite sources/documentation: ii. Describe the location of the project site relative to the boundaries of the solid waste management facility: iii. Describe any development constraints due to the prior solid waste activities: g. Have hazardous wastes been generated, treated and/or disposed of at the site, or does the project site adjoin property which is now or was at one time used to commercially treat, store and/or dispose of hazardous waste? If Yes: i. Describe waste(s) handled and waste management activities, including approximate time when activities occurred: h. Potential contamination history. Has there been a reported spill at the proposed project site, or have any remedial actions been conducted at or adjacent to the proposed site? If Yes: i. Is any portion of the site listed on the NYSDEC Spills Incidents database or Environmental Site Pess No Remediation database? Check all that apply: Yes = Environmental Site Remediation database Provide DEC ID number(s): Yes No Project within 2000 feet of any site in the NYSDEC Environmental Site Remediation database? Yes No Project within 2000 feet of any site in the NYSDEC Environmental Site Remediation database? Yes No Project within 2000 feet of any site in the NYSDEC Environmental Site Remediation database? Yes No Project within 2000 feet of any site in the NYSDEC Environmental Site Remediation database? Yes No Project within 2000 feet of any site in the NYSDEC Environmental Site Remediation database?		
• Volume impounded: ### Agailans OR acre-feet		
ii. Dam's existing hazard classification: iii. Provide date and summarize results of last inspection: Fusion Fusi		
iii. Provide date and summarize results of last inspection: f. Has the project site ever been used as a municipal, commercial or industrial solid waste management facility, or does the project site adjoin property which is now, or was at one time, used as a solid waste management facility? Yes		
f. Has the project site ever been used as a municipal, commercial or industrial solid waste management facility, or does the project site adjoin property which is now, or was at one time, used as a solid waste management facility? If Yes: i. Has the facility been formally closed? If yes, cite sources/documentation: ii. Describe the location of the project site relative to the boundaries of the solid waste management facility: iii. Describe any development constraints due to the prior solid waste activities: g. Have hazardous wastes been generated, treated and/or disposed of at the site, or does the project site adjoin property which is now or was at one time used to commercially treat, store and/or dispose of hazardous waste? If Yes: i. Describe waste(s) handled and waste management activities, including approximate time when activities occurred: h. Potential contamination history. Has there been a reported spill at the proposed project site, or have any remedial actions been conducted at or adjacent to the proposed site? If Yes: i. Is any portion of the site listed on the NYSDEC Spills Incidents database or Environmental Site Provide DEC ID number(s): Yes — Spills Incidents database Provide DEC ID number(s): Neither database ii. If site has been subject of RCRA corrective activities, describe control measures: iii. Is the project within 2000 feet of any site in the NYSDEC Environmental Site Remediation database? Provide DEC ID number(s): iii. Is the project within 2000 feet of any site in the NYSDEC Environmental Site Remediation database? Provide DEC ID number(s):		
or does the project site adjoin property which is now, or was at one time, used as a solid waste management facility? If Yes. i. Has the facility been formally closed? • If yes, cite sources/documentation: ii. Describe the location of the project site relative to the boundaries of the solid waste management facility: iii. Describe any development constraints due to the prior solid waste activities: g. Have hazardous wastes been generated, treated and/or disposed of at the site, or does the project site adjoin property which is now or was at one time used to commercially treat, store and/or dispose of hazardous waste? If Yes: i. Describe waste(s) handled and waste management activities, including approximate time when activities occurred: h. Potential contamination history. Has there been a reported spill at the proposed project site, or have any remedial actions been conducted at or adjacent to the proposed site? If Yes: i. Is any portion of the site listed on the NYSDEC Spills Incidents database or Environmental Site	ui. Provide date and summarize results of last inspection:	
or does the project site adjoin property which is now, or was at one time, used as a solid waste management facility? If Yes. i. Has the facility been formally closed? • If yes, cite sources/documentation: ii. Describe the location of the project site relative to the boundaries of the solid waste management facility: iii. Describe any development constraints due to the prior solid waste activities: g. Have hazardous wastes been generated, treated and/or disposed of at the site, or does the project site adjoin property which is now or was at one time used to commercially treat, store and/or dispose of hazardous waste? If Yes: i. Describe waste(s) handled and waste management activities, including approximate time when activities occurred: h. Potential contamination history. Has there been a reported spill at the proposed project site, or have any remedial actions been conducted at or adjacent to the proposed site? If Yes: i. Is any portion of the site listed on the NYSDEC Spills Incidents database or Environmental Site		
i. Has the facility been formally closed? • If yes, cite sources/documentation: ii. Describe the location of the project site relative to the boundaries of the solid waste management facility: iii. Describe any development constraints due to the prior solid waste activities: g. Have hazardous wastes been generated, treated and/or disposed of at the site, or does the project site adjoin property which is now or was at one time used to commercially treat, store and/or dispose of hazardous waste? If Yes: i. Describe waste(s) handled and waste management activities, including approximate time when activities occurred: h. Potential contamination history. Has there been a reported spill at the proposed project site, or have any remedial actions been conducted at or adjacent to the proposed site? If Yes: i. Is any portion of the site listed on the NYSDEC Spills Incidents database or Environmental Site Provide DEC ID number(s): Yes − Spills Incidents database Provide DEC ID number(s): Neither database ii. If site has been subject of RCRA corrective activities, describe control measures: iii. Is the project within 2000 feet of any site in the NYSDEC Environmental Site Remediation database? □ Yes ✓ No If yes, provide DEC ID number(s):	or does the project site adjoin property which is now, or was at one time, used as a solid waste management faci	
iii. Describe the location of the project site relative to the boundaries of the solid waste management facility: iii. Describe any development constraints due to the prior solid waste activities: g. Have hazardous wastes been generated, treated and/or disposed of at the site, or does the project site adjoin property which is now or was at one time used to commercially treat, store and/or dispose of hazardous waste? If Yes: i. Describe waste(s) handled and waste management activities, including approximate time when activities occurred: h. Potential contamination history. Has there been a reported spill at the proposed project site, or have any remedial actions been conducted at or adjacent to the proposed site? If Yes: i. Is any portion of the site listed on the NYSDEC Spills Incidents database or Environmental Site		□Yes□ No
iii. Describe any development constraints due to the prior solid waste activities: g. Have hazardous wastes been generated, treated and/or disposed of at the site, or does the project site adjoin property which is now or was at one time used to commercially treat, store and/or dispose of hazardous waste? If Yes: i. Describe waste(s) handled and waste management activities, including approximate time when activities occurred: h. Potential contamination history. Has there been a reported spill at the proposed project site, or have any remedial actions been conducted at or adjacent to the proposed site? If Yes: i. Is any portion of the site listed on the NYSDEC Spills Incidents database or Environmental Site	• If yes, cite sources/documentation:	
g. Have hazardous wastes been generated, treated and/or disposed of at the site, or does the project site adjoin property which is now or was at one time used to commercially treat, store and/or dispose of hazardous waste? If Yes: i. Describe waste(s) handled and waste management activities, including approximate time when activities occurred: h. Potential contamination history. Has there been a reported spill at the proposed project site, or have any remedial actions been conducted at or adjacent to the proposed site? If Yes: i. Is any portion of the site listed on the NYSDEC Spills Incidents database or Environmental Site		
g. Have hazardous wastes been generated, treated and/or disposed of at the site, or does the project site adjoin property which is now or was at one time used to commercially treat, store and/or dispose of hazardous waste? If Yes: i. Describe waste(s) handled and waste management activities, including approximate time when activities occurred: h. Potential contamination history. Has there been a reported spill at the proposed project site, or have any remedial actions been conducted at or adjacent to the proposed site? If Yes: i. Is any portion of the site listed on the NYSDEC Spills Incidents database or Environmental Site Yes No Remediation database? Check all that apply: Yes – Spills Incidents database Provide DEC ID number(s): Neither database iii. If site has been subject of RCRA corrective activities, describe control measures: iiii. Is the project within 2000 feet of any site in the NYSDEC Environmental Site Remediation database?		
property which is now or was at one time used to commercially treat, store and/or dispose of hazardous waste? If Yes: i. Describe waste(s) handled and waste management activities, including approximate time when activities occurred: h. Potential contamination history. Has there been a reported spill at the proposed project site, or have any remedial actions been conducted at or adjacent to the proposed site? If Yes: i. Is any portion of the site listed on the NYSDEC Spills Incidents database or Environmental Site	iii. Describe any development constraints due to the prior solid waste activities:	
i. Describe waste(s) handled and waste management activities, including approximate time when activities occurred: h. Potential contamination history. Has there been a reported spill at the proposed project site, or have any remedial actions been conducted at or adjacent to the proposed site? If Yes: i. Is any portion of the site listed on the NYSDEC Spills Incidents database or Environmental Site	property which is now or was at one time used to commercially treat, store and/or dispose of hazardous waste?	□Yes☑No
remedial actions been conducted at or adjacent to the proposed site? If Yes: i. Is any portion of the site listed on the NYSDEC Spills Incidents database or Environmental Site		ed:
remedial actions been conducted at or adjacent to the proposed site? If Yes: i. Is any portion of the site listed on the NYSDEC Spills Incidents database or Environmental Site		
i. Is any portion of the site listed on the NYSDEC Spills Incidents database or Environmental Site	remedial actions been conducted at or adjacent to the proposed site?	□Yes ☑ No
☐ Yes – Environmental Site Remediation database Provide DEC ID number(s): ☐ Neither database ii. If site has been subject of RCRA corrective activities, describe control measures: iii. Is the project within 2000 feet of any site in the NYSDEC Environmental Site Remediation database? ☐ Yes ► No If yes, provide DEC ID number(s):	i. Is any portion of the site listed on the NYSDEC Spills Incidents database or Environmental Site	□Yes□No
 ii. If site has been subject of RCRA corrective activities, describe control measures: iii. Is the project within 2000 feet of any site in the NYSDEC Environmental Site Remediation database? ☐ Yes No If yes, provide DEC ID number(s): 		
iii. Is the project within 2000 feet of any site in the NYSDEC Environmental Site Remediation database? ☐ Yes ✓ No If yes, provide DEC ID number(s):	☐ Neither database	
If yes, provide DEC ID number(s):	ii. If site has been subject of RCRA corrective activities, describe control measures:	
• • •		□Yes ☑ No
	• • •	

v. Is the project site subject to an institutional control			□Yes□No
 If yes, DEC site ID number:			
Describe any use limitations:			
Describe any engineering controls:Will the project affect the institutional or eng	······································		□Yes□No
Explain:	gineering controls in place?		
·			
-			_
E.2. Natural Resources On or Near Project Site			
a. What is the average depth to bedrock on the project	site?	2 feet	
b. Are there bedrock outcroppings on the project site? If Yes, what proportion of the site is comprised of bed	rock outcroppings?		□Yes ☑ No
c. Predominant soil type(s) present on project site:	Mardin Gravelly Silt Loam	87.2 %	
	Udorthents, Smoothed	12.8_% 	
d What is the account doubt to the contact table on the			
d. What is the average depth to the water table on the	· • • • • • • • • • • • • • • • • • • •	eet	
e. Drainage status of project site soils: Well Draine	d: <u>12.8</u> % of site Well Drained: 87.2% of site		
Poorly Drain			
f. Approximate proportion of proposed action site with		% of site	
	☐ 10-15%: ☐ 15% or greater:	% of site % of site	
g. Are there any unique geologic features on the projection			☐ Yes ✓ No
If Yes, describe:			
h. Surface water features.i. Does any portion of the project site contain wetland	ds or other waterbodies (including str	reams, rivers,	∐Yes ∕ No
ponds or lakes)? ii. Do any wetlands or other waterbodies adjoin the properties of	roject site?		Z Yes□No
If Yes to either <i>i</i> or <i>ii</i> , continue. If No, skip to E.2.i.			
<i>iii.</i> Are any of the wetlands or waterbodies within or a state or local agency?	adjoining the project site regulated by	y any federal,	✓ Yes □No
iv. For each identified regulated wetland and waterbo	dy on the project site, provide the follower and minor tribs		
 Lakes or Ponds: Name 		Classification	_
Wetlands: NameWetland No. (if regulated by DEC)		Approximate Size	
v. Are any of the above water bodies listed in the mos	at recent compilation of NYS water q	uality-impaired	□Yes ☑ No
waterbodies? If yes, name of impaired water body/bodies and basis	for listing as impaired:		
i. Is the project site in a designated Floodway?			□Yes Z No
j. Is the project site in the 100-year Floodplain?			□Yes Z No
k. Is the project site in the 500-year Floodplain?			□Yes ⊘ No
l. Is the project site located over, or immediately adjoi	ning, a primary, principal or sole sou	rce aquifer?	□Yes ⊘ No
If Yes: i. Name of aquifer:			
i. Ivanie of aquiter.			

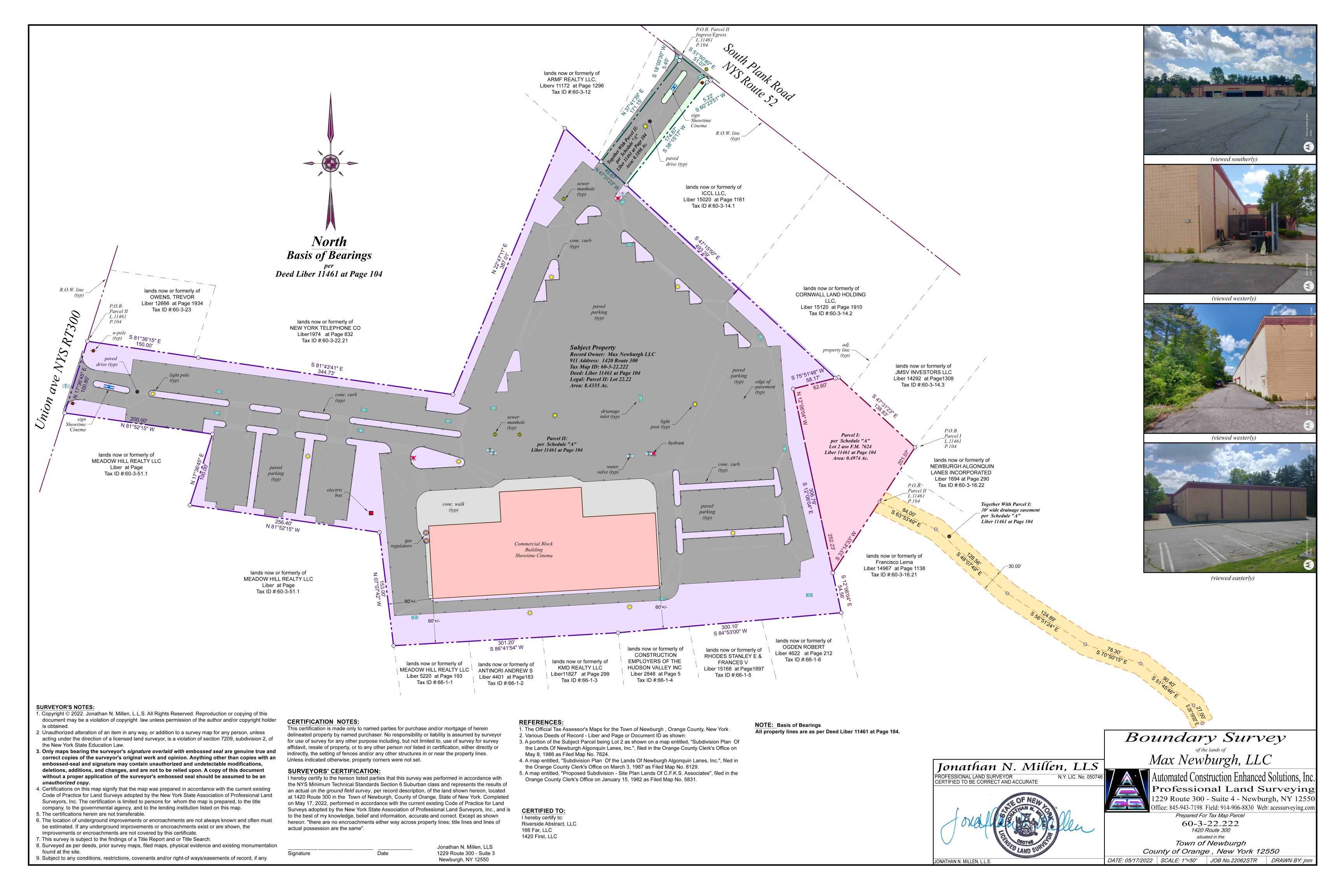
m. Identify the predominant wildlife species that occupy or use the project site: Typical Suburban Wildlife	
	
n. Does the project site contain a designated significant natural community? If Yes: i. Describe the habitat/community (composition, function, and basis for designation):	☐Yes Z No
 ii. Source(s) of description or evaluation: iii. Extent of community/habitat: Currently: acres 	
 Following completion of project as proposed: acres Gain or loss (indicate + or -): acres 	
 o. Does project site contain any species of plant or animal that is listed by the federal government or NYS as endangered or threatened, or does it contain any areas identified as habitat for an endangered or threatened spec If Yes: i. Species and listing (endangered or threatened): Indiana Bat 	
 p. Does the project site contain any species of plant or animal that is listed by NYS as rare, or as a species of special concern? If Yes: i. Species and listing: 	□Yes ☑ No
q. Is the project site or adjoining area currently used for hunting, trapping, fishing or shell fishing? If yes, give a brief description of how the proposed action may affect that use:	∐Yes Z No
E.3. Designated Public Resources On or Near Project Site	
a. Is the project site, or any portion of it, located in a designated agricultural district certified pursuant to Agriculture and Markets Law, Article 25-AA, Section 303 and 304? If Yes, provide county plus district name/number:	∐Yes No
b. Are agricultural lands consisting of highly productive soils present? i. If Yes: acreage(s) on project site? ii. Source(s) of soil rating(s):	□Yes ☑ No
c. Does the project site contain all or part of, or is it substantially contiguous to, a registered National Natural Landmark? If Yes: i. Nature of the natural landmark:	∐Yes Z No
d. Is the project site located in or does it adjoin a state listed Critical Environmental Area? If Yes: i. CEA name: ii. Basis for designation: iii. Designating agency and date:	□Yes ☑ No

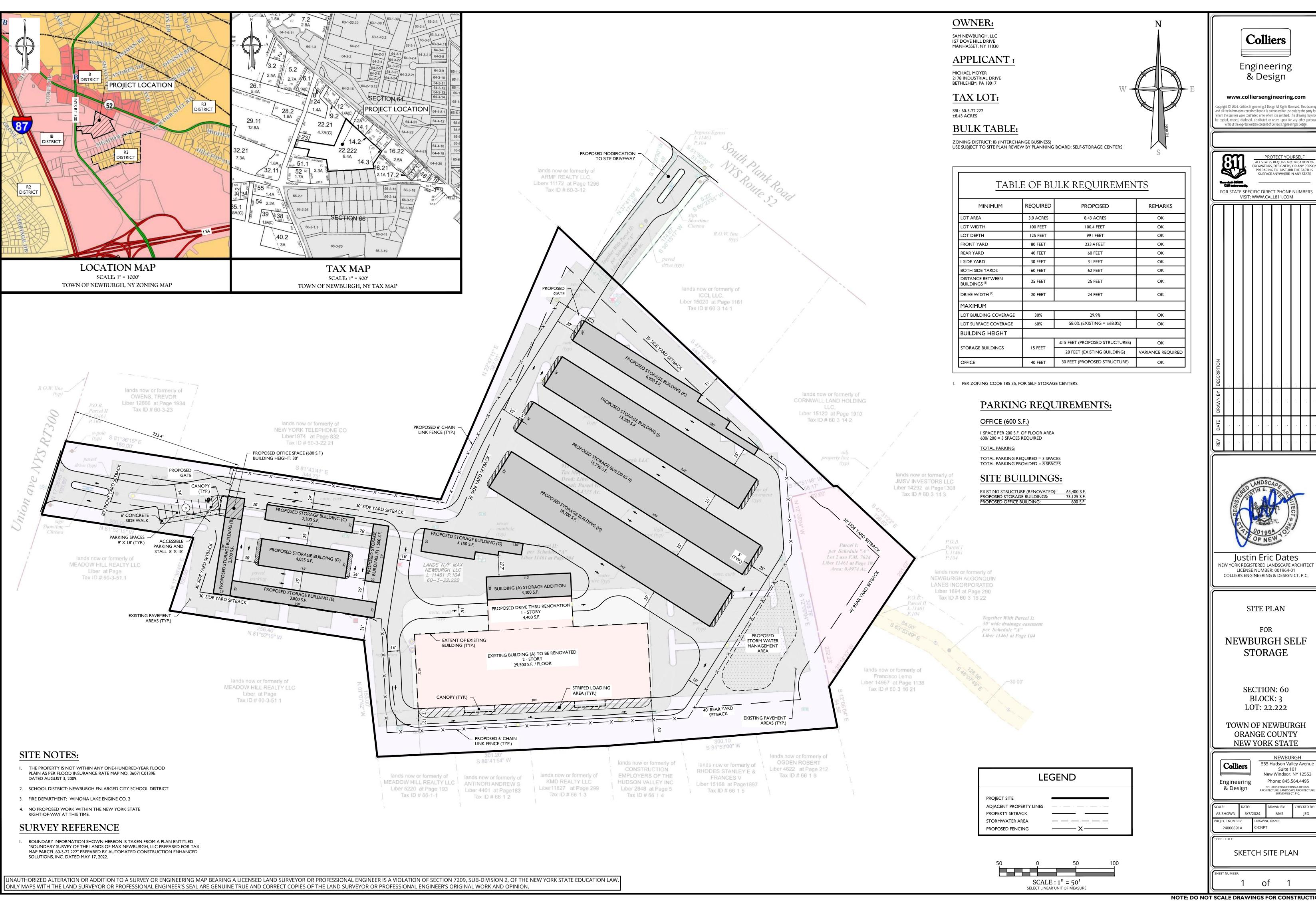
e. Does the project site contain, or is it substantially contiguous to, a building, archaeological site, or district which is listed on the National or State Register of Historic Places, or that has been determined by the Comm Office of Parks, Recreation and Historic Preservation to be eligible for listing on the State Register of Historic If Yes: i. Nature of historic/archaeological resource: Archaeological Site Historic Building or District ii. Name:	
iii. Brief description of attributes on which listing is based:	
f. Is the project site, or any portion of it, located in or adjacent to an area designated as sensitive for archaeological sites on the NY State Historic Preservation Office (SHPO) archaeological site inventory?	□Yes Z No
g. Have additional archaeological or historic site(s) or resources been identified on the project site? If Yes: i. Describe possible resource(s): ii. Basis for identification:	□Yes Z No
h. Is the project site within fives miles of any officially designated and publicly accessible federal, state, or loca scenic or aesthetic resource? If Yes: i. Identify resource: Storm King Mountain	
 ii. Nature of, or basis for, designation (e.g., established highway overlook, state or local park, state historic trai etc.): State Park iii. Distance between project and resource: 3,5 miles. 	l or scenic byway,
 i. Is the project site located within a designated river corridor under the Wild, Scenic and Recreational Rivers Program 6 NYCRR 666? If Yes: i. Identify the name of the river and its designation: 	☐ Yes No
ii. Is the activity consistent with development restrictions contained in 6NYCRR Part 666?	∏Yes∏No
F. Additional Information Attach any additional information which may be needed to clarify your project.	
If you have identified any adverse impacts which could be associated with your proposal, please describe those measures which you propose to avoid or minimize them.	e impacts plus any
G. Verification I certify that the information provided is true to the best of my knowledge.	
Applicant/Sponsor Name Justin E. Dates R.L.A. Date 3/7/2024 Colliers Engineering & Design	
Signature Title Department Manager	



B.i.i [Coastal or Waterfront Area]	No
B.i.ii [Local Waterfront Revitalization Area]	No
C.2.b. [Special Planning District]	Digital mapping data are not available or are incomplete. Refer to EAF Workbook.
E.1.h [DEC Spills or Remediation Site - Potential Contamination History]	Digital mapping data are not available or are incomplete. Refer to EAF Workbook.
E.1.h.i [DEC Spills or Remediation Site - Listed]	Digital mapping data are not available or are incomplete. Refer to EAF Workbook.
E.1.h.i [DEC Spills or Remediation Site - Environmental Site Remediation Database]	Digital mapping data are not available or are incomplete. Refer to EAF Workbook.
E.1.h.iii [Within 2,000' of DEC Remediation Site]	No
E.2.g [Unique Geologic Features]	No
E.2.h.i [Surface Water Features]	No
E.2.h.ii [Surface Water Features]	Yes
E.2.h.iii [Surface Water Features]	Yes - Digital mapping information on local and federal wetlands and waterbodies is known to be incomplete. Refer to EAF Workbook.
E.2.h.v [Impaired Water Bodies]	No
E.2.i. [Floodway]	No
E.2.j. [100 Year Floodplain]	No
E.2.k. [500 Year Floodplain]	No
E.2.I. [Aquifers]	No
E.2.n. [Natural Communities]	No
E.2.o. [Endangered or Threatened Species]	Yes
E.2.o. [Endangered or Threatened Species - Name]	Indiana Bat

E.2.p. [Rare Plants or Animals]	No
E.3.a. [Agricultural District]	No
E.3.c. [National Natural Landmark]	No
E.3.d [Critical Environmental Area]	No
E.3.e. [National or State Register of Historic Places or State Eligible Sites]	Digital mapping data are not available or are incomplete. Refer to EAF Workbook.
E.3.f. [Archeological Sites]	No
E.3.i. [Designated River Corridor]	No





NEWBURGH