

TOWN OF NEWBURGH PLANNING BOARD TECHNICAL REVIEW COMMENTS

PROJECT NAME: POPPY LANE PROJECT NO.: 2021-26

PROJECT LOCATION: SECTION 6, BLOCK 1, LOT 113, 114 & 115

REVIEW DATE: 15 OCTOBER 2021 MEETING DATE: 21 OCTOBER 2021

PROJECT REPRESENTATIVE: ENGINEERING AND SURVEYING PROPERTIES – ROSS WINGLOVITZ

- 1. As addressed in the applicant's cover letter, a previously approved subdivision filed in the County Clerk's office on 18 May 1988 as filed map # 88-66 contained a private roadway accessing three (3) lots. The roadway was not detailed at the time and was only referenced by notes on the plans. The applicant's representatives are requesting waivers for certain sections of the current street specifications which were adopted by the Town in 1991. The applicant's representatives have identified two (2) portions of the road specifications which they cannot meet including the negative grading from the existing Town roadway as well as provisions for a 50-foot diameter cul-de-sac. The applicant identifies that the following rationale for the waiver exists:
 - a. Subdivision pre-dates adoption of private road street specifications.
 - b. The construction specifications meet the majority of the current requirements.
 - c. Only three (3) lots are proposed accessing from the private road which is similar to that permitted access from shared driveway which would allow construction of lesser specifications if approved by the Town Board.
 - d. The road as proposed would be passable and safe.
- 2. The applicant's representatives are requested to identify if a Roadway Access and Maintenance Agreement was filed with the original subdivision, or if such documents can be filed at this time based on ownership of the underlying land of the roadway and the adjoining lots.
- **3.** Comments from jurisdictional emergency services should be received.
- **4.** The applicant's representatives are requested to evaluate the use of 12-inch HDPE minimum pipe size in the Town of Newburgh is 15-inch.
- **5.** It is recommended that an SWPPP be prepared as the project appears to impact greater than 1-acre of disturbance for a residential subdivision less than 5-acres. A Soil Erosion and Sediment Control Plan and coverage under the NYSDEC Stormwater SPDES Permit would be required.
- **6.** Note #3 on the filed subdivision map identifies a plot plan showing the proposed septic system design and well location prepared by a P.E. or LS must be submitted and approved by the Town

Building Inspector before a building permit can be issued. Status of the subsurface sanitary sewer disposal system should be addressed.

7. A Short EAF form should be submitted for the amended subdivision.

Respectfully submitted,

MHE Engineering, D.P.C.

Patril & Offenes

Patrick J. Hines

Principal

PJH/dns



Montgomery Office:

71 Clinton Street Montgomery, NY 12549 phone: (845) 457-7727 fax: (845) 457-1899 Warwick Office: 17 River Street Warwick, NY 10990 phone: (845) 986-7737 fax: (845) 986-0245

www.EngineeringPropertiesPC.com

October 7, 2021

Town of Newburgh Planning Board 21 Hudson Valley Professional Plaza Newburgh, NY 12550

ATTN: John P. Ewasutyn, Chairman

RE: W.O. # 1493.01 POPPY LANE

SECTION 6, BLOCK 1, LOTS 113, 114, AND 115, OFF OF LESTER CLARK ROAD LOTS 2, 3 & 4 OF THE MARTUSCELLO SUBDIVISION, FILED MAP #8866 5/18/1988 APPLICATION TO PLANNING BOARD

Dear Chair Ewasutyn and members of the Board,

This letter and the attached plans constitute the property owner, Wise Equities Group, LLC's application to the Planning Board pursuant to Section 161-25 of the Town Street Specifications to determine the applicability and if necessary waive certain technical requirements of the street specifications and it relates to the construction of the road to serve the Martuscello subdivision.

The Martuscello subdivision which includes the right-of-way layout of a private road was approved in 1988 and filed in the County Clerks' office on 5/18/1988 as map # 8866. Therefore, all lots are existing lots. As stated above, this filed map depicted the lot layout and the layout for the road, but did not include any road specifications.

The Town Street Specifications Section 161-1B specifically exempts any subdivision approved prior to the adoption of the street specifications in 1991. This subdivision was approved in 1988 prior to adoption of these specifications. The applicant has approached the Town Highway and Building Departments for some guidance on this matter. While the applicant would like to meet the current Town Specifications for Private Roads, it would be impossible to meet all requirements based on the approved subdivision's layout. Specifically, the following specifications cannot be met:

- 1. §161-15C requires a negative two percent (-2%) grade from the edge of pavement to the start of the right-of-way. Due to the existing grade in the area, it is not feasible to provide this while also providing proper drainage in the area. Specifically, providing the drainage ditches along the private road, required by the private road cross section in §161-16, and providing catch basins to collect the stormwater from the private road and outlet it to daylight.
- 2. §161-8 requires dead end roads, such as the proposed one, to be provided with a 50-foot diameter cul-de-sac. Due to the length of the proposed road, this would not meet fire access standards, and due to the existing grade in the area, an alternative turnaround is

proposed that would provide sufficient fire truck turnaround space and would fit within the existing right-of-way easement.

We have been advised by the Planning Board and Town Board's engineering consultant via email that we should apply to this board seeking a waiver of these specific conditions. The Town's Highway Specifications do vest the Planning Board with the authority to interpret the street specs via section 161-25 which provides:

"§ 161-25 Interpretation.

Final decision as to the interpretation of any part of these street specifications shall rest with the Town Planning Board, which is hereby empowered, pursuant to Town Law § 280-a, to require private roads to be improved to its satisfaction in accordance with the standards and specifications approved by the Town Board herein."

We also would like to note that §157-1B of the Town stormwater requirements, adopted in 1995 and amended in 2009, states:

"The amended limitations on construction of stormwater management facilities imposed herein specifically do not apply to mapped subdivisions, developments and site plans which have been finally approved by the Town of Newburgh Planning Board or other authorized authority for which a final map has been filed in the office of the Orange County Clerk or Town offices, as required by law. Previously enacted limitations remain in effect for those projects."

Given the facts that:

- 1. This subdivision predated the adoption of the private road street specifications
- 2. The construction specifications meet the great majority of the current requirements
- 3. There will only be 3 lots accessing from the private road which is similar to that permitted access from a shared driveway which would be constructed to lesser specifications
- 4. The road as proposed will be passable and safe

Based upon all of this we are requesting that the Planning Board authorize construction of this private road based upon the design provided. If you have any additional questions and/or comments, please don't hesitate to contact this office. We have enclosed the following information for your review:

- Plans for the private road (3 sheets), dated 10/7/21
- Application forms signed by the applicant
- Planning Board application checklist
- Checks for application fee of \$700 and escrow of \$2,200
- Short Environmental Assessment Form
- Survey of the property by CV Associates NY
- Original subdivision, filed map # 8866

Sincerely,

Engineering & Surveying Properties, PC

Ross Winglovitz, P.E.

Principal

cc: Joel Weiss, Wise Equities
John Cappello, Esq

Daniel Getz Project Engineer

TOWN OF NEWBURGH APPLICATION FOR SUBDIVISION/SITE PLAN REVIEW

RETURN TO: Town of Newburgh Planning Board 308 Gardnertown Road Newburgh, New York 12550

	Poppy Lane	sion/Site Plan (Project name):
Ω	wner of I and	s to be reviewed:
U	Name	Wise Equities Group, LLC
	Address	20 Chevron Street, Suite 201
	Audiess	Monroe, NY 10950
	Phone	(845) 666-9595
	A HOHC	
Δ	nnlicant Infor	mation (If different than owner):
	Name	(same as owner)
	Address	
	Addiess	
	Danracantati	ve Joel Weiss
	Phone	(845) 666-9595
	Fax	(845) 704-1309
	Email	jw@jwconsultinginc.com
	Eman	
c.	hdivision/Sit	e Plan prepared by:
SI	Name	Engineering & Surveying Properties, PC
		17 River Street
	Address	Warwick, NY 10990
		4481 WICK, 141 10330
	.	(845) 986-7737 (phone) / (845) 986-0245 (fax)
	Phone/Fax	(040) 980-1101 (priorie) / (040) 980-0240 (lax)
_		
L		ds to be reviewed: r Clark Road, between 114 and 118 Lester Clark Road
	North of Lester	Clark Road, Detween 114 and 116 Lester Clark Road
	ÅΡ	Fire District Middlehope
	one AR	Fire District Middlehope School District Marlboro Central
	creage 5.93 ±	A T TO A LIGHT AND A CONTRAL

Numbe	escription and Purpose of r of existing lots 3 change		of proposed lots	(no change proposed
	n review			
	g and grading			
Other	authorize construc	tion of private roa	<u>d</u>	
THE PROJECT	s or other restrictions on	property:		ATIVE OF
(Descri	be generally) private road r	ignt-ot-way per nied	plat	
	signed hereby requests a application and schedul	ing for an app	earance on an ag	
Signature		Title	President	
Date:	9/30/21			

<u>NOTE:</u> If property abuts and has its access to a County or State Highway or road, the following information must be placed on the subdivision map or site plan: entrance location, entrance profile, sizing of pipe (minimum length of pipe to be 24 feet).

The applicant will also be required to submit an additional set of plans, narrative letter and EAF if referral to the Orange County Planning Department is required under General Municipal Law Section 239.

TOWN OF NEWBURGH PLANNING BOARD

Poppy Lane

PROJECT NAME

CHECKLIST FOR MAJOR/MINOR SUBDIVISION AND/OR SITE PLAN

1. The following items shall be submitted with a COMPLETED Planning Board Application Form.
1. Environmental Assessment Form As Required
2. \(\sqrt{Proxy Statement} \)
3 Application Fees
4. Completed Checklist (Automatic rejection of application without checklist)
II. The following checklist items shall be incorporated on the Subdivision Plat or Site Plan prior to consideration of being placed on the Planning Board Agenda. Non-submittal of the checklist will result in application rejection.
1. V Name and address of applicant
2 Name and address of owner (if different from applicant)
3. V Subdivision or Site Plan and Location
4. V Tax Map Data (Section-Block-Lot)
5. Location map at a scale of 1" = 2,000 ft. or less on a tax map or USCGS map base only with property outlined
6. N/A Zoning table showing what is required in the particular zone and what applicant is proposing. A table is to be provided for each proposed lot
7. N/A Show zoning boundary if any portion of proposed site is within or adjacent to a different zone
8 Date of plan preparation and/or plan revisions
9. \checkmark Scale the plan is drawn to (Max 1" = 100")
10. V North Arrow pointing generally up

11. \square Surveyor,s Certification 12. Surveyor's seal and signature 13. V Name of adjoining owners 14. N/A _Wetlands and 100 ft. buffer zone with an appropriate note regarding D.E.C. or A.C.O.E. requirements 15. N/A Flood plain boundaries 16. N/A Certified sewerage system design and placement by a Licensed Professional Engineer must be shown on plans in accordance with Local Law #1 1989 17. \checkmark Metes and bounds of all lots 18. \(\sqrt{} \) Name and width of adjacent streets; the road boundary is to be a minimum of 25 ft. from the physical center line of the street 19. Show existing or proposed easements (note restrictions) 20. Right-of-way width and Rights of Access and Utility Placement 21. \times Road profile and typical section (minimum traveled surface, excluding shoulders, is to be 18 ft. wide) 22. N/A Lot area (in sq. ft. for each lot less than 2 acres) 23. N/A Number of lots including residual lot 24. N/A Show any existing waterways 25. 🗸 A note stating a road maintenance agreement is to be filed in the County Clerk's Office where applicable 26. TBP Applicable note pertaining to owners review and concurrence with plat together with owner's signature 27. Show any improvements, i.e. drainage systems, water lines, sewer lines, etc. 28.
Show all existing houses, accessory structures, wells and septic systems on and within 200 ft. of the parcel to be subdivided 29. Show topographical data with 2 or 5 ft. contours on initial submission

30. V Indicate any refere date and previous	ence to a previous subdivision, i.e. filed map number lot number
	own Board approval of name is required, and notes on services will be provided and a street sign (per to shed and installed
32 Number of acres to	be cleared or timber harvested
33. TBP Estimated or know from the site	n cubic yards of material to be excavated and remo
34. TBP Estimated or know	n cubic yards of fill required
35 The amount of grate to readiness	ding expected or known to be required to bring the
	of site preparation which falls within the 100 ft. buffor within the Critical Environmental Area. Please expends
37. N/A Any amount of site course on the site. P	preparation within a 100 year floodplain or any wa lease explain in sq. ft. or cubic yards. ners within 500 feet of all parcels to be developed (se
37. N/A Any amount of site course on the site. Plant of property own attached statement) The plan for the proposed site.	preparation within a 100 year floodplain or any wa lease explain in sq. ft. or cubic yards. ners within 500 feet of all parcels to be developed (se
37. N/A Any amount of site course on the site. Plants of property own attached statement)	preparation within a 100 year floodplain or any wa lease explain in sq. ft. or cubic yards. ners within 500 feet of all parcels to be developed (see ubdivision or site has been prepared in accordance
37. N/A Any amount of site course on the site. Plant of property own attached statement) The plan for the proposed site.	preparation within a 100 year floodplain or any wa lease explain in sq. ft. or cubic yards. ners within 500 feet of all parcels to be developed (se
37. N/A Any amount of site course on the site. Plant of property own attached statement) The plan for the proposed site.	preparation within a 100 year floodplain or any wa lease explain in sq. ft. or cubic yards. ners within 500 feet of all parcels to be developed (so ubdivision or site has been prepared in accordance
37. N/A Any amount of site course on the site. Plants of property own attached statement) The plan for the proposed sthis checklist. This list is designed to be a second course on the site. Plants of property own attached statement)	preparation within a 100 year floodplain or any wa lease explain in sq. ft. or cubic yards. ners within 500 feet of all parcels to be developed (so ubdivision or site has been prepared in accordance By: Licensed Professional

TOWN OF NEWBURGH APPLICATION FOR CLEARING AND GRADING

Name of applicant: <u>W</u>	/ise Equities Group, L	LC c/o Joel We	iss
Name of owner on pres			
Address of owner: 20) Chevron Street, Suit	te 201, Monroe	NY 10950
Telephone number of o			
Telephone number of a			
State whether applican	t is owner, lessee, ager	it, architect, eng	ineer or contractor:
Location of land on who on the north side, bet			ester Clark Road
Section: 6 B	lock: <u>1</u> Lo	t: <u>113, 1</u> 14, & 11	5 Sub. Div.:
Zoning District of Prop	erty: AR	Size of Lot:	5.93 acres ± total
Area of lot to be cleare	d or graded: 3.5 acre	es ±	
Proposed completion o			
Name of contractor/ag	ent, if different than o	wner:	
Address:			
Telephone number: _			
Date of Planning Board	i Approval:		(if required)
I hereby agree to hold	the Town of Newburgl	n harmless from	any claims arising
from the proposed acti Signature of owner:	•	Dat	e: 9/30/21
Signature of applicant	(if different than owne	er):	
TOWN ACTION:			
Examined:		20	
Approved:		20	
Disapproved:		20	

FEE LAW SUMMARY

PENDING APPLICATIONS

All applicants with matters pending before the Planning Board as of the effective date of this local law shall be required to post as escrow in the manner and upon the terms and conditions set forth below:

- (a) The Planning Board, in consultation with the applicant, shall compute the amount of the escrow to be posted with the Town. Such amount shall be reasonably related to the costs attendant to the Town's review of the application as of the effective date of this local law. Under no circumstances shall the escrow include amounts attributable to any costs incurred by the Town prior to the effective date of this local law.
- (b) Once computed and established by Resolution of the Planning Board, the applicant shall, within fifteen (15) days of said resolution, post escrow fees with the Secretary of the Planning Board. Failure to deliver the said escrow fees may result in delay of the further processing of the application.

SEVERABILITY

In the event a court of law determined that any provision of this chapter is unenforceable, then only that provision shall be affected and all other provisions shall be fully enforceable.

EFFECTIVE DATE:

This local law shall take effect immediately upon filing in the Office of the Secretary of State.

FEE ACKNOWLEDGEMENT

The town of Newburgh Municipal Code sets forth the schedule of fees for applications to the Planning Board. The signing of this application indicates your acknowledgement of responsibility for payment of these fees to the Planning Board for review of this application, including, but not limited to escrow fees for professional services (planner/consultant, engineering, legal), public hearing and site inspection. Applicant's submissions and resubmissions are not complete and will not be considered by the planning board or placed upon its agenda unless all outstanding fees have been paid. Fees incurred after the stamping of plans will remain the responsibility of the applicant prior to approval of a building permit or certificate of occupancy. Fee schedules are available from the Planning Board Secretary and are on the Town's website.

Joel Weiss	<u> </u>
APPLICANT'S	NAME (printed)
Joel	Lilan
APPLICANTS S	SIGNATURE
9/30/21	
DATE	

Note: if the property abuts and has access to a County or State Highway or road, the following information must be place on the subdivision map: entrance location, entrance profile, sizing of drainage pipe (minimum length of pipe to be twenty-four (24) feet).

PLANNING BOARD DISCLAIMER STATEMENT TO APPLICANTS

The applicant is advised that the Town of Newburgh Municipal Code, which contains the Town's Zoning Law, is subject to amendment. Submission of an application to this Board does not grant the applicant any right to continued review under the Code's current standards and requirements. It is possible that the applicant will be required to meet changed standards or new Code requirements made while the application is pending.

An approval by this Board does not constitute permission, nor grant any right to connect to or use municipal services such as sewer, water or roads. It is the applicant's responsibility to apply for and obtain the Town of Newburgh and other agency approvals not within this Board's authority to grant.

The applicant hereby acknowledges, consents, and agrees to the above.

9/30/21	Joel Weiss
DATED	APPLICANT'S NAME (printed)

APPLICANT'S SIGNATURE

DISCLOSURE ADDENDUM STATEMENT TO APPLICATION. PETITION AND REQUEST

Mindful of the provisions of Section 809 of the General Municipal Law of the State of New York, and of the Penal provisions thereof as well, the undersigned applicant states that no State Officer, Officer or Employee of the Town of Newburgh, or Orange County, has any interest, financial or otherwise, in this application or with, or in the applicant as defined in said Statute, except the following person or persons who is or are represented to have only the following type of interest, in the nature and to the extent hereinafter indicated: NONE NAME, ADDRESS, RELATIONSHIP OR INTEREST (financial or otherwise) This disclosure addendum statement is annexed to and made a part of the petition, application and request made by the undersigned applicant to the following Board or Officer of the Town of Newburgh. TOWN BOARD PLANNING BOARD **ZONING BOARD OF APPEALS** ZONING ENFORCEMENT OFFICER **BUILDING INSPECTOR** OTHER 9/30/21 INDIVIDUAL APPLICANT DATED Wise Equities Group, LLC CORPORATE OR PARTNERSHIP APPLICANT BY: Joel Weiss (Partner) (Vice-Pres.) (Pres.)

(Sec.) (Treas.)

AGRICULTURAL DATA STATEMENT

(Required pursuant to Agricultural and Markets Law §305-a for applications for site plan approvals, use variances and subdivision approvals that will occur on property within a County Agricultural District containing an active farm operation or on property with boundaries within five hundred feet of an active farm operation located in a County Agricultural District)

Name and address of the applicant:	Wise Equities Group, LLC 20 Chevron Road, Suite 201 Monroe, NY 10950
Description of the proposed project:	construction of private road
Location of the proposed project: Normal numbers 114 and 118	orth side of Lester Clark Road, between house
	er(s) of land within a County Agricultural perations and located within five hundred feet of
The Boundary of the project property	
A tax map or other map showing the location of the identified farm operat	site of the proposed project relative to the
Joel Julan	
APPLICANT'S SIGNATURE	
9/30/21	
DATE	

PROXY

(OWNER) Joel Weiss , DI	EPOSES AND SAYS THAT HE/SHE
RESIDES AT 20 Chause (1) #3 IN THE COUNTY OF _Olange	101 MONES MY 10950
IN THE COUNTY OF Ofwas	
101	
AND STATE OFNEW YOLK	
AND THAT HE/SHE IS THE OWNER IN	FEE OF Section 6, Block 1, Tax Lots
113, 114, and 115 in the Town of Newbu	
113, 114, and 113 in the 100m of 100ms	
WHICH IS THE PREMISES DESCRIBE	D IN THE FOREGOING
APPLICATION AS DESCRIBED THERE	IN TO THE TOWN OF NEWBURGH
PLANNING BOARD AND Engineering & S	Surveying Properties, PC IS AUTHORIZED
TO REPRESENT THEM AT MEETINGS	OF SAID BOARD.
DATED: /0/6/2021	OWNERS SIGNATURE
	OWNERS SIGNATURE
	Joel Weiss
	OWNERS NAME (printed)
	and a graff
	WITNESS' SIGNATURE
NAMES OF ADDITIONAL	하는 사일하실 하는 다음이 있다.
REPRESENTATIVES	AGREL
	WITNESS' NAME (printed)
demolities have	
Signed o affilmed	
10-0-2021 July	
AARON APPEL	
Notary Public - State of New York NO. 01AP6212362	
Qualified in Orange County My Commission Expires (2 13 301)	

Short Environmental Assessment Form Part 1 - Project Information

Instructions for Completing


Part 1 – Project Information. The applicant or project sponsor is responsible for the completion of Part 1. Responses become part of the application for approval or funding, are subject to public review, and may be subject to further verification. Complete Part 1 based on information currently available. If additional research or investigation would be needed to fully respond to any item, please answer as thoroughly as possible based on current information.

Complete all items in Part 1. You may also provide any additional information which you believe will be needed by or useful to the lead agency; attach additional pages as necessary to supplement any item.

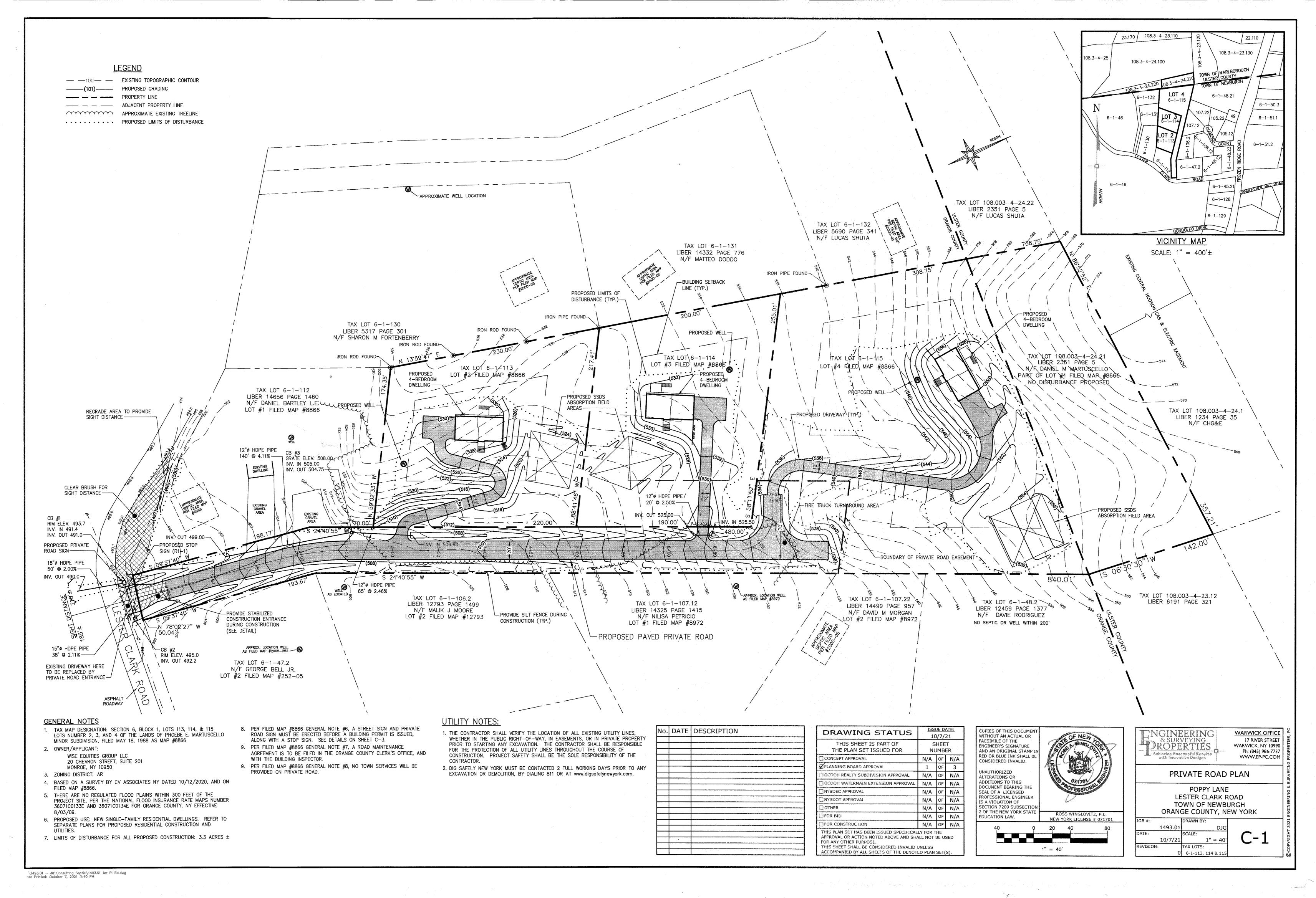
Part 1 - Project and Sponsor Information		
Name of Action or Project:		
Poppy Lane		
Project Location (describe, and attach a location map):		
Between 114 and 118 Lester Clark Road, Town of Newburgh Tax Lots 6-1-113, 114, and 115	, including Town of Marlboro	ugh 108.3-4-24.1
Brief Description of Proposed Action:		
Applicant requests authorization to construct a private road to serve three proposed 4-bedroc Lots 2, 3 and 4 of the Martuscello Subdivision filed in 1988, which proposed a private road.	om single-family residential dv	vellings. The properties are
Name of Applicant or Sponsor:	Telephone: 845-666-959	5
Wise Equities Group, LLC	E-Mail: jw@jwconsulting	inc.com
Address:		
20 Chevron Street		
City/PO:	State:	Zip Code:
Monroe	NY	10950
1. Does the proposed action only involve the legislative adoption of a plan, local administrative rule, or regulation?	al law, ordinance,	NO YES
If Yes, attach a narrative description of the intent of the proposed action and the	environmental resources th	nat 🔽 🗀
may be affected in the municipality and proceed to Part 2. If no, continue to ques		
2. Does the proposed action require a permit, approval or funding from any other of Yes, list agency(s) name and permit or approval:	er government Agency?	NO YES
11 1 cs, list agency(s) name and permit of approvar.		
3. a. Total acreage of the site of the proposed action?	5.93 ± acres	
b. Total acreage to be physically disturbed?c. Total acreage (project site and any contiguous properties) owned	3.3 ± acres	
or controlled by the applicant or project sponsor?	5.93 ± acres	
4. Check all land uses that occur on, are adjoining or near the proposed action:		
5. Urban Z Rural (non-agriculture) Industrial Commercia	al 🗹 Residential (subu	rban)
Forest Agriculture Aquatic Other(Spe	cify):	
☐ Parkland		

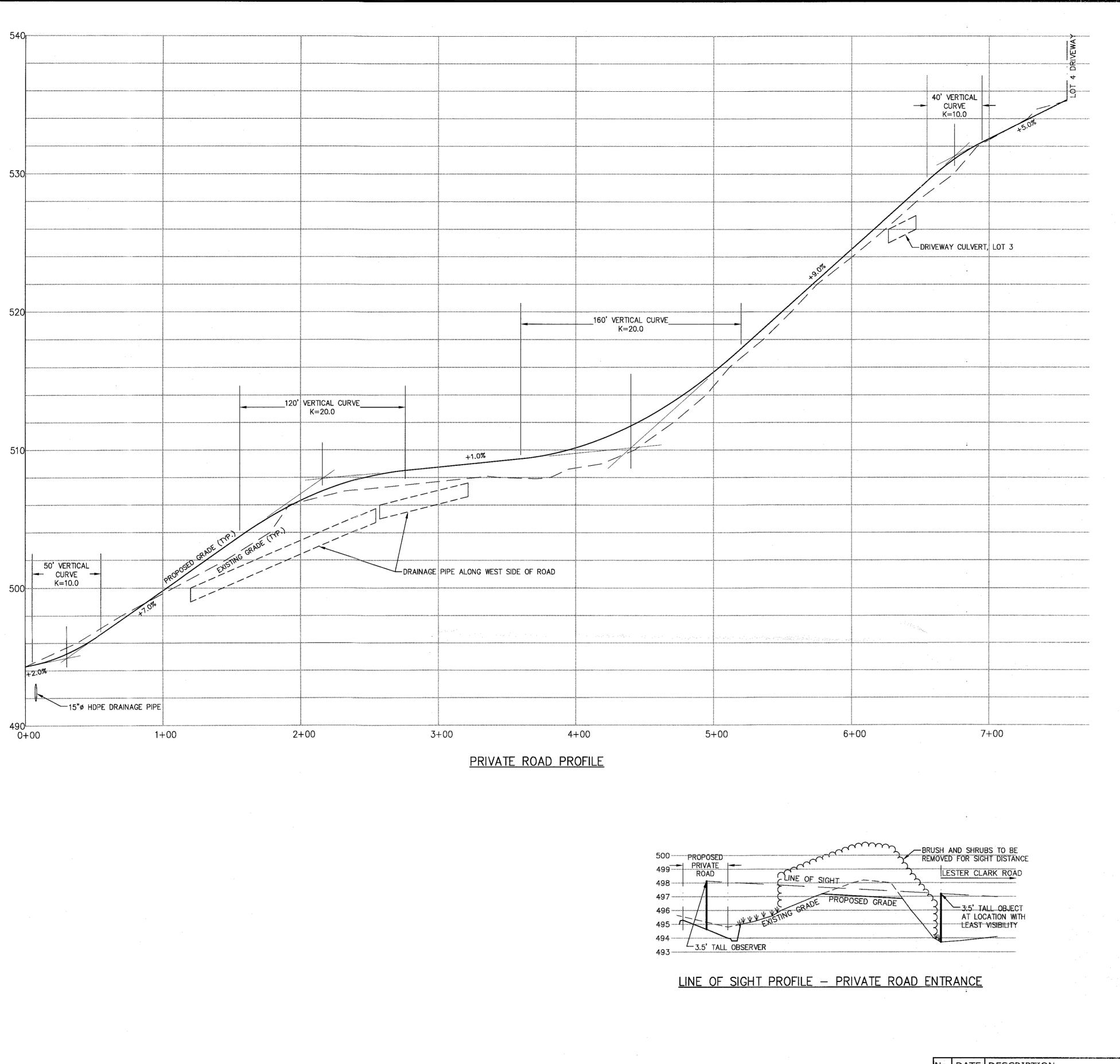
5. Is the proposed action,	NO	YES	N/A
a. A permitted use under the zoning regulations?		V	
b. Consistent with the adopted comprehensive plan?		N	
6. To the proposed ention consistent with the prodominant character of the evicting built or natural landscape?		NO	YES
6. Is the proposed action consistent with the predominant character of the existing built or natural landscape?			\square
7. Is the site of the proposed action located in, or does it adjoin, a state listed Critical Environmental Area?		NO	YES
If Yes, identify:	 .	V	
		NO	YES
8. a. Will the proposed action result in a substantial increase in traffic above present levels?		<u>NO</u>	
b. Are public transportation services available at or near the site of the proposed action?			
c. Are any pedestrian accommodations or bicycle routes available on or near the site of the proposed action?		N	
9. Does the proposed action meet or exceed the state energy code requirements?		NO	YES
If the proposed action will exceed requirements, describe design features and technologies:			
	 .		V
10. Will the proposed action connect to an existing public/private water supply?		NO	YES
If No, describe method for providing potable water:	 .		
new individual private wells	·		
11. Will the proposed action connect to existing wastewater utilities?		NO	YES
		110	TES
If No, describe method for providing wastewater treatment:	······································		
			
12. a. Does the project site contain, or is it substantially contiguous to, a building, archaeological site, or district	et	NO	YES
which is listed on the National or State Register of Historic Places, or that has been determined by the Commissioner of the NYS Office of Parks, Recreation and Historic Preservation to be eligible for listing on the State Register of Historic Places?)	V	
State Register of Historic Fraces?			
b. Is the project site, or any portion of it, located in or adjacent to an area designated as sensitive for archaeological sites on the NY State Historic Preservation Office (SHPO) archaeological site inventory?			
13. a. Does any portion of the site of the proposed action, or lands adjoining the proposed action, contain		NO	YES
wetlands or other waterbodies regulated by a federal, state or local agency?			\
b. Would the proposed action physically alter, or encroach into, any existing wetland or waterbody?			
If Yes, identify the wetland or waterbody and extent of alterations in square feet or acres:			
	<u> </u>		

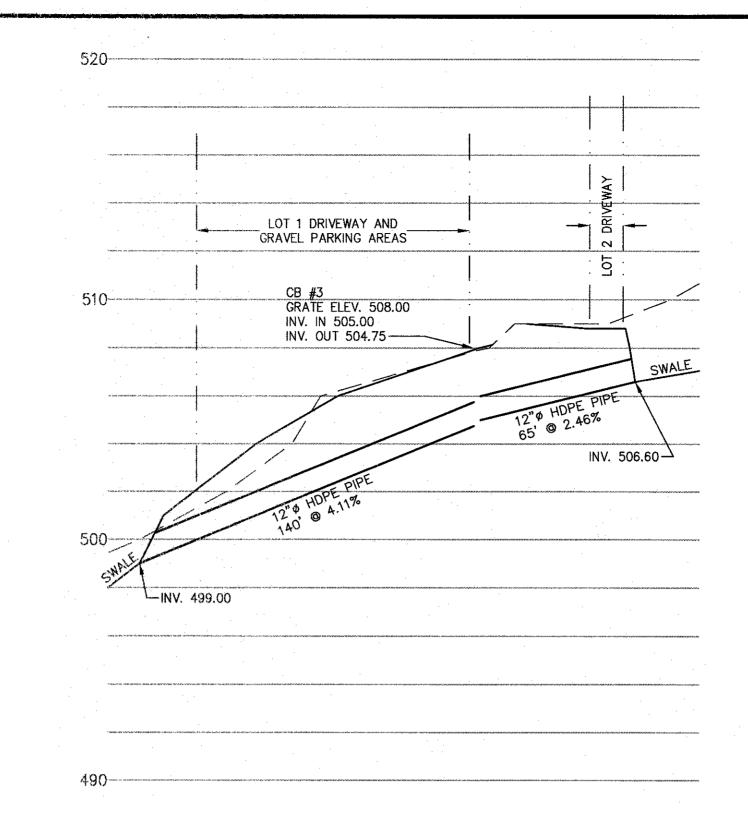
14. Identify the typical habitat types that occur on, or are likely to be found on the project site. Check all that apply:		
☐Shoreline ☑ Forest ☐ Agricultural/grasslands ☐ Early mid-successional		
☐ Wetland ☐ Urban ☑ Suburban		
15. Does the site of the proposed action contain any species of animal, or associated habitats, listed by the State or	NO	YES
Federal government as threatened or endangered?		
16. Is the project site located in the 100-year flood plan?	NO	YES
	V	
17. Will the proposed action create storm water discharge, either from point or non-point sources? If Yes,	NO D	YES 🗸
a. Will storm water discharges flow to adjacent properties?		✓
b. Will storm water discharges be directed to established conveyance systems (runoff and storm drains)? If Yes, briefly describe:		
18. Does the proposed action include construction or other activities that would result in the impoundment of water or other liquids (e.g., retention pond, waste lagoon, dam)? If Yes, explain the purpose and size of the impoundment:	NO NO	YES
19. Has the site of the proposed action or an adjoining property been the location of an active or closed solid waste management facility? If Yes, describe:	NO	YES
The control of the co		
20. Has the site of the proposed action or an adjoining property been the subject of remediation (ongoing or completed) for hazardous waste?	NO	YES
If Yes, describe:		
I CERTIFY THAT THE INFORMATION PROVIDED ABOVE IS TRUE AND ACCURATE TO THE BI MY KNOWLEDGE Engineer for the Applicant Applicant/sponsor/ngme: Boss Winglovitz, PE Date: 10-07-1964	EST OF	
Signature:Title: Engineer for the Applicant		- - <u></u>
rang Karangan ang Karang 🖊 🖊 ang kanang ang Karangan ang Karangan ang Karangan an		



Part 1 / Question 7 [Critical Environmental Area]	
Part 1 / Question 12a [National or State Register of Historic Places or State Eligible Sites]	No
Part 1 / Question 12b [Archeological Sites]	No
Part 1 / Question 13a [Wetlands or Other	Yes - Digital mapping information on local and federal wetlands and
Regulated Waterbodies]	waterbodies is known to be incomplete. Refer to EAF Workbook.
Regulated Waterbodies] Part 1 / Question 15 [Threatened or	waterbodies is known to be incomplete. Refer to EAF Workbook.








DRAINAGE PROFILE AT DRIVEWAYS FOR LOTS 1 & 2

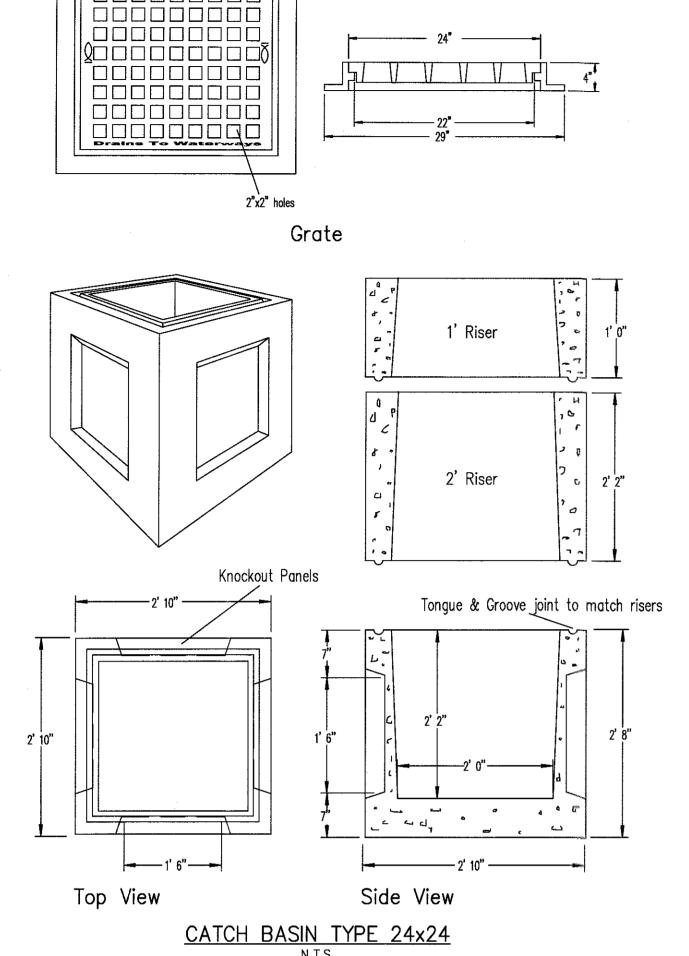
No.	DATE	DESCRIPTION
		d Amagada hada kanada k
		والمهارية والمراح والم
	****	Annual services and the services are services and the services are services and the services and the services and the services are services and the services and the services are services and the servi
	,	
		THE RESERVE THE PARTY OF THE PA
	`	

DRAWING STATUS	ISSUE DATE: 10/7/21		
THIS SHEET IS PART OF THE PLAN SET ISSUED FOR	SHEET NUMBER		
CONCEPT APPROVAL	N/A	OF	N/A
PLANNING BOARD APPROVAL	2	QF	3
OCDOH REALTY SUBDIVISION APPROVAL	N/A	OF	N/A
OCDOH WATERMAIN EXTENSION APPROVAL	N/A	QF	N/A
□NYSDEC APPROVAL	N/A	OF	N/A
[]NYSDOT APPROVAL	N/A	OF	N/A
OTHER	N/A	OF	N/A
☐FOR BID	N/A	ΟF	N/A
☐FOR CONSTRUCTION	N/A	OF	N/A
THIS PLAN SET HAS BEEN ISSUED SPECIFICAL APPROVAL OR ACTION NOTED ABOVE AND SHAFOR ANY OTHER PURPOSE. THIS SHEET SHALL BE CONSIDERED INVALID ACCOMPANIED BY ALL SHEETS OF THE DENOT	JNLESS	BE U	



ENGINEERING & SURVEYING PROPERTIES Achieving Successful Results with Innovative Designs WARWICK OFFICE 17 RIVER STREET WARWICK, NY 10990 Ph: (845) 986-7737 WWW.EP-PC.COM **PROFILES** POPPY LANE LESTER CLARK ROAD TOWN OF NEWBURGH ORANGE COUNTY, NEW YORK

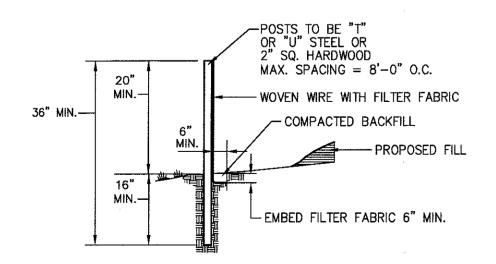
C-2 TAX LOTS: 0 6-1-113, 114 & 115



- 1. CATCH BASIN SHALL BE PRECAST CONCRETE MODEL CB-2x2 AS MANUFACTURED BY WOODARD'S CONCRETE PRODUCTS, INC., BULLVILLE NY, OR APPROVED EQUAL. 2. CONCRETE MIN. STRENGTH: 4,000 PSI AT 28 DAYS
- 3. STEEL REINFORCEMENT: #4 REBAR / ASTM A615 4. CONSTRUCTION JOINT: SEALED WITH BUTYL RUBBER SEALANT OR EQUIVALENT 5. LOAD RATING: H20 / ASTM C857
- 6. GRATE SHALL BE WOODARD'S CONCRETE PRODUCTS CAST IRON FRAME AND GRATE MODEL GRATE-24x24x4 OR APPROVED EQUAL.

SOIL EROSION NOTES

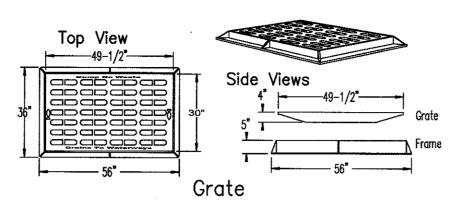
- 1. SILT FENCE BARRIERS SHALL BE INSTALLED PRIOR TO CONSTRUCTION.
- 2. DISTURBANCE TO BE LIMITED TO THE MINIMUM NECESSARY FOR THE GRADING AND CONSTRUCTION OF THE DWELLING, DRIVEWAY, LAWN, UTILITIES, ETC.
- 3. TEMPORARY SEEDING WITH ANNUAL RYE GRASS OR OTHER RAPID GROWING MIXTURE SHALL BE PERFORMED ON DISTURBED SOIL REMAINING
- VACANT FOR MORE THAN 14 DAYS AS FOLLOWS: a. SEED WITH ANNUAL RYEGRASS (2.5 LBS. PER 1,000 SQ. FT.)
- b. MULCH WITH STRAW (90 LBS. PER 1,000 SQ. FT.) 4. ALL DISTURBED AREAS TO BE MULCHED TO PREVENT EROSION, THE CONTRACTOR SHALL COMPLY WITH ALL REQUESTS OF THE VILLAGE ENGINEER OR BUILDING INSPECTOR DURING CONSTRUCTION WITH
- REGARD TO EROSION CONTROL DEVICES. 5. EROSION CONTROL MEASURES SHALL REMAIN IN PLACE AND BE MAINTAINED
- BY THE CONTRACTOR UNTIL PERMANENT STABILIZATION HAS BEEN ESTABLISHED. 6. DISTURBED PORTIONS OF THE SITE WHERE CONSTRUCTION ACTIVITY CEASES SHALL BE STABILIZED WITH PERMANENT SEED NO LATER THAN 14 DAYS AFTER THE LAST CONSTRUCTION ACTIVITY, AS FOLLOWS:
 - a. LOOSEN SEVERELY COMPACTED AREAS BY DISCING TO 12" DEPTH. b. FERTILIZE AS PER SOIL TEST OR APPLY 5-10-10 FERTILIZER
- (20 LBS. PER 1,000 SQ. FT.) c. SEED WITH THE FOLLOWING MIXTURE AT 5 LBS. PER 1,000 SQ. FT.:
- 50% KENTUCKY BLUEGRASS 25% MANHATTAN RYE GRASS
- 25% PENNLAWN CREEPING RED FESCUE d. MULCH WITH SALT HAY OR STRAW (90 LBS. PER 1,000 SQ. FT.)

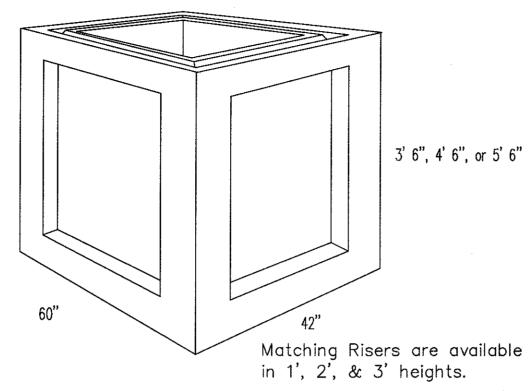


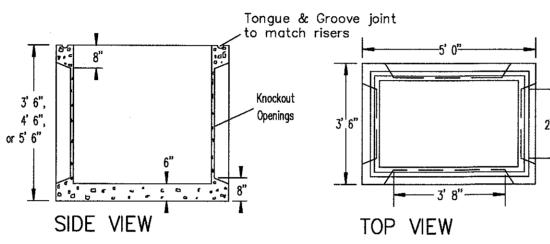
SILT FENCE DETAIL N.T.S.

WHERE TWO SECTIONS OF FILTER CLOTH ADJOIN EACH OTHER, THEY

- SHALL BE OVERLAPPED BY SIX INCHES AND FOLDED.
- MAINTENANCE SHALL BE PERFORMED AS NEEDED AND MATERIAL
- REMOVED WHEN "BULGES" DEVELOP IN THE SILT FENCE.
- SILT FENCE FABRIC TO BE MIRAFI 100X OR APPROVED EQUAL. 4. WOVEN WIRE FENCE (MIN. 14.5 GAUGE, MAX 6" MESH SPACING)







CATCH BASIN TYPE 30x48 N.T.S.

- 1. CATCH BASIN SHALL BE PRECAST CONCRETE MODEL CB-30x48 AS MANUFACTURED BY WOODARD'S CONCRETE PRODUCTS, INC., BULLVILLE NY, OR APPROVED EQUAL.
- 2. CONCRETE MIN. STRENGTH: 4,000 PSI AT 28 DAYS

GRAVEL CONSTRUCTION ENTRANCE BLANKET SPECIFICATIONS

LENGTH - AS REQUIRED, BUT NOT LESS THAN 50 FT.

THICKNESS - NOT LESS THAN SIX (6) INCHES.

CONCRETE EQUIVALENT.

PRIOR TO PLACING OF STONE.

WITH 5:1 SLOPES WILL BE PERMITTED.

MUST BE REMOVED IMMEDIATELY.

SEDIMENT TRAPPING DEVICE.

PROVIDED AFTER EACH RAIN.

1. STONE SIZE - USE 1"-4" STONE, OR RECLAIMED OR RECYCLED

WIDTH - TWELVE (25) FT. MINIMUM, BUT NOT LESS THAN THE

FILTER CLOTH - WILL BE PLACED OVER THE ENTIRE AREA

CONDITION WHICH WILL PREVENT TRACKING OR FLOWING OF

PRIOR TO ENTRANCE ONTO PUBLIC RIGHT-OF-WAY. WHEN

WASHING IS REQUIRED, IT SHALL BE DONE ON AN AREA

PERIODIC INSPECTION AND NEEDED MAINTENANCE SHALL BE

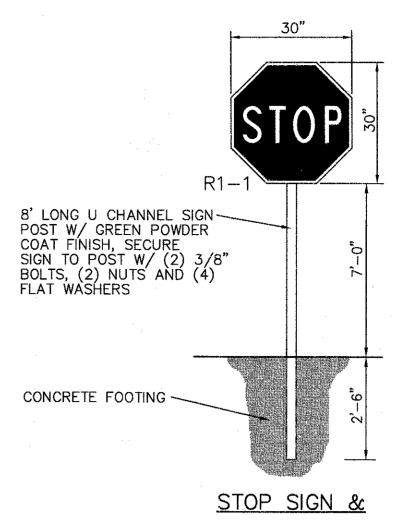
PERIODIC TOP DRESSING WITH ADDITIONAL STONE AS

- 3. STEEL REINFORCEMENT: #4 REBAR / ASTM A615
- 4. CONSTRUCTION JOINT: SEALED WITH BUTYL RUBBER SEALANT OR EQUIVALENT 5. LOAD RATING: H20 / ASTM C857
- 6. GRATE SHALL BE WOODARD'S CONCRETE PRODUCTS CAST IRON FRAME AND FLAT GRATE MODEL GRATE-30x48 OR APPROVED EQUAL.

CLIDE RAIL (REQUIRED WHEN HEIGHT OF EMBANKMENT IS 1/41/18 GRATER THAN 4') ORIGINAL CROUND --L-2" DENSE BINDER - TYPE J. - 12" R.O.B. GRAYEL OR L-SEED SLOPES (TOP.) 6" R.O.B. GRAVEL ON 6" CRUSHED SHALE REMOVE ALL TOPSOIL AND UNSUITABLE MATERIAL AS * W.Y.S.D.O.T. - SPEC. TYPICAL SECTION - PRIVATE ROAD

1. THE SUBGRADE SHALL BE MADE STABLE TO THE SATISFACTION OF THE TOWN ENGINEER. ALL TOPSOIL, LOAM, ROCKS AND ORGANIC MATERIAL SHALL BE REMOVED UNTIL A SATISFACTORY SUBGRADE IS ESTABLISHED. FILL SHALL BE MADE IN 12" MAX. LAYERS COMPACTED TO MINIMUM 90% STANDARD PROCTOR. 2. THE FOUNDATION COURSE SHALL BE WELL GRADED AND CONTAIN STONES NO LARGER THAN 3 INCHES IN DIMENSION. RUN-OF-BANK (R.O.B.) GRAVEL SHALL BE

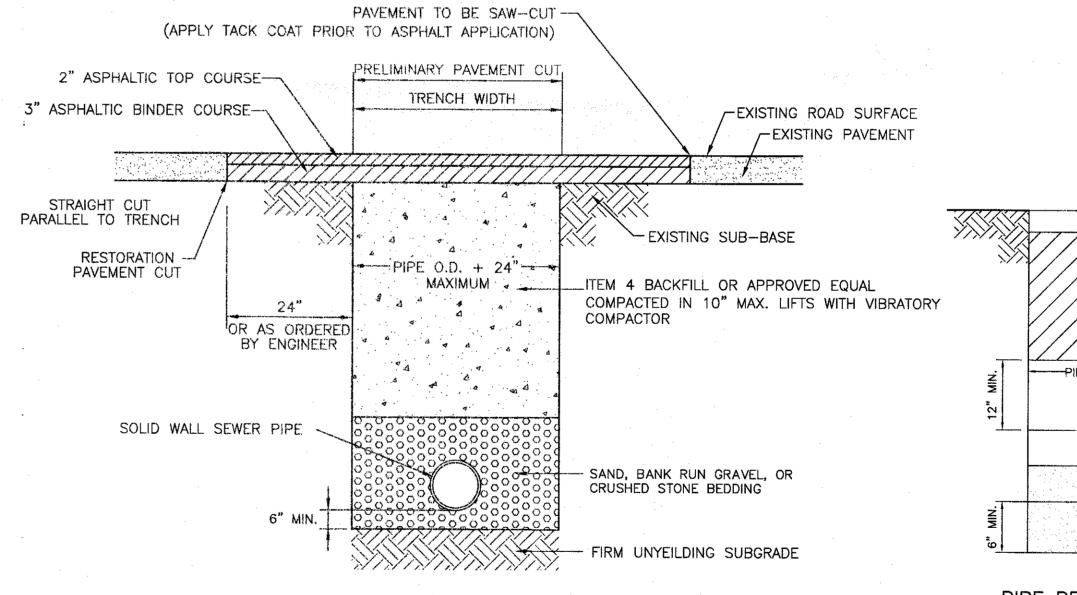
PLACED IN ONE LAYER AND THOROUGHLY COMPACTED PRIOR TO FINE GRADING.



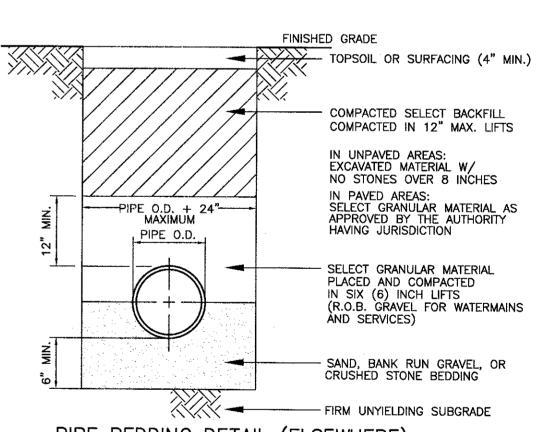
Private Road

ROAD SIGN DETAIL

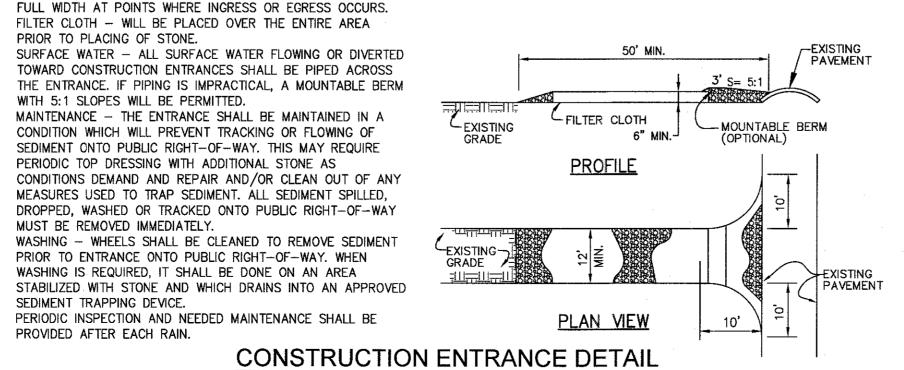
POST DETAIL N.T.S.



PIPE BEDDING DETAIL (WITHIN LESTER CLARK ROAD)



PIPE BEDDING DETAIL (ELSEWHERE)



N.T.S.

No. DATE DESCRIPTION

DRAWING STATUS	10/7/21		
THIS SHEET IS PART OF THE PLAN SET ISSUED FOR	SHEET NUMBER		
CONCEPT APPROVAL	N/A	OF	N/A
PLANNING BOARD APPROVAL	3	OF	3
OCDOH REALTY SUBDIVISION APPROVAL	N/A	OF	N/A
OCDOH WATERMAIN EXTENSION APPROVAL	N/A	OF	N/A
□NYSDEC APPROVAL	N/A	OF	N/A
□NYSDOT APPROVAL	N/A	OF	N/A
□ OTHER	N/A	OF	N/A
☐FOR BID	Ň/A	OF	N/A
☐FOR CONSTRUCTION	N/A	OF	N/A
THIS PLAN SET HAS BEEN ISSUED SPECIFICAL APPROVAL OR ACTION NOTED ABOVE AND SHAFOR ANY OTHER PURPOSE. THIS SHEET SHALL BE CONSIDERED INVALID ACCOMPANIED BY ALL SHEETS OF THE DENOT	LY FOR TALL NOT	HE BE U	SED

COPIES OF THIS DOCUMENT WITHOUT AN ACTUAL OR FACSIMILE OF THE ENGINEER'S SIGNATURE AND AN ORIGINAL STAMP RED OR BLUE INK SHALL BE CONSIDERED INVALID. UNAUTHORIZED ALTERATIONS OR ADDITIONS TO THIS DOCUMENT BEARING THE SEAL OF A LICENSED PROFESSIONAL ENGINEER IS A VIOLATION OF SECTION 7209 SUBSECTION 2 OF THE NEW YORK STATE ROSS WINGLOVITZ, P.E. EDUCATION LAW. NEW YORK LICENSE # 071701

	ROPE ROPE	EERING VEYING IRTIES Cessful Results tive Designs	WARWICK OFFICE 17 RIVER STREET WARWICK, NY 10990 Ph: (845) 986-7737 WWW.EP-PC.COM	G PROPERTIES, PC
	CONS	TRUCTION I	DETAILS	URVEYIN
POPPY LANE LESTER CLARK ROAD TOWN OF NEWBURGH ORANGE COUNTY, NEW YORK				COPYRIGHT 2021 ENGINEERING & SURVEYING PROPERTIES,
JOB #:	1493.01	DRAWN BY: DJG		. 2021
DATE:	10/7/21	SCALE: AS NOTED	C-3	RIGH
REVISION	: 0	TAX LOTS: 6-1-113, 114 & 115		COP

