

TOWN OF NEWBURGH PLANNING BOARD TECHNICAL REVIEW COMMENTS

PROJECT NAME:SUBDIVISION LANDS OF RIVERA-38 ROSALINE LANEPROJECT NO.:22-24PROJECT LOCATION:SECTION 111, BLOCK 2, LOT 20 & 21REVIEW DATE:11 NOVEMBER 2022MEETING DATE:17 NOVEMBER 2022PROJECT REPRESENTATIVE:DARREN DOCE P.E.

- 1. Project will require Town Board approval for three lots on a common driveway.
- 2. A note should be added to the plans requiring stake out of the houses prior to issuance of a building permit, as house locations are located in very close proximity to the proposed building envelopes.
- 3. Copy of the existing private road access in maintenance agreement for Rosaline Lane should be submitted for review to determine if additional lots are permitted and how additional lots will participate in the operation and maintenance the private roadway.
- 4. Adjoiner Notices must be sent.

Respectfully submitted,

MHE Engineering, D.P.C.

Patient & Alenes

Patrick J. Hines Principal

PJH/ltm

NEW YORK OFFICE

33 Airport Center Drive, Suite 202, New Windsor, NY 12553 845-567-3100 | F: 845-567-3232 | mheny@mhepc.com

PENNSYLVANIA OFFICE

111 Wheatfield Drive, Suite 1, Milford, PA 18337 570-296-2765 | F: 570-296-2767 | mhepa@mhepc.com

41 MEAD ALLEY, MONTGOMERY, NY 12549

TEL. 845-561-1170 EMAIL DDOCE12@HOTMAIL.COM

October 24, 2022

John P. Ewasutyn, Chairman Town of Newburgh Planning Board 21 Hudson Valley Professional Plaza Newburgh, NY 12550

RE: Two Lot Subdivision and Lot Line Revision 38 Rosaline Lane – Lands of Rivera Section 111 Block 2 Lots 20 and 21 Application No. 2022-24

Dear Mr. Ewasutyn:

Enclosed are 12 sets of the above referenced site plan, application, short form EAF and the required fees. PDF copies have been sent to Pat Hines and Dominic Cordisco. Pat Hines was also provided a paper copy. The applicant is requesting to be placed on the next available planning board agenda.

The application consists of two tax parcels owned by the applicant – Town of Newburgh Tax Parcel Section 111 Block 2 Lot 20 and Tax Parcel Section 111 Block 2 Lot 21. Lot 20 is a 2.5-acre parcel that contains an existing single-family home located at 38 Rosaline Lane. Lot 21 is a 2.5-acre vacant, wooded parcel located to the west of Lot 20. The parcels are located in an R1 zoning district, the Wallkill School District and the Orange Lake Fire District.

A lot line revision is proposed between the two tax parcels, and the revised Lot 21 will be subdivided into two lots. Single-family dwellings are proposed on the lots. The lots will be meet all Town of Newburgh Zoning bulk lot requirements.

The existing dwelling is serviced by a well and sewage disposal system. Water and sewer services will be provided to the proposed dwellings by individual residential wells and sewage disposal systems. The parcels will access Rosaline Lane over a proposed common driveway.

If any further explanation is required, please feel free to contact our office.

Sincerely,

Darren C. Doce cc Patrick Hines Dominick Cordisco

TOWN OF NEWBURGH APPLICATION FOR SUBDIVISION/SITE PLAN REVIEW

RETURN TO: Town of Newburgh Planning Board 308 Gardnertown Road Newburgh, New York 12550

DA	TE RECEIVED:	TOWN FILE NO:
		ication fee returnable with this application)
preset.	Title of Subdivision	DN/Site Plan (Project name): SIGN AND LOT LINE REVISION F ADOLFO H. AND LISA A. RIVERA
2.	Owner of Lands t	o be reviewed:
	Name A	O be reviewed: DOLED H. AND LISA A. RIVERA
	Address :	DA KOSALINE LANE
	1	EWBURGH NY 12550
	Phone	345 656-7023
		A.
3.	Applicant Inform	ation (If different than owner):
	Name	SAME
	Address	
	-	
	Representative	2
	Phone	
	Fax	
	Email	
4.	Subdivision/Site I	Plan prepared by:
	Name T	DARREN C. DOLE

Name	DARREN C. DOLE	
Address	5 LINCOLNDALE RD	
	CAMPBELL HALL NY 10916	

Phone/Fax 845-561-1170 DDOLE12@GMAIL.COM

- 5. Location of lands to be reviewed: 38 ROSALINE LANE
- 6. Zone R-I Fire District ORANGE LAKE Acreage 5.0 School District WALLKILL
- 7. Tax Map: Section _____ Block 2 Lots 204 2

8.	Project Description and Purpose of Review:
	Number of existing lots 2 Number of proposed lots $3(1 \text{ NeW LDT})$
	Lot line change
	Site plan review
	Clearing and grading
	Other

PROVIDE A WRITTEN SINGLE PAGE DESCRIPTION OR NARRATIVE OF THE PROJECT

- 9. Easements or other restrictions on property: (Describe generally) <u>ROSALINE LA. PRIVATE RD</u> ZS' PROPOSED ROW COMMON DRIVE
- 10. The undersigned hereby requests approval by the Planning Board of the above identified application and scheduling for an appearance on an agenda:

Signature	adolp H- fiventitle OWNER
0	ADOLEO H. RIVERA
Date:	10-28-2022

<u>NOTE:</u> If property abuts and has its access to a County or State Highway or road, the following information must be placed on the subdivision map or site plan: entrance location, entrance profile, sizing of pipe (minimum length of pipe to be 24 feet).

The applicant will also be required to submit an additional set of plans, narrative letter and EAF if referral to the Orange County Planning Department is required under General Municipal Law Section 239.

TOWN OF NEWBURGH PLANNING BOARD SUBDIVISION & LOT LINE REVISION LANDS OF ADOLFO H. & USA A. RIVERA PROJECT NAME

CHECKLIST FOR MAJOR/MINOR SUBDIVISION AND/OR SITE PLAN

I. The following items shall be submitted with a COMPLETED Planning Board Application Form.

1.____ Environmental Assessment Form As Required

2. Proxy Statement

3. ____ Application Fees

4. <u>Completed Checklist (Automatic rejection of application without checklist)</u>

II. The following checklist items shall be incorporated on the Subdivision Plat or Site Plan prior to consideration of being placed on the Planning Board Agenda. <u>Non-submittal of the checklist will result in application rejection</u>.

1. Name and address of applicant

- 3. <u>Subdivision or Site Plan and Location</u>
- 4. ✓ Tax Map Data (Section-Block-Lot)
- 5. \checkmark Location map at a scale of 1" = 2,000 ft. or less on a tax map or USCGS map base only with property outlined
- 6. Zoning table showing what is required in the particular zone and what applicant is proposing. A table is to be provided for each proposed lot

7. \checkmark Show zoning boundary if any portion of proposed site is within or adjacent \bowtie . \land to a different zone

9. <u>Scale the plan is drawn to (Max 1" = 100')</u>

10. <u>North Arrow pointing generally up</u>

- 11. <u>Surveyor</u>, Scertification
- 12. ____ Surveyor's seal and signature
- 13. <u>Name of adjoining owners</u>
- 14. \checkmark _Wetlands and 100 ft. buffer zone with an appropriate note regarding **N.** \blacktriangle D.E.C. or A.C.O.E. requirements
- 15. Flood plain boundaries
- 16. <u>Certified sewerage system design and placement by a Licensed Professional</u> Engineer must be shown on plans in accordance with Local Law #1 1989
- 17. <u>Metes and bounds of all lots</u>
- 18. <u>V</u> Name and width of adjacent streets; the road boundary is to be a minimum of 25 ft. from the physical center line of the street
- 19. <u>Show existing or proposed easements (note restrictions)</u>
- 20. <u>______</u> Right-of-way width and Rights of Access and Utility Placement
- 21. \checkmark Road profile and typical section (minimum traveled surface, excluding \aleph . \blacktriangle . shoulders, is to be 18 ft. wide)
- 22. Lot area (in sq. ft. for each lot less than 2 acres)

24. \checkmark Show any existing waterways

- 25. <u>A note stating a road maintenance agreement is to be filed in the County</u> Clerk's Office where applicable
- 26. <u>Applicable note pertaining to owners review and concurrence with plat</u> together with owner's signature
- 27. ____ Show any improvements, i.e. drainage systems, water lines, sewer lines, etc.
- 28. <u>Show all existing houses, accessory structures, wells and septic systems on and within 200 ft. of the parcel to be subdivided</u>
- 29. Show topographical data with 2 or 5 ft. contours on initial submission

- 30. <u> \checkmark </u> Indicate any reference to a previous subdivision, i.e. filed map number, date and previous lot number
- 31. // If a private road, Town Board approval of name is required, and notes on the plan that no town services will be provided and a street sign (per town specs) is to be furnished and installed
- 32.^{0.96} Number of acres to be cleared or timber harvested
- 33. Estimated or known cubic yards of material to be excavated and removed from the site
- 34. C _ Estimated or known cubic yards of fill required
- 35.0.96 The amount of grading expected or known to be required to bring the site Ac, to readiness
- 36. <u>Type</u> and amount of site preparation which falls within the 100 ft. buffer strip of wetlands or within the Critical Environmental Area. Please explain in sq. ft. or cubic yards. MONE
- 37. Any amount of site preparation within a 100 year floodplain or any water course on the site. Please explain in sq. ft. or cubic yards. NONE
- 38. ✓ List of property owners within 500 feet of all parcels to be developed (see attached statement).

The plan for the proposed subdivision or site has been prepared in accordance with this checklist.

By Aanen Che Sec.Licensed Professional Date: $\frac{10/28/2022}{2022}$

This list is designed to be a guide ONLY. The Town of Newburgh Planning Board may require additional notes or revisions prior to granting approval.

Prepared (insert date):

PROXY

(OWNER) A DOLFO H. RIVERA, DEPOSES AND SAYS THAT HE SHE RESIDES AT 38 LOSALINE LA. NEUBURGH IN THE COUNTY OF DRANGE AND STATE OF NEW YORK AND THAT HE/SHE IS THE OWNER IN FEE OF TOWN OF MEWBURGS TAXPARCELS SECTION 111 BLOCK 2 LOTS 20 221 WHICH IS THE PREMISES DESCRIBED IN THE FOREGOING APPLICATION AS DESCRIBED THEREIN TO THE TOWN OF NEWBURGH PLANNING BOARD AND PAREN C. DOLE IS AUTHORIZED TO REPRESENT THEM AT MEETINGS OF SAID BOARD.

DATED: 10/28/2022

ADOLFO H. RIVERA OWNERS NAME (printed)

Damen CARE

WITNESS' SIGNATURE

DARLEN C DOCE WITNESS' NAME (printed)

NAMES OF ADDITIONAL REPRESENTATIVES

FEE ACKNOWLEDGEMENT

The town of Newburgh Municipal Code sets forth the schedule of fees for applications to the Planning Board. The signing of this application indicates your acknowledgement of responsibility for payment of these fees to the Planning Board for review of this application, including, but not limited to escrow fees for professional services (planner/consultant, engineering, legal), public hearing and site inspection. Applicant's submissions and resubmissions are not complete and will not be considered by the planning board or placed upon its agenda unless all outstanding fees have been paid. Fees incurred after the stamping of plans will remain the responsibility of the applicant prior to approval of a building permit or certificate of occupancy. Fee schedules are available from the Planning Board Secretary and are on the Town's website.

ADOLFD H. RIVERA

APPLICANT'S NAME (printed)

1

John Kivera

28/2022

Note: if the property abuts and has access to a County or State Highway or road, the following information must be place on the subdivision map: entrance location, entrance profile, sizing of drainage pipe (minimum length of pipe to be twenty-four (24) feet).

PLANNING BOARD DISCLAIMER STATEMENT TO APPLICANTS

The applicant is advised that the Town of Newburgh Municipal Code, which contains the Town's Zoning Law, is subject to amendment. Submission of an application to this Board does not grant the applicant any right to continued review under the Code's current standards and requirements. It is possible that the applicant will be required to meet changed standards or new Code requirements made while the application is pending.

An approval by this Board does not constitute permission, nor grant any right to connect to or use municipal services such as sewer, water or roads. It is the applicant's responsibility to apply for and obtain the Town of Newburgh and other agency approvals not within this Board's authority to grant.

The applicant hereby acknowledges, consents, and agrees to the above.

10 28 2022

ADOLFO H. RIVERA

APPLICANT'S NAME (printed)

alto Al- Rivera

DISCLOSURE ADDENDUM STATEMENT TO APPLICATION, PETITION AND REQUEST

Mindful of the provisions of Section 809 of the General Municipal Law of the State of New York, and of the Penal provisions thereof as well, the undersigned applicant states that no State Officer, Officer or Employee of the Town of Newburgh, or Orange County, has any interest, financial or otherwise, in this application or with, or in the applicant as defined in said Statute, except the following person or persons who is or are represented to have only the following type of interest, in the nature and to the extent hereinafter indicated:

NONE

_____ NAME, ADDRESS, RELATIONSHIP OR INTEREST (financial or otherwise)

This disclosure addendum statement is annexed to and made a part of the petition, application and request made by the undersigned applicant to the following Board or Officer of the Town of Newburgh.

- _____ TOWN BOARD
- PLANNING BOARD
- ZONING BOARD OF APPEALS
- ZONING ENFORCEMENT OFFICER
 - BUILDING INSPECTOR ____ OTHER

2022

ADOLFO H. RIVERS

CORPORATE OR PARTNERSHIP APPLICANT

BY: _____(Pres.) (Partner) (Vice-Pres.) (Sec.) (Treas.)

Short Environmental Assessment Form Part 1 - Project Information

Instructions for Completing

Part 1 – Project Information. The applicant or project sponsor is responsible for the completion of Part 1. Responses become part of the application for approval or funding, are subject to public review, and may be subject to further verification. Complete Part 1 based on information currently available. If additional research or investigation would be needed to fully respond to any item, please answer as thoroughly as possible based on current information.

Complete all items in Part 1. You may also provide any additional information which you believe will be needed by or useful to the lead agency; attach additional pages as necessary to supplement any item.

Part 1 - Project and Sponsor Information

Name of Action or Project:

Two Lot Subdivision and Lot Line Revision lands of Adolfo H. and Lisa A. Rivera

Project Location (describe, and attach a location map):

38 Rosaline Lane, Town of Newburgh, Orange County

Brief Description of Proposed Action:

The project involves two adjoining tax parcels owned by the applicant. One parcel contains an existing single family home occupied by the applicant. The other parcel is a vacant wooded parcel adjoining the first parcel on the west. A lot line revision is proposed between these two tax parcels and a subdivision creating an additional lot. Single-family dwellings will be proposed on the two vacant lots. The existing dwelling has an individual well and sewage disposal system. Water and sewer will be provided to the two proposed building lots by individual wells and sewage disposal systems. Access to the lots will be over a common driveway off of Rosaline Lane.

Name of Applicant or Sponsor:	Telephone: 845 656-7023		
Adolfo H. and Lisa A. Rivera	E-Mail: adolfor42@gmail.	.com	
Address:			
38 Rosaline Lane			
City/PO: Newburgh	State: NY	Zip Code: 12550	
1. Does the proposed action only involve the legislative adoption of a plan, loca	l law, ordinance,	NO	YES
administrative rule, or regulation? If Yes, attach a narrative description of the intent of the proposed action and the environmental resources that may be affected in the municipality and proceed to Part 2. If no, continue to question 2.			
2. Does the proposed action require a permit, approval or funding from any other government Agency? NO YES			
If Yes, list agency(s) name and permit or approval:			
 a. Total acreage of the site of the proposed action? b. Total acreage to be physically disturbed? c. Total acreage (project site and any contiguous properties) owned or controlled by the applicant or project sponsor? 	5.01 acres 0.96 acres 5.01 acres		
 4. Check all land uses that occur on, are adjoining or near the proposed action: 5. Urban Rural (non-agriculture) Industrial Commercial Forest Agriculture Aquatic Other(Speced Parkland 		rban)	

	TITCI	DT/A
Is the proposed action, NC	O YES	N/A
a. A permitted use under the zoning regulations?		
L C is the adopted comprehensive plan?		
b. Consistent with the adopted comprehensive plan?		
	NO	YES
Is the proposed action consistent with the predominant character of the existing built or natural landscape?		\checkmark
Is the site of the proposed action located in, or does it adjoin, a state listed Critical Environmental Area?	NO	YES
Yes, identify:	-	
1 es, identify		
	NO	YE
. a. Will the proposed action result in a substantial increase in traffic above present levels?	$\overline{\mathbf{V}}$	Γ
b. Are public transportation services available at or near the site of the proposed action?		
c. Are any pedestrian accommodations or bicycle routes available on or near the site of the proposed	\checkmark	
action? Does the proposed action meet or exceed the state energy code requirements?	NO	YE
f the proposed action will exceed requirements, describe design features and technologies:		
t the proposed action will exceed requirements, describe design reactives and result is		
	— L]	
1 i	NO	YE
10. Will the proposed action connect to an existing public/private water supply?		1
If No, describe method for providing potable water:	$\overline{\mathbf{V}}$	Г
Individual residential wells		
11. Will the proposed action connect to existing wastewater utilities?	NO	YI
If No, describe method for providing wastewater treatment:		-
Individual residential sewage disposal systems	\checkmark	
12. a. Does the project site contain, or is it substantially contiguous to, a building, archaeological site, or district	NO	YI
which is listed on the National or State Register of Historic Places, or that has been determined by the	$\overline{\mathbf{V}}$	Г
Commissioner of the NYS Office of Parks, Recreation and Historic Preservation to be eligible for fisting of the		
State Register of Historic Places?		
the second s	\checkmark	L
b. Is the project site, or any portion of it, located in or adjacent to an area designated as sensitive for archaeological sites on the NY State Historic Preservation Office (SHPO) archaeological site inventory?		and the second second
13. a. Does any portion of the site of the proposed action, or lands adjoining the proposed action, contain	NO	Y
wetlands or other waterbodies regulated by a federal, state or local agency?		Γ
b. Would the proposed action physically alter, or encroach into, any existing wetland or waterbody?	\checkmark	1 L
If Yes, identify the wetland or waterbody and extent of alterations in square feet or acres:		

3		
14. Identify the typical habitat types that occur on, or are likely to be found on the project site. Check all that apply:		
Shoreline Forest Agricultural/grasslands Early mid-successional		in the second
Wetland 🔲 Urban 🖌 Suburban		
15. Does the site of the proposed action contain any species of animal, or associated habitats, listed by the State or	NO	YES
Federal government as threatened or endangered?	\checkmark	
16. Is the project site located in the 100-year flood plan?	NO	YES
	$\overline{\mathbf{V}}$	
17. Will the proposed action create storm water discharge, either from point or non-point sources?	NO	YES
If Yes,		\checkmark
a. Will storm water discharges flow to adjacent properties?		\checkmark
b. Will storm water discharges be directed to established conveyance systems (runoff and storm drains)?	\checkmark	
If Yes, briefly describe:		
18. Does the proposed action include construction or other activities that would result in the impoundment of water	NO	YES
or other liquids (e.g., retention pond, waste lagoon, dam)? If Yes, explain the purpose and size of the impoundment:		
If i es, explain the purpose and size of the impoundment.	\checkmark	
19. Has the site of the proposed action or an adjoining property been the location of an active or closed solid waste management facility?	NO	YES
If Yes, describe:	$\overline{\mathbf{V}}$	
20.Has the site of the proposed action or an adjoining property been the subject of remediation (ongoing or	NO	YES
completed) for hazardous waste? If Yes, describe:		
I CERTIFY THAT THE INFORMATION PROVIDED ABOVE IS TRUE AND ACCURATE TO THE B	EST OF	7
MY KNOWLEDGE		
Applicant/sponsor/name: Adolfo H. & Lisa A Rivera/Darren C. Doce Date: 10/10/2022		
Signature: Kauge Title: PE		

EAF Mapper Summary Report

Part 1 / Question 13a [Wetlands or Other

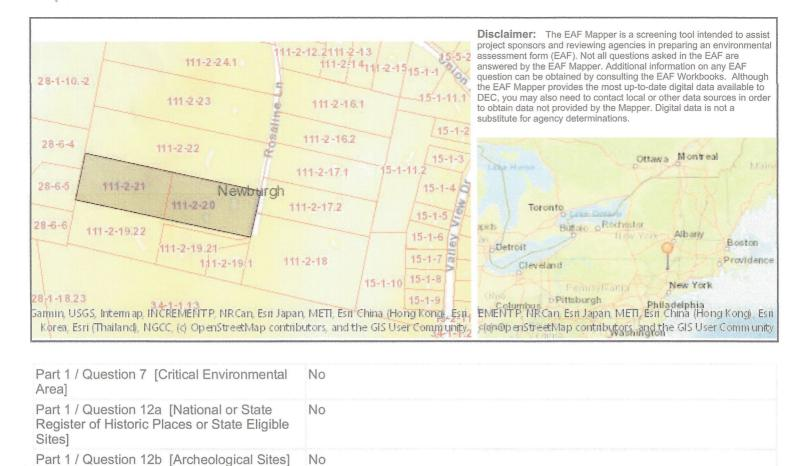
Part 1 / Question 16 [100 Year Flood Plain]

Part 1 / Question 20 [Remediation Site]

Part 1 / Question 15 [Threatened or

Regulated Waterbodies]

Endangered Animal]

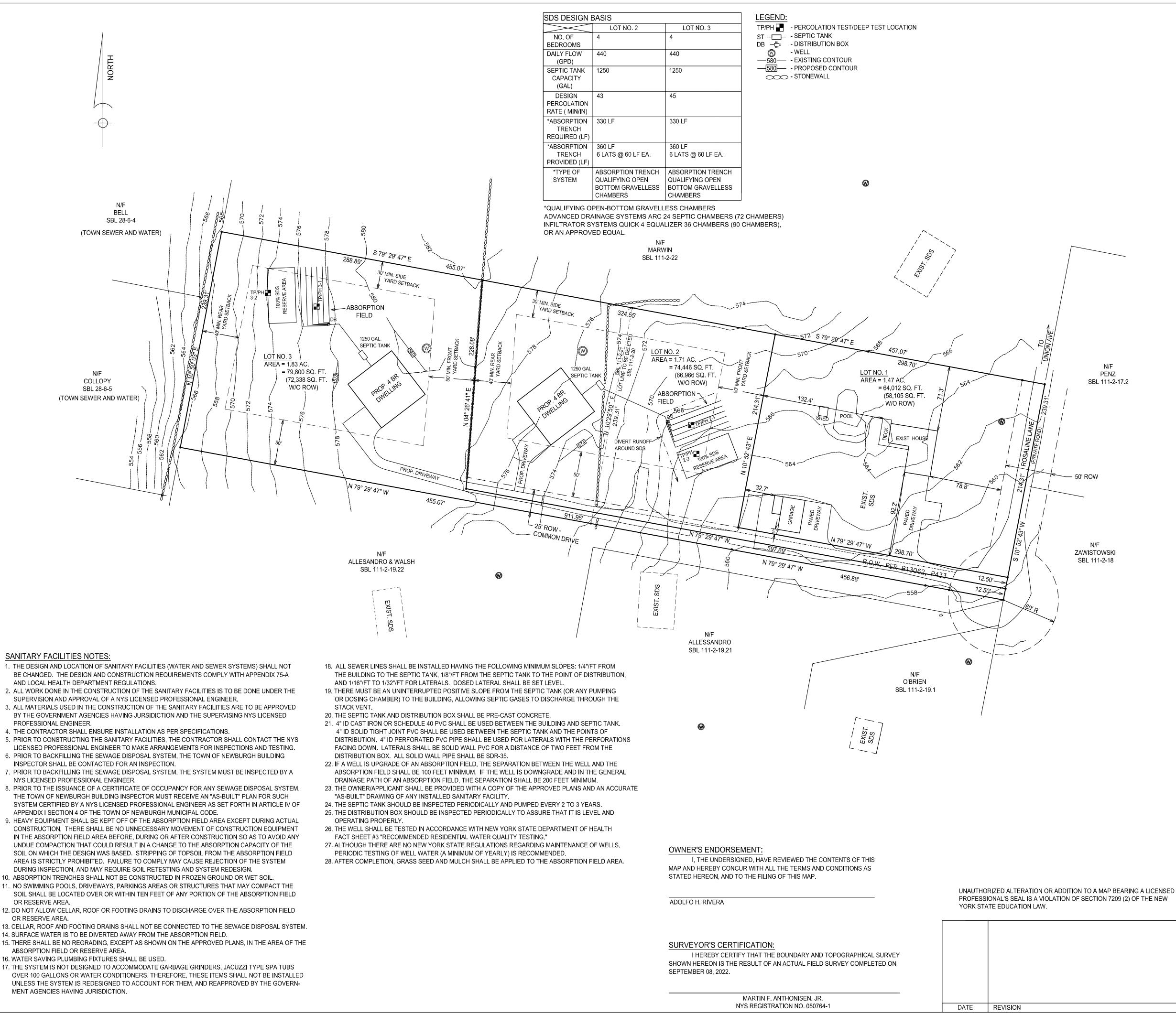


Yes - Digital mapping information on local and federal wetlands and waterbodies is known to be incomplete. Refer to EAF Workbook.

No

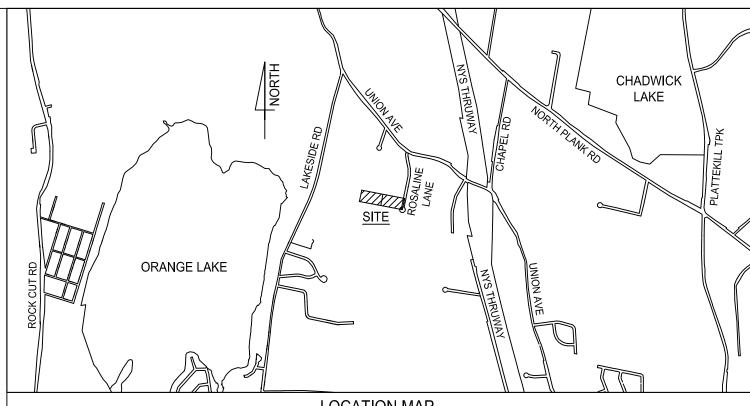
No

No



SANITARY FACILITIES NOTES:

- 1. THE DESIGN AND LOCATION OF SANITARY FACILITIES (WATER AND SEWER SYSTEMS) SHALL NOT BE CHANGED. THE DESIGN AND CONSTRUCTION REQUIREMENTS COMPLY WITH APPENDIX 75-A
- 2. ALL WORK DONE IN THE CONSTRUCTION OF THE SANITARY FACILITIES IS TO BE DONE UNDER THE
- 3. ALL MATERIALS USED IN THE CONSTRUCTION OF THE SANITARY FACILITIES ARE TO BE APPROVED BY THE GOVERNMENT AGENCIES HAVING JURSIDICTION AND THE SUPERVISING NYS LICENSED PROFESSIONAL ENGINEER.
- 4. THE CONTRACTOR SHALL ENSURE INSTALLATION AS PER SPECIFICATIONS.
- 5. PRIOR TO CONSTRUCTING THE SANITARY FACILITIES, THE CONTRACTOR SHALL CONTACT THE NYS LICENSED PROFESSIONAL ENGINEER TO MAKE ARRANGEMENTS FOR INSPECTIONS AND TESTING.
- INSPECTOR SHALL BE CONTACTED FOR AN INSPECTION.
- NYS LICENSED PROFESSIONAL ENGINEER.
- THE TOWN OF NEWBURGH BUILDING INSPECTOR MUST RECEIVE AN "AS-BUILT" PLAN FOR SUCH SYSTEM CERTIFIED BY A NYS LICENSED PROFESSIONAL ENGINEER AS SET FORTH IN ARTICLE IV OF APPENDIX I SECTION 4 OF THE TOWN OF NEWBURGH MUNICIPAL CODE.
- CONSTRUCTION. THERE SHALL BE NO UNNECESSARY MOVEMENT OF CONSTRUCTION EQUIPMENT IN THE ABSORPTION FIELD AREA BEFORE, DURING OR AFTER CONSTRUCTION SO AS TO AVOID ANY UNDUE COMPACTION THAT COULD RESULT IN A CHANGE TO THE ABSORPTION CAPACITY OF THE SOIL ON WHICH THE DESIGN WAS BASED. STRIPPING OF TOPSOIL FROM THE ABSORPTION FIELD AREA IS STRICTLY PROHIBITED. FAILURE TO COMPLY MAY CAUSE REJECTION OF THE SYSTEM DURING INSPECTION, AND MAY REQUIRE SOIL RETESTING AND SYSTEM REDESIGN.
- 11. NO SWIMMING POOLS, DRIVEWAYS, PARKINGS AREAS OR STRUCTURES THAT MAY COMPACT THE SOIL SHALL BE LOCATED OVER OR WITHIN TEN FEET OF ANY PORTION OF THE ABSORPTION FIELD OR RESERVE AREA.
- OR RESERVE AREA.
- 14. SURFACE WATER IS TO BE DIVERTED AWAY FROM THE ABSORPTION FIELD.
- ABSORPTION FIELD OR RESERVE AREA.
- 17. THE SYSTEM IS NOT DESIGNED TO ACCOMMODATE GARBAGE GRINDERS, JACUZZI TYPE SPA TUBS OVER 100 GALLONS OR WATER CONDITIONERS. THEREFORE, THESE ITEMS SHALL NOT BE INSTALLED UNLESS THE SYSTEM IS REDESIGNED TO ACCOUNT FOR THEM, AND REAPPROVED BY THE GOVERN-MENT AGENCIES HAVING JURISDICTION.



LOCATION MAP SCALE: 1 IN. = 2000 FT.

70NF R-1

ZUNE R-I					
REGULATION	MINIMUM	M	NIMUM PROPOSED		
	REQUIRED	<u>LOT NO. 1</u>	<u>LOT NO. 2</u>	<u>LOT NO. 3</u>	
LOT AREA	40,000 SQ. FT.	64,012 SQ. FT.	74,446 SQ. FT.	79,800 SQ. FT.	
LOT WIDTH	150 FT.	214.3 FT.	214.3 FT.	240.7 FT.	
LOT DEPTH	150 FT.	273.7 FT.	311.0 FT.	304.9 FT.	
FRONT YARD	50 FT.	78.8 FT.	177.5 FT.	52.4 FT.	
REAR YARD	40 FT.	132.4 FT.	48.2 FT.	166.5 FT.	
ONE SIDE YARD	30 FT.	71.3 FT.	51.2 FT.	60.9 FT.	
BOTH SIDE YARDS	80 FT.	163.5 FT.	129.6 FT.	154.6 FT.	
	MAXIMUM				
	PERMITTED	M	AXIMUM PROPOSED)	
LOT BUILDING COVERAGE	10 %	3.3 %	5.4 %	5.0 %	
LOT SURFACE COVERAGE	20 %	17.8 %	14.5 %	10.9 %	
BUILDING HEIGHT	35 FT.	≤35 FT.	≤35 FT.	≤35 FT.	

GENERAL NOTES:

1. OWNER AND APPLICANT: ADOLFO H. AND LISA A. RIVERA

38 ROSALINE LANE

- NEWBURGH, NY 12550 2. TAX MAP DATA: SECTION 111 BLOCK 2 LOTS 20 AND 21
- 3. PARCEL AREAS: SBL 111-2-20 = 2.50 AC.
- SBL 111-2-21 = 2.51 AC.
- 4. THE LOCATIONS (HORIZONTAL AND VERTICAL) AND SIZES OF UNDERGROUND UTILITIES SHALL NOT BE RELIED ON AS BEING EXACT OR COMPLETE. THE CONTRACTOR MUST DETERMNE THE EXACT LOCATION, ELEVATION AND SIZE OF ANY EXISTING UNDERGROUND UTILITY. BEFORE BEGINNING CONSTRUCTION, THE CONTRACTOR SHALL PERFORM EXPLORATORY EXCAVATIONS TO LOCATE EXISTING UNDERGROUND UTILITIES SUFFICIENTLY AHEAD OF CONSTRUC-TION TO PERMIT MAKING REVISIONS AS NEEDED.
- 5. ANY EXISTING STRUCTURE, CURB, PAVED AREA, LANDSCAPED AREA, ETC. DISTURBED DURING CONSTRUCTION SHALL BE RESTORED TO ITS ORIGINAL CONDITION.
- 6. IT IS THE DEVELOPER'S OR CONTRACTOR'S RESPONSIBILITY TO OBTAIN ANY NECESSARY PERMITS REQUIRED FROM FEDERAL, STATE OR LOCAL AUTHORITIES. 7. PRIOR TO SITE DISTURBANCE, THE OWNER SHALL HAVE THE SEWAGE DISPOSAL FIELD LOCATIONS CLEARLY MARKED
- THIS AREA SHALL NOT BE DISTURBED UNTIL THE SEPTIC SYSTEM IS TO BE INSTALLED. STRIPPING TOPSOIL IN THIS AREA IS STRICTLY PROHIBITED.
- 8. THE BOUNDARY AND TOPOGRAPHICAL INFORMATION SHOWN HEREON IS AS PER A SURVEY MAP PREPARED ON SEPTEMBER 20, 2022 BY MARTIN F. ANTHONISEN, JR, PLS, NYS REGISTRATION NO. 050764-1
- 9. THE EXISTING WELL LOCATIONS SHOWN ARE AS PER THE ABOVE MENTIONED FIELD SURVEY EXCEPT AS NOTED. 10. THE EXISTING SEWAGE DISPOSL SYSTEM LOCATIONS SHOWN ARE AS PER TOWN OF NEWBURGH CODE COMPLIANCE
- DEPARTMENT RECORDS EXCEPT AS NOTED. 11. MAP REFERENCE: "PROPOSED SUBDIVISION PLAN LANDS CONVEYED TO ADOLFO H. RIVERA, LISA A. RIVERA & MIRIAM A. SALGADO," FILED IN THE ORANGE COUNTY CLERK'S OFFICE APRIL 10, 1986 AS MAP NO. 7566.
- 12. LOTS 1, 2 AND 3 SHALL HAVE THE RIGHTS OF INGRESS AND EGRESS, AS WELL AS THE RIGHTS TO PLACE UTILITIES, OVER THE 25' WIDE RIGHT-OF-WAY/COMMON DRIVE. A RIGHT-OF-WAY, MAINTENANCE AND LIABILITY AGREEMENT SHALL BE FILED IN THE ORANGE COUNTY CLERK'S OFFICE AND THE TOWN OF NEWBURGH CODE COMPLIANCE OFFICE.

CALL BEFORE YOU DIG

DIG SAFELY NEW YORK MUST BE CONTACTED (DIAL 811 OR 1-800-962-7962) AT LEAST TWO FULL WORKING DAYS PRIOR TO ANY EXCAVATION, DRILLING, OR BLASTING TO HAVE ANY EXISTING UNDERGROUND UTILITIES LOCATED AND MARKED. NON-MEMBER UTILITIES MUST BE CONTACTED SEPARATELY.

COUNTY CERTIFICATION:

THE PROPOSED SEWAGE DISPOSAL SYSTEM AND WATER SUPPLY SYSTEM SHOWN ARE DESIGNED IN ACCORDANCE WITH THE STANDARDS AND REQUIREMENTS ESTABLISHED BY THE NYS DEPARTMENT OF HEALTH AND THE NYS DEPARTMENT OF ENVIRONMENTAL CONSERVATION FOR RESIDENTIAL LOTS. THE DESIGN IS BASED UPON ACTUAL SOIL AND SITE CONDITIONS FOUND UPON THE LOT AT THE DESIGN LOCATION AT THE TIME OF DESIGN.

TOWN CERTIFICATION:

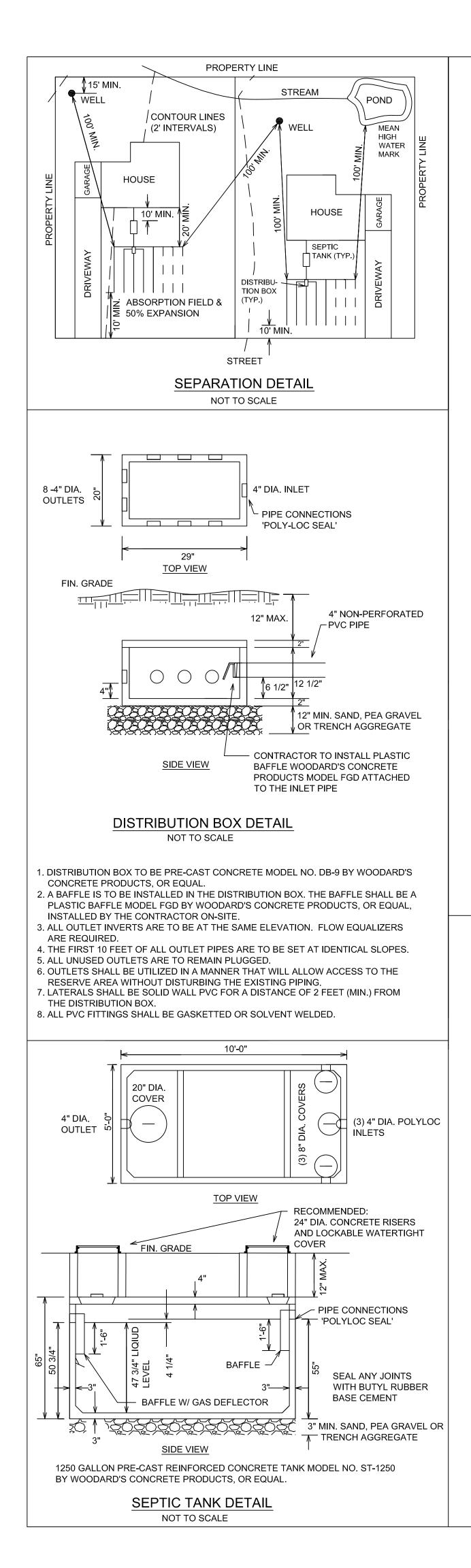
I HEREBY CERTIFY TO THE TOWN OF NEWBURGH THAT THE SEWAGE DISPOSAL SYSTEM DEPICTED ON THIS PLAT HAS BEEN DESIGNED IN ACCORDANCE WITH THE NEW YORK STATE PUBLIC HEALTH AND ALL REGULATIONS PROMULGATED THEREUNDER.

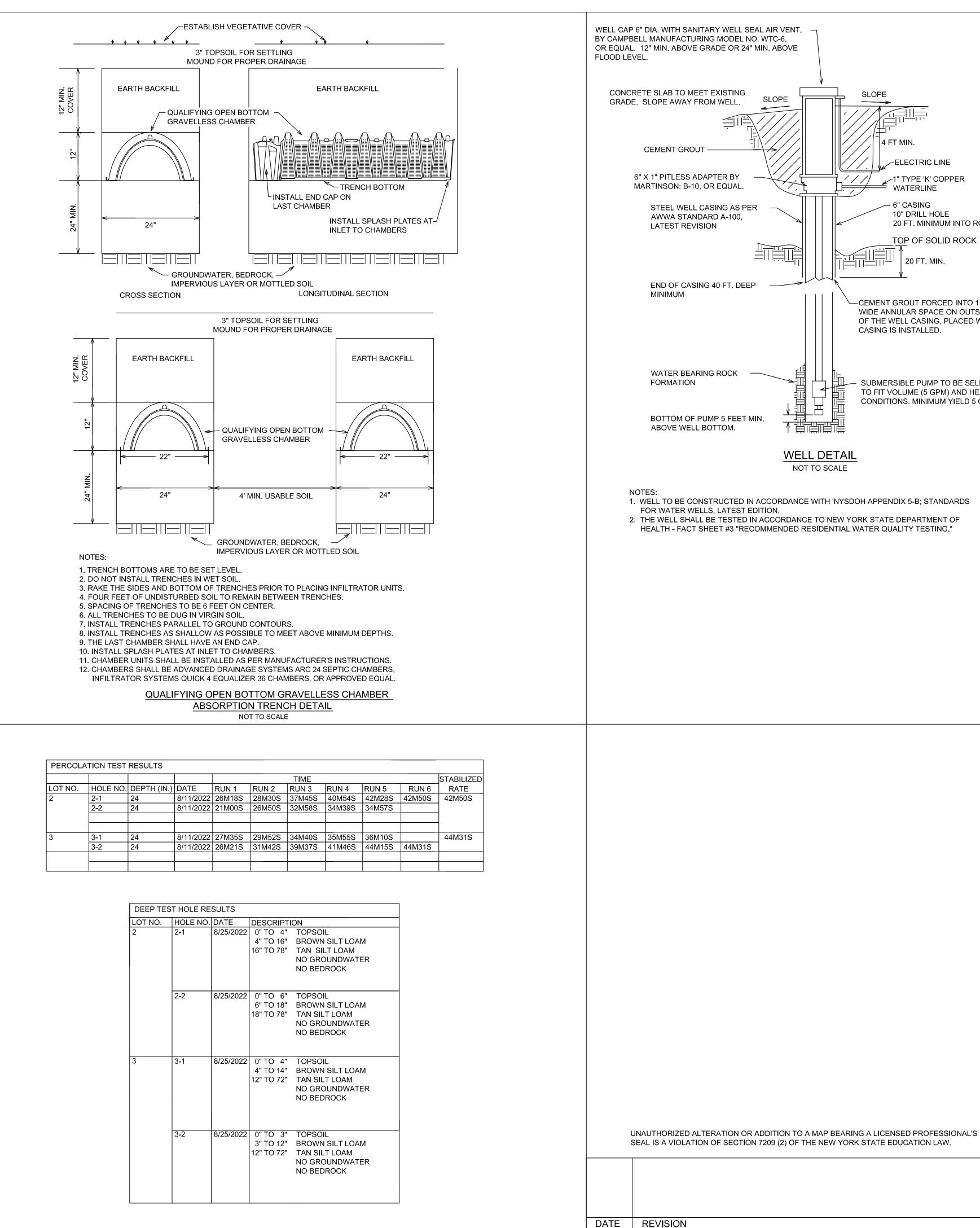
SHEET 1 OF 3 IS INVALID UNLESS ACCOMPANIED BY SHEETS 2 OF 3 AND 3 OF 3.

SUBDIVISION AND LOT LINE REVISION PLAN LANDS OF ADOLFO H. AND LISA A. RIVERA 38 ROSALINE LANE, TOWN OF NEWBURGH ORANGE COUNTY, NEW YORK DATE: OCTOBER 17, 2022 SCALE: 1 IN. = 50 FT. PREPARED BY: DARREN C. DOCE, PE 5 LINCOLNDALE ROAD, CAMPBELL HALL, NY 10916 TEL. 845 561-1170 EMAIL DDOCE12@HOTMAIL.COM

N/F

SHEET 1 OF 3





-ELECTRIC LINE ✓1" TYPE 'K' COPPER

- 6" CASING 10" DRILL HOLE 20 FT. MINIMUM INTO ROCK TOP OF SOLID ROCK

20 FT. MIN.

— CEMENT GROUT FORCED INTO 1 1/2" MIN. WIDE ANNULAR SPACE ON OUTSIDE OF THE WELL CASING, PLACED WHEN

- SUBMERSIBLE PUMP TO BE SELECTED TO FIT VOLUME (5 GPM) AND HEAD CONDITIONS. MINIMUM YIELD 5 GPM.

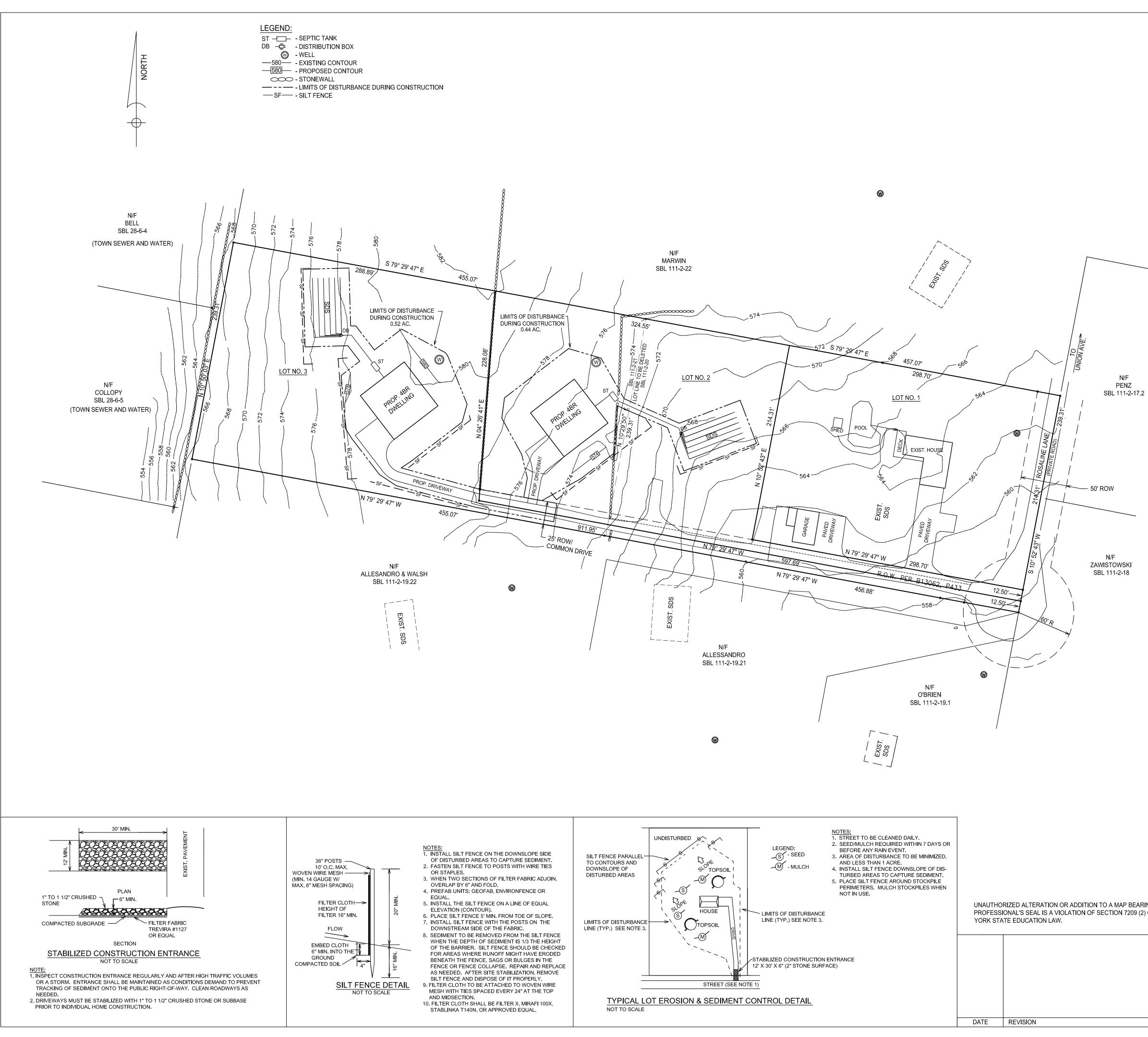
SHEET 2 OF 3 IS INVALID UNLESS ACCOMPANIED BY SHEETS 1 OF 3 AND 3 OF 3.

DETAIL SHEET FOR

ADOLFO H. & LISA A. RIVERA 38 ROSALINE LANE, TOWN OF NEWBURGH ORANGE COUNTY, NEW YORK DATE: OCTOBER 5, 2022 SCALE: AS SHOWN TAX PARCEL: SECTION 111 BLOCK 2 LOTS 20 & 21

PREPARED BY: DARREN C. DOCE, PE 5 LINCOLNDALE ROAD, CAMPBELL HALL, NY 10916 TEL. 845 561-1170 EMAIL: DDOCE12@HOTMAIL.COM

SHEET 2 OF 3



GENERAL NOTES:

- 1. THE LOCATIONS (HORIZONTAL AND VERTICAL) AND SIZES OF UNDERGROUND UTILITIES SHALL NOT BE RELIED ON AS BEING EXACT OR COMPLETE. THE CONTRACTOR MUST DETERMINE THE EXACT LOCATION, ELEVATION AND SIZE OF ANY EXISTING UNDERGROUND UTILITY. BEFORE BEGINNING CONSTRUCTION, THE CONTRACTOR SHALL PERFORM EXPLORATORY EXCAVATIONS TO LOCATE EXISTING UNDERGROUND UTILITIES SUFFICIENTLY AHEAD OF CONSTRUC-TION TO PERMIT MAKING REVISIONS AS NEEDED.
- 2. ANY EXISTING STRUCTURE, CURB, PAVED AREA, LANDSCAPED AREA, ETC. DISTURBED DURING CONSTRUCTION SHALL BE RESTORED TO ITS ORIGINAL CONDITION.
- 3. IT IS THE DEVELOPER'S OR CONTRACTOR'S RESPONSIBILITY TO OBTAIN ANY NECESSARY PERMITS REQUIRED FROM FEDERAL, STATE OR LOCAL AUTHORITIES.

SOIL EROSION AND SEDIMENT CONTROL NOTES:

- ALL WORK TO BE DONE IN ACCORDANCE WITH STANDARDS SET FORTH IN "NEW YORK STATE STANDARDS AND SPECIFICATIONS FOR EROSION AND SEDIMENT CONTROL," LATEST EDITION, PREPARED BY THE USDA SOIL CONSERVATION SERVICE.
- 2. THE SMALLEST PRACTICAL AREA OF LAND IS TO BE EXPOSED AT ANY ONE TIME DURING THE DEVELOPMENT OF THE PARCEL. ONLY THOSE AREAS NECESSARY IN THE DEVELOPMENT OF THE PARCEL SHALL BE DISTURBED. WHEN FEASIBLE, THE NATURAL VEGETATION IN ALL OTHER AREAS SHALL BE PROTECTED AND RETAINED. SOIL EXPOSURE SHALL BE LIMITED TO LESS THAN ONE ACRE.
- 3. INITIAL CLEARING OR SOIL DISTURBANCE SHALL BE LIMITED TO THAT NECESSARY TO INSTALL EROSION AND SEDIMENT CONTROL MEASURES. SOIL EROSION AND SEDIMENT CONTROL PRACTICES ARE TO BE INSTALLED PRIOR TO ANY MAJOR SOIL DISTURBANCE, OR IN THEIR PROPER SEQUENCE, AND MAINTAINED UNTIL PERMANENT PROTECTION IS ESTABLISHED.
- THE CONTRACTOR IS RESPONSIBLE FOR MAINTAINING ALL PERMANENT EROSION AND SEDIMENT CONTROL MEASURES DURING CONSTRUCTION. THE PROPERTY OWNER WILL ASSUME THIS RESPONSIBILITY AFTER CONSTRUCTION IS COMPLETED AND CERTIFICATES OF OCCUPANCY ARE ISSUED.
- ALL EXCAVATED EARTH AND ACCUMULATED SEDIMENT NOT USED AS FILL SHALL BE HAULED OFF SITE AND DISPOSED OF PROPERLY.
- 6. THE PERMANENT DRIVEWAY OR ENTRANCE LOCATION SHALL BE USED AS A STABILIZED CONSTRUCTION ENTRANCE. TWO-INCH STONE SHALL BE PLACED AT A MINIMUM 6 INCH DEPTH, 30 FEET LONG AND 12 FEET WIDE. THE ENTRANCE SHALL BE TOP DRESSED WITH STONE AS NECESSARY TO PREVENT TRACKING SEDIMENT ONTO PUBLIC ROADS OR RIGHT-OF-WAYS. SEDIMENT TRACKED ONTO PUBLIC ROADS MUST BE REMOVED OR CLEANED ON A DAILY BASIS.
- 7. AT ANY LOCATION WHERE SURFACE RUNOFF FROM DISTURBED OR GRADED AREAS MAY FLOW OFF OF THE CONSTRUCTION AREA, SEDIMENT CONTROL MEASURES MUST BE INSTALLED, (E.G. SILT FENCE) TO PREVENT SEDIMENT FROM BEING TRANSPORTED OFF SITE. NO GRADING, FILLING OR OTHER DISTURBANCE IS ALLOWED WITHIN EXISTING DRAINAGE SWALES.
- 8. ANY PROPOSED SWALES SHALL BE SODDED OR SEEDED AND MULCHED IMMEDIATELY FOLLOWING THEIR COMPLETION.
- DOWNSPOUTS OR SUMP PUMP OUTLETS SHOULD BE PROTECTED BY SPLASHBLOCKS.
 RUNOFF SHALL BE DIRECTED AWAY FROM CUT OR FILL SLOPES UNTIL THE SLOPES HAVE BECOME STABILIZED. NO CONCENTRATED FLOWS SHALL BE DIRECTED OVER CUT OR FILL SLOPES.
- 11. ALL MATERIALS ORIGINATING FROM THE DEVELOPMENT OF THE LOT SHALL BE REMOVED IMMEDIATELY TO AN ACCEPTABLE DISPOSAL FACILITY. NO CONSTRUCTION DEBRIS SHALL BE BURIED ON SITE. ALL LOOSE MATERIALS SHALL BE REGULARLY COLLECTED TO PREVENT THE RELEASE OF FLOATABLES DURING STORM EVENTS.
 12. PLACE SILT FENCE AROUND THE PERIMETER OF ALL STOCKPILES AS SOON AS THEY ARE CREATED. MULCH
- THE STOCKPILES WHEN NOT IN USE. 13. FINAL SITE DRAINAGE SHALL BE COMPLETED IN ORDER TO PREVENT EROSION, PONDING AND CONCENTRATED FLOWS ONTO ADJACENT PARCELS. IN ACCORDANCE WITH NEW YORK STATE CODE, POSITIVE DRAINAGE AWAY FROM THE FOUNDATION MUST BE PROVIDED. THE FOUNDATION MUST EXTEND AT LEAST EIGHT INCHES ABOVE FINISHED GRADE AND THE GRADE AWAY FROM THE FOUDNATION MUST FALL A MINIMUM OF SIX INCHES IN THE FIRST TEN FEET.
- 14. STABILIZATION:
- FOLLOWING INITIAL SOIL DISTURBANCE OR REDISTURBANCE, PERMANENT OR TEMPORARY STABILIZATION SHALL BE COMPLETED WITHIN: A. SEVEN CALENDAR DAYS FROM THE TIME THAT THE SOIL IS INITIALLY DISTURBED, AND BEFORE ANY
- SIGNIFICANT STORM EVENT WHICH MAY HAVE THE POTENTIAL TO CAUSE EROSION, BUT NOT TO EXCEED SEVEN DAYS FROM INITIAL DISTURBANCE.
- B. FOURTEEN CALENDAR DAYS FOR ALL APPROVED STOCKPILES AND OTHER DISTURBED AND GRADED
 AREAS PROVIDED CONSTRUCTION GRADING ACTIVITY IS NOT CONTINUALLY ONGOING IN THESE LOCATIONS.
 C. PERMANENT VEGETATION SHALL BE INSTALLED ON ALL EXPOSED AREAS WITHIN 14 DAYS OF FINAL GRADING.
- MULCH SHALL BE USED AS NECESSARY FOR PROTECTION UNTIL PERMANENT VEGETATION IS ESTABLISHED.
 D. SEEDING AND MULCHING SHALL BE DONE IN ACCORDANCE WITH THE STANDARDS SET FORTH IN "NEW YORK STATE STANDARDS AND SPECIFICATIONS FOR EROSION AND SEDIMENT CONTROL," LATEST EDITION, PRE-
- PARED BY THE USDA SOIL CONSERVATION SERVICE. E. IF THE SEASON PREVENTS THE ESTABLISHMENT OF VEGETATION, THE DISTURBED AREA SHALL BE MULCHED WITH STRAW AT A RATE OF 2 TONS/ACRE (100-120 BALES/ACRE) UNTIL PERMANENT VEGETATION CAN BE ESTABLISHED.
- F. IMMEDIATELY FOLLOWING SITE DISTURBANCE OR ROUGH GRADING, ANY CRITICAL AREAS (E.G. STEEP SLOPES) SHALL BE STABILIZED WITH TEMPORARY VEGETATION, EMULSION AND/OR EROSION CONTROL FABRICS AS NEEDED.
- 15. MAINTENANCE:
- A. ALL EROSION AND SEDIMENT CONTROL MEASURES ARE TO BE PERIODICALLY INSPECTED, MAINTAINED AND REPLACED WHEN THEY BECOME INOPERABLE. INSPECTIONS ARE TO BE DONE IN ACCORDANCE WITH THE STANDARDS SET FORTH IN "NEW YORK STATE STANDARDS AND SPECIFICATIONS FOR EROSION AND OF DIMENT CONTROL THATEST EDITION. DEEDADED DX THE HODA SOLL CONDED (ATION OF D) (105
- SEDIMENT CONTROL," LATEST EDITION, PREPARED BY THE USDA SOIL CONSERVATION SERVICE.
 B. SEDIMENT IS TO BE REMOVED FROM THE SILT FENCE WHEN THE DEPTH OF SEDIMENT IS 1/3 THE HEIGHT OF THE BARRIER. THE SILT FENCE SHOULD BE CHECKED FOR AREAS WHERE RUNOFF MIGHT HAVE ERODED BENEATH THE FENCE, SAGS IN THE FENCE OR FENCE COLLAPSE. REPAIR AND REPLACE THE SILT FENCE AS NEEDED. AFTER THE SITE IS STABILIZED, REMOVE THE SILT FENCE AND DISPOSE OF IT PROPERLY.
- C. INSPECT MULCHED AREAS FOR AREAS WHERE THE MULCH HAS BEEN LOOSENED OR REMOVED, AND REPLACE AS NEEDED. REMOVE ANY ANCHORING WHEN IT IS NO LONGER NEEDED AND DISPOSE OF IT PROPERLY.
 D. INSPECT SEEDED AREAS TO SEE IF GOOD GROWTH IS BEING ESTABLISHED AND RESEED AS NEEDED.
 E. INSPECT THE STABILIZED CONSTRUCTION ENTRANCE REGULARLY AND AFTER HIGH TRAFFIC VOLUMES AND
- E. INSPECT THE STABILIZED CONSTRUCTION ENTRANCE REGULARET AND AFTER HIGH TRAFFIC VOLUMES AN STORM EVENTS. APPLY ADDITIONAL STONE AND CLEAN THE PUBLIC ROADWAY AS NEEDED.
 F. ONCE THE DISTURBED AREAS HAVE BECOME PERMANENTLY STABILIZED, ALL TEMPORARY EROSION AND SEDIMENT CONTROL MEASURES SHALL BE REMOVED AND DISPOSED OF PROPERLY.

CALL BEFORE YOU DIG

DIG SAFELY NEW YORK MUST BE CONTACTED (DIAL 811 OR 1-800-962 7962) AT LEAST TWO FULL WORKING DAYS PRIOR TO ANY EXCAVATION, DRILLING, OR BLASTING TO HAVE ANY EXISTING UNDERGROUND UTILITIES LOCATED AND MARKED. NON-MEMBER UTILITIES MUST BE CONTACTED SEPARATELY.

SHEET 3 OF 3 IS INVALID UNLESS ACCOMPANIED BY SHEETS 1 OF 3 AND 2 OF 3.

1AP BEARING A LICENSED N 7209 (2) OF THE NEW	SOIL EROSION AND SEDIMENT CONTROL PLAN LANDS OF ADOLFO H. AND LISA A. RIVERA 38 ROSALINE LANE, TOWN OF NEWBURGH ORANGE COUNTY, NEW YORK DATE: OCTOBER 17, 2022 SCALE: 1 IN. = 50 FT.
	PREPARED BY: DARREN C. DOCE, PE 5 LINCOLNDALE ROAD, CAMPBELL HALL, NY 10916 TEL. 845 561-1170 EMAIL DDOCE12@HOTMAIL.COM SHEET 3 OF 3